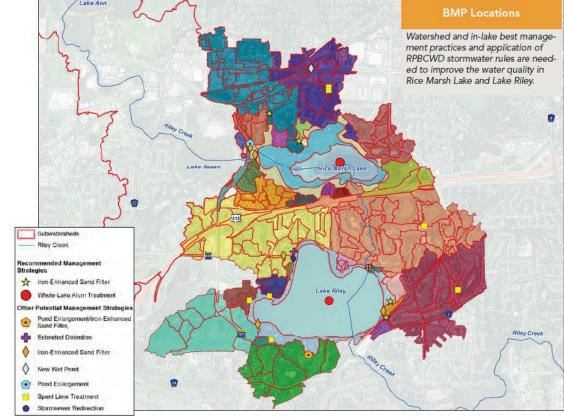
Researching solutions

Once there is a clear understanding of the health of a waterbody, a management decision needs to be made. Sometimes, the path forward is clear. Other times, there may not be an easy solution. Investing in research to discover and test new solutions to clean water problems has helped the District advance its understanding and implement projects to protect clean water and healthy habitat.

Management Strategies for Rice Marsh Lake and Lake Riley



Numerous management strategies were evaluated based on phosphorus removal effectiveness, improvements to lake water quality and habitat, cost, and feasibility. The fol-

- lowing management strategies are recommended: Apply RPBCWD stormwater rules as development or edevelopment occurs within the watershed, reduc-
- ing the stormwater volume and pollutant loading to • Improve water quality of upstream Lake Susan to
- meet MPCA shallow-lake standards. · Improve the water quality in Rice Marsh Lake, which is essential for achieving MPCA deep-lake standards

· Construct stormwater BMPs, such as iron-enhanced

- · Continue targeted herbicide treatments in Lake Riley to control invasive curlyleaf pondweed and Eurasian
 - The figure on page 4 compares the improvements in wa-

sand filtration, to remove soluble phosphorus from

Conduct alum treatments of both Rice Marsh Lake

Continue winter aeration in Rice Marsh Lake to

promote a healthy bluegill population that can limit

significant stormwater inflow locations.

and Lake Riley to control internal loading.

ter quality of Rice Marsh Lake and Lake Riley, respectively, through implementation of the evaluated management

Year

1981

1983

1984

1988

1990 1994

1997

1998

1999

2000

2004

2005

2006

2007

2008

2009

2010

2011

Rice Marsh Lake and Lake Riley Use Attainability Analysis Update | Executive Summary

Use attainability analyses

A Use Attainability Analysis (UAAs) is a study that uses an outcome-based evaluation and planning process to obtain or maintain water quality conditions and achieve beneficial uses in a water body, such as swimming, fishing, or wildlife habitat. UAAs include a water quality analysis to identify sources of pollution. Then, the study identifies possible remedial measures for the lakes and their respective watersheds to protect and restore their health based on historical water quality data, the results of intensive lake water quality monitoring, and computer simulations of land use impacts on water quality. The District initiated the first round of UAAs as part of its 1996 water management plan. The studies were updated roughly 10 years later to incorporate additional monitoring data, improved understanding of the resources, emerging treatment technologies, and changing climate conditions. These studies form much of the foundation for the projects included in the District's 10 Year Watershed Management Plan²⁴.

A figure from the 2016 Rice Marsh Lake & Lake Riley UAA

Carp questions

Originally introduced as game fish, common carp reduce water quality, uproot native vegetation, stir up silt, disturb the spawning areas of native fish, and produce enough excess waste that it contributes to algal blooms¹⁶. In the early 2000s, the District began working with University of Minnesota researchers Peter Sorensen and Prezemek Bajer to study carp populations in District lakes. The goals of the studies were to better understand carp behavior and use that information to improve control strategies.

These researchers were the first to use a method known as "Judas Tagging" (electronic monitoring tags) to monitor the carp's winter habits, and discovered that the fish will often congregate in certain areas of a lake. This makes winter netting and removing of carp a highly efficient management option¹⁷.

Work began in the Riley Creek Chain of lakes (Ann, Lucy, Rice Marsh, Riley, Susan). In 2007, almost half of all fish in Lake Susan were carp¹⁸, and that winter the researchers were able to remove 78% of them - approximately 20,000 pounds¹⁹. The impact water quality was notable. In May of 2009, the water clarity was 15ft, a 6ft increase from the previous year. In fact, the results were too good; the increased clarity allowed more light into the lake, but because native vegetation destroyed by the carp hadn't yet recovered, as the summer progressed there were massive algae blooms. Professor Ray Newman started a project in July of that year to reintroduce native vegetation. By November, the native vegetation had taken hold, and in some places coverage increased from 5% to 60%²⁰.



University of Minnesota Professor Peter Sorenson records data as members of his research team count and box carp on Tuesday afternoon on Lake Riley. Prior to the catch, Sorenson guessed there would be so many carp that teams would be working into the night and even on Wednesday morning to sort through them

Above & Lower Left: 2009 Articles on Carp Research (EPN)





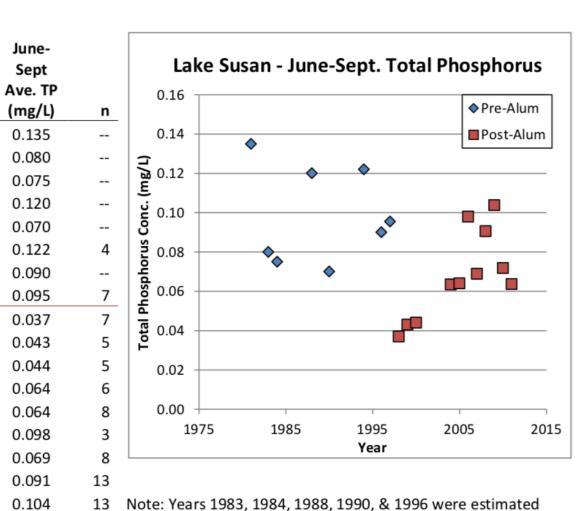
By 2010, 80% of the carp in lakes Ann, Lucy, Rice Marsh, Riley and Susan was removed²¹. Similar research was also conducted in the Purgatory Creek lakes. Though the study has ended, the District continues to manage carp populations by tag monitoring, summer electro-fishing and winter seining activities. The District also stocks bluegill, which eat carp eggs, into some lakes for carp control, and operates an aeration unit on Rice Marsh Lake to keep the bluegill population thriving during the winter. The reduced number of carp has also made it possible to implement other water quality improvement projects, such as alum treatments and native plant reintroduction.

An alum attempt

On Lake Susan, the District initiated its first alum treatment for phosphorus control in 1998.

Alum is short for Aluminum Sulphate (Al2[SO4]3 n H2O), a non-toxic compound "commonly used in water treatment plants to help clarify drinking water"14. When it comes in contact with the water, it becomes Aluminum Hydroxide (Al2[OH]3), which is able to bind to phosphorus. Alum sinks to the bottom of the lake and traps phosphorus in the sediment, preventing it from being released into the water or used to feed algae blooms.

Although phosphorus levels decreased in Lake Susan for 3 years, the treatment did not create a lasting difference as expected¹². It was later determined that these results were due to under-application. Even though the results were not what the District had hoped for, they were helpful. The treatment on Lake Susan helped the District to better estimate how much Alum is required for a lake. The results have also been used in studies comparing alum treatments in different lakes around the world¹³ so that the scientific community can better understand and apply this strategy of phosphorus management.



0.072 12 from figure in "Lake Susan Evaluation for 2000" 0.064

Phosphorus levels in Lake Susan before and after alum treatment. There was a large

decrease for the first three years after the treatment, but levels have increased since.





Far left: a service learning *student volunteer helps* District staff monitor carp populations. The electro-fishing boat they are on sends shocks into water, stunning the fish. When they float to the top, staff net and measure them.

Near left: another service learner helps track tagged carp under the winter ice in the **Purgatory Creek** Recreation Area in Eden

Round Lake Facts opening LAKE DETECTIVE **Round Lake is** ready in 2007



Working together for **Round Lake**

Improving Round Lake's water quality was of increasing concern after the District's 1999 Use Attainability Analysis (UAA) report that showed phosphorus levels were up 50% and water clarity was down 50% since 1972³. The problems came from the increased urban stormwater runoff, and excessive geese waste that fostered unhealthy bacteria and algal blooms.

During a beach closure from 2000 to 2001, Eden Prairie installed a "beach curtain" to prevent algae from reaching the swimming area, and a 4-ft tall fence on shore to keep geese out of the park area. At the request of the City, the District oversaw Greener Pastures Development Cooperation's treatment of Round Lake and nine stormwater ponds with an experimental microorganism-based treatment for algae⁴, but it wasn't as effective as hoped. Following this, the lake was closed from 2004 to 2007⁵.

In 2002, Eden Prairie petitioned the District to start a stormwater pond project that would reduce the amount of phosphorus flowing into the lake by about 18-25%. The project involved improving three existing stormwater ponds and creating one new one, and was completed in 20107. Eden Prairie followed up this project with an Alum treatment in 20128 to blanket the bottom of the lake and prevent phosphorus in the bottom sediment from being released back into the water. These many efforts work together, and water quality in Round Lake has begun to improve.



above: excerpts from an article on re-opening of Round Lake in 2007 (EPN)

Evolving management in Hyland Lake

In 1975, the District completed a four year water quality study for Hyland lake, focused on finding solutions to persistent poor water quality conditions. In 1977, the District partnered with the Hennepin County Park Reserve District to initiate the Hyland Lake Restoration Project. The project consisted of four main components, with the goal of restoring the eutrophic lake to allow for recreational use and game fishing¹.

The first component was an outlet from Hyland Lake to Colorado Pond to the Southwest, in order to control the water level in the pond. The second component was an aeration and recirculation system to help fish survive winter low-oxygen conditions.

The third part of the plan involved draining the lake to remove the poor quality water and allow phosphorus in the sediment to oxidize, before refilling the lake from a well. Groundwater is known to be low in nutrients, allowing for clear water, and so to maintain the water quality, the initial plan accounted for pumping over 100,000,000 gallons (about 2/3 of the lake volume) from the well into the lake each year² (this process has been discontinued). To help deal with excess water from this filling process, a groundwater recharge basin (overflow pond) was created at the western edge¹.

Though draining and refilling lakes to reduce phosphorus is still done today, it is usually only used in extreme circumstances. The annual refilling of a lake from groundwater aquifers is not considered a sustainable solution, and shows an evolution in thinking about lake management.

Finally, the district created a stormwater pond on the northern edge of Hyland Lake¹. In 1977, when the project was being completed, stormwater ponds were a new strategy and considered experimental - it wasn't until 1981 that a federal study confirmed their effectiveness. Today, they are considered a key tool for watershed management.

Rx for a dying lake: Install aeration, circulation system By Dan Wasco Jr. Staff Writer How do you save a dying lake? You might start by drying it out for nine mentals or so. The Hennepia County Park Reserve District about to try the \$333,000 idea on Hyland Lake in Bloomington. In a week or two, the lake's 185 million galions will be pumped out through the community's storm sover system to enarty setting through the community's storm sover system to enarty setting date' until next summer, district date' until next summer, district date' until next summer, district engineer Tim Marr said Wednesday. While that is happening, the park district will install a pump and arration system that will help keep water moving once the lake arration system that will help keep water moving once the lake in filled again. That circulation is intended to hop flight the formaform the lake bostorm, leading to the death of plant life that normaly release expen into the water. As the oxygen divinder, that die, and the lake begins stiding roward a marraby death. Marr said Hyland has been heading in that direction for year. Tell by unitarients from agricultural land and, more recently, residential Lake continued on page 168.

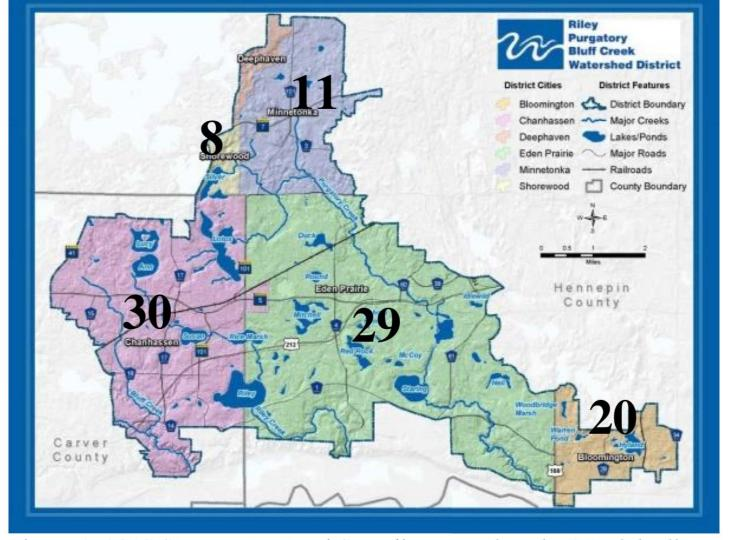
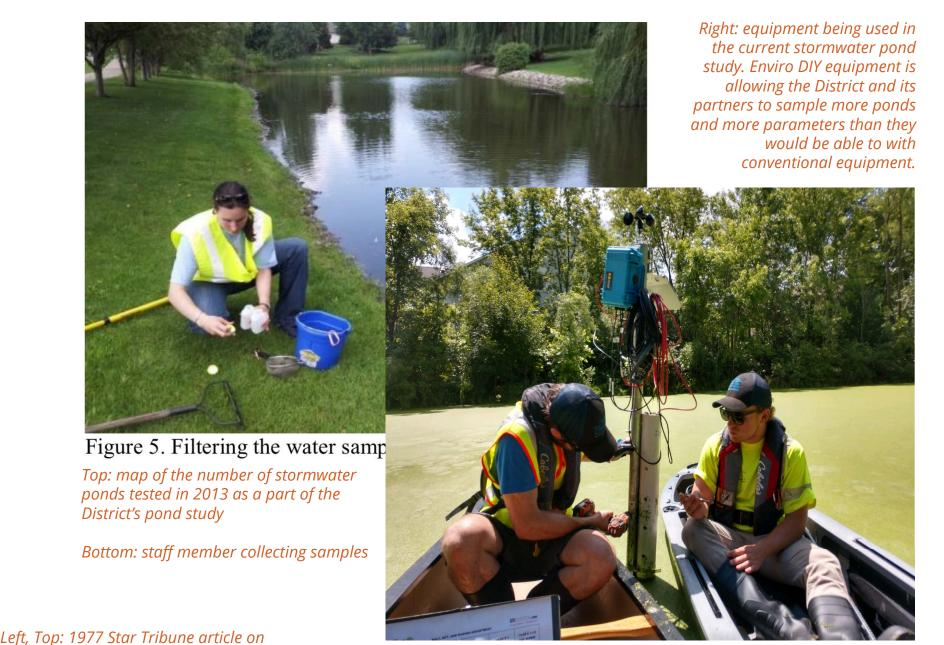



Figure 1. 2013 Stormwater Pond Sampling Locations by Municipality

Understanding stormwater ponds

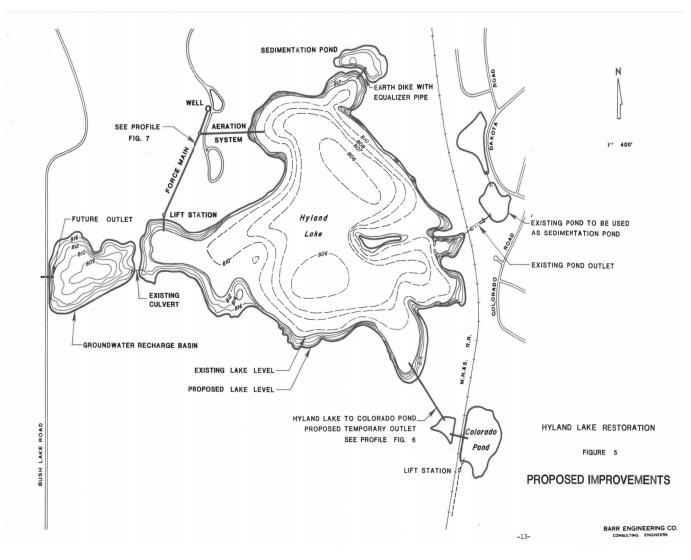
Stormwater ponds are an important tool for watershed health, and have been the primary strategy to control stormwater runoff since the Nationwide Urban Runoff Program's report in 1983⁹. They help control flow rate, preventing large fluctuations in water levels, and settle pollutants out of stormwater before it reaches the lakes and streams. But not all stormwater ponds are created equal; some are very efficient, others may actually make problems worse¹⁰.

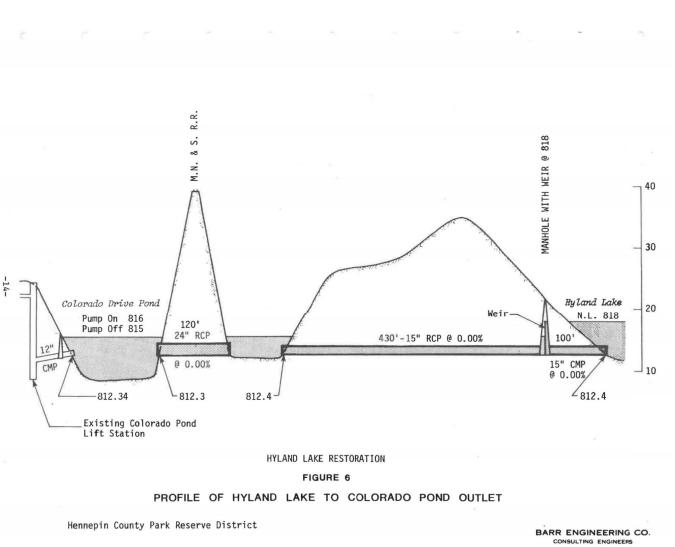
Despite their importance, there is little understanding of what makes an individual stormwater pond successful or not. In 2010, the District began a long-term monitoring study of local stormwater ponds¹¹, and is currently a partner in four different studies of stormwater ponds. The collected data has been requested worldwide for various research¹⁰.





Left: District staff install Enviro DIY stormwater monitoring equipment





Recycling stormwater & lime

Hyland Lake Restoration (HCHM)

Left, Center & Bottom: Engineering Blueprints for Hyland Lake Project

In 2013, the District partnered with the City of Chanhassen on a water quality and conservation project at Lake Susan. The project included two components: phosphorus removal and stormwater reuse. For the phosphorus removal component, a new method was chosen: spent lime.

When phosphorus in the water comes into contact with the lime (which is left over from drinking water treatment) it binds to it and is filtered out²². Spent Lime is a promising but relatively new strategy, and this is the first time the District has used it. The facility was completed in 2018. The District has been conducting tests on the lime and facility as a whole in order to best understand and fine-tune this new technology.

The partnership also included a water reuse system at Lake Susan Park Pond. The city pumps water from the pond to irrigate their baseball fields²². When the pump is not being used for irrigation, it instead diverts to a newly built iron-sand filtration system to remove excess phosphorus. Water is filtered through sand mixed with iron filings. The sand filters out phosphorus particulates, and when the iron rusts it removes dissolved phosphorus²³.







Left: the spent lime system, soon after installation

Above, top: spent lime

Above, bottom: District staff member tests filtration efficiency of different combinations of spent lime and sand

Aquatic invasive species

One of the District's most persistent concerns is the management of invasive species. Two of these species are eurasian watermilfoil and curlyleaf pondweed, both of which are aquatic plants that have a tendency to out-compete native counterparts and decrease lake health and recreation opportunities.

From 2015 to 2017, the District partnered with Dr. Ray Newman of the University of Minnesota to study a variety of treatment methods on Lakes Susan, Staring and Riley to find which are the most effective at managing invasive plants while allowing native vegetation to take root and thrive for long term control¹⁵.



Left: curlyleaf pondweed growing in a District lake

Top right: Eurasian watermilfoil

Bottom right: Eurasian watermilfoil
relative abundance in Lake Riley, 2017.

Far right: response of curlyleaf boundweed to treatment

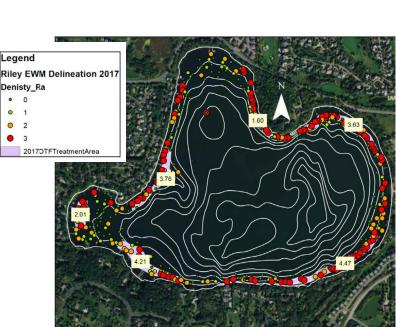


Figure 19. Eurasian watermilfoil June 2017 relative abundance and delineated treatment block (purple) with acreage in yellow boxes. The three plots on the east were treated with Renovate OTF and the three in the west with Sculpin G.

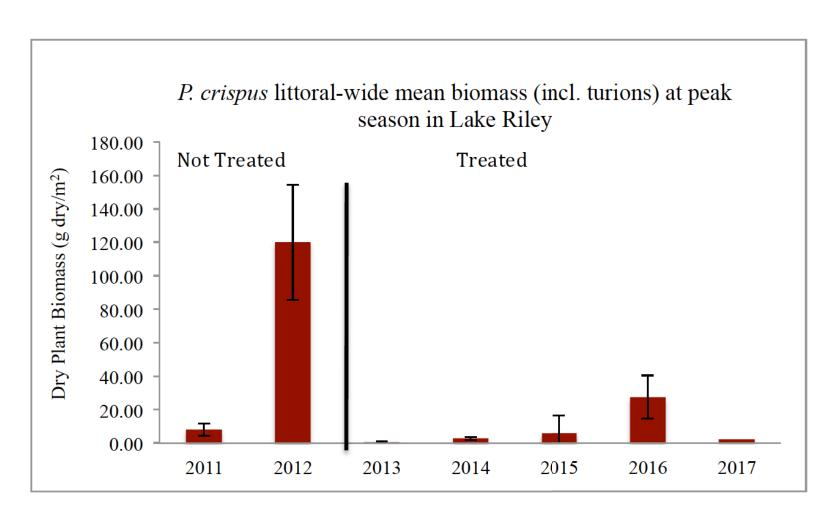


Figure 21. Peak biomass (g dry/m²) of curlyleaf pondweed in Lake Riley. The vertical line represents the beginning of herbicide treatments and divides pre- and post- treatment years. Post-treatment declines are significant ($p \le 0.05$).