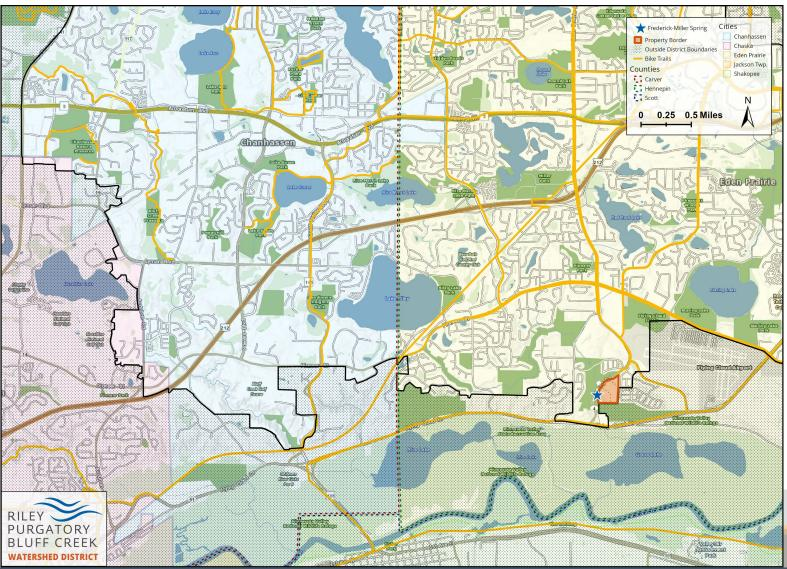


Spring Lake Rd Conservation Project

November 16, 2023

Site Location – A Regional Benefit



- Potential location of RPBCWD offices
- Provide a variety of educational, scientific, and recreational opportunities

- Immediately accessible from Hennepin, Carver, and Three Rivers trail networks
 - Water Resources Protection

Identified in RPBCWD 10-Year Plan Goals

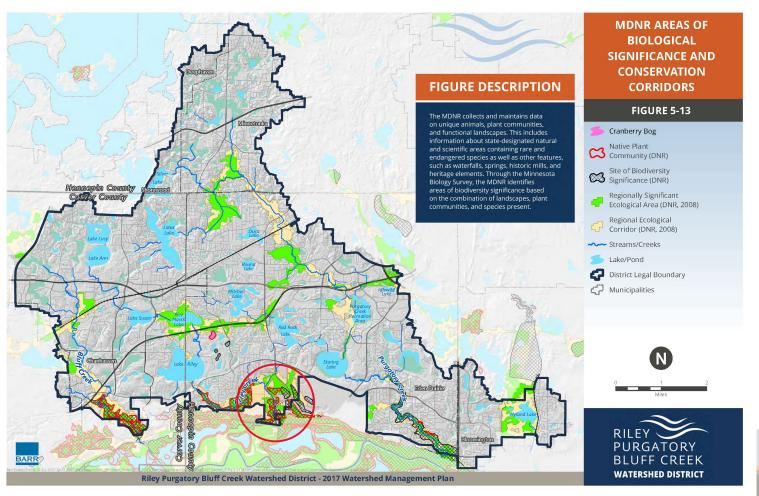
Confirmed by BWSR to by a Minor Plan Amendment. No objections issued.

Chapter 3 – Goals and Strategies

- 8. Protect, manage, and restore water quality of District lakes and creeks to maintain designated uses. (Wqual 1)
 - WQual S14. The District will continue to identify opportunities and actions to protect, restore, and enhance District resources.
- 9. Preserve and enhance the quantity, as well as the functions and values of District wetlands. (WQual 2)
 - WQual S11. The District recognizes the multiple benefits of vegetated buffers and promotes the use of vegetated buffers around all waterbodies.
- 10. Preserve and enhance habitat important to fish, waterfowl, and other wildlife.(WQual 3)
 - WQual S6. The District will seek opportunities to establish and preserve natural corridors for wildlife habitat and migration.
 - WQual S8. The District will consider opportunities to incorporate habitat protection, restoration, or improvement elements in District water quality, flood control, and other projects.
- 12. Protect and enhance the ecological function of District floodplains to minimize adverse impacts. (WQuan 1)
 - WQuan S8. The District will develop and implement actions to reduce flood risk within the District.
- 13. Limit the impact of stormwater runoff on receiving waterbodies. (WQuan 2)
 - WQuan S6. The District will seek to alter stormwater hydrographs through practices that reduce peak discharge rates and overall flow volume.

Identified in RPBCWD 10-Year Plan

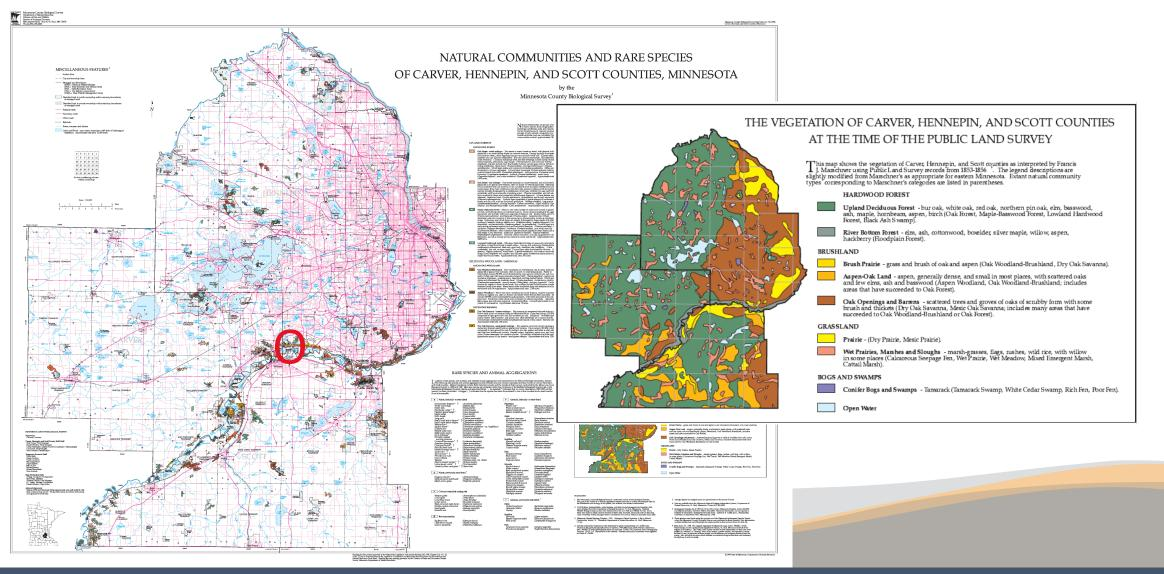
Areas of concern



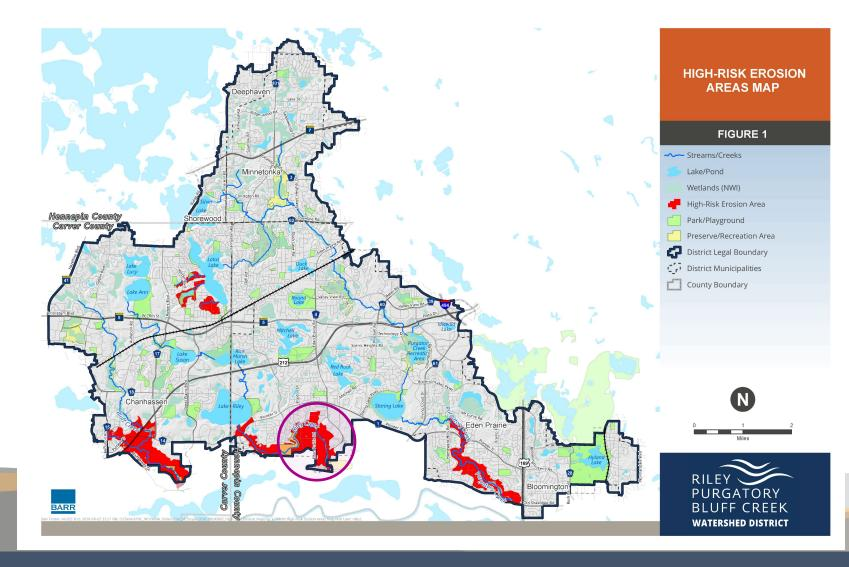
• A population of kitten tail (TS)

- Patella Evening Primrose (SC)
- Rusty Patch Bumble Bee (EN)
- Last remnants of dry prairie (sub-type sand gravel) (1%)
- Identified in DNR Regional Ecological Corridor Map
- Identified as Regionally Significant Ecological Area by the MN DNR CBS
- Numerous Seeps and Springs in the area including the Frederick Miller Spring
- Adjacent and tributary to Riley
 Creek and the MN River. Both of
 which are impaired waters.
- Protection of existing floodplain wetland.

MN County Biological Survey: 1856 vs 1998



High Risk Erosion Areas



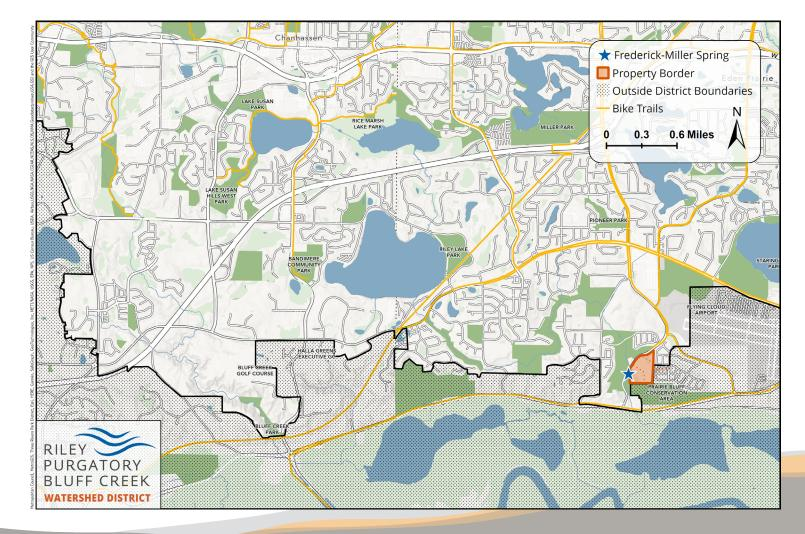
Criteria Evaluated

- ✓ Percent slope
- ✓ Soil texture
- ✓ Contributing watershed
- ✓ Groundwater interaction

A Regional Asset


Looking Ahead

- Potential location of RPBCWD offices
- Provide a variety of educational, scientific, and recreational opportunities
- Immediately accessible from Hennepin, Carver, and Three Rivers trail networks
- Water Resources Protection





Looking northwest toward existing house.



Panoramic views





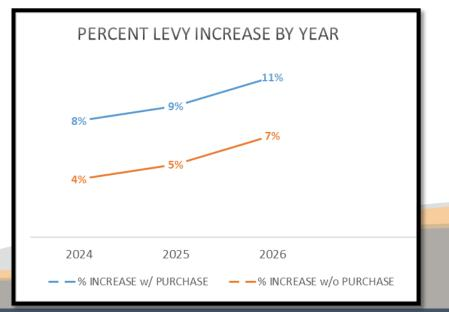
Tax Burden by Adjusted Estimated Market Value \$5,775,000

Tax Burden by Adjusted Estimated Market Value CC

CARVER COUNTY LEVY			HENNEPIN COUNTY LEVY		
				2024 TAX 2024 TAX	
EMV	2023	2024	EMV	RATE BURDEN	
\$ 150,000.00	\$ 28.03	\$ 29.15	\$ 150,000.00	1.75% \$ 26.27	
\$ 200,000.00	\$ 37.40	\$ 38.90	\$ 200,000.00	1.75% \$ 34.92	
\$ 250,000.00	\$ 46.75	\$ 48.62	\$ 250,000.00	1.75% \$ 41.08	
\$ 300,000.00	\$ 56.10	\$ 58.34	\$ 300,000.00	1.75% \$ 52.38	
\$ 350,000.00	\$ 65.45	\$ 68.07	\$ 350,000.00	1.75% \$ 60.11	
\$ 400,000.00	\$ 74.80	\$ 77.79	\$ 400,000.00	1.75% \$ 69.63	
\$ 450,000.00	\$ 84.15	\$ 87.52	\$ 450,000.00	1.75% \$ 78.57	
\$ 500,000.00	\$ 93.50	\$ 97.24	\$ 500,000.00	1.75% \$ 87.32	
\$ 550,000.00	\$102.85	\$ 106.96	\$ 550,000.00	1.75% \$ 98.21	
\$ 600,000.00	\$112.20	\$ 116.69	\$ 600,000.00	1.75% \$ 109.13	
\$ 650,000.00	\$121.55	\$ 126.41	\$ 650,000.00	1.75% \$ 120.04	
\$ 700,000.00	\$130.90	\$ 136.14	\$ 700,000.00	1.75% \$ 130.97	
\$ 750,000.00	\$140.25	\$ 145.86	\$ 750,000.00	1.75% \$ 141.86	

Tax Burden by County

County	Payable Net Tax Capacity	Net Tax Capacity Percent Distribution	Apportioned Payable 2022
Hennepin County	\$155,589,409	75.5649%	\$ 3,058,324
Carver County	\$50,312,299	24.4351%	\$ 988,957
Watershed Total		100%	\$ 4,047,281



Partnerships Sought

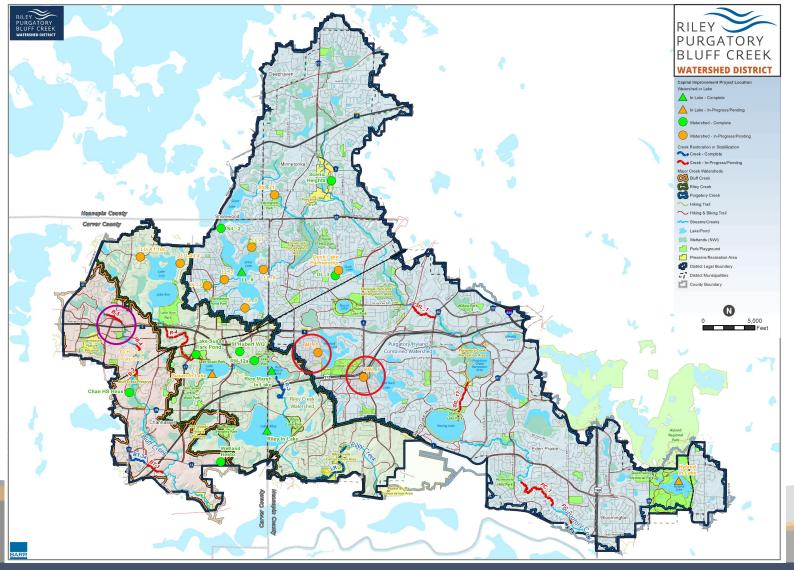
Received \$500,000 grant from LSOHC/MLT

Received verbal commitment from Hennepin County to be major partner in restoration

- State of MN bonding
- MN Dept of Natural Resources
- Hennepin County
- City of Eden Prairie
- The Conservation Fund
- US Fish and Wildlife Service
- Reinvest in Minnesota Funds

- Conservation Partners Legacy Funds (CLP)
- Metro Big Rivers Partnership
- MN Valley Trust
- Three Rivers Parks
- Minnesota Land Trust
- Lessard Sams Outdoor Heritage Council
- Mdewankanton Sioux Community

Capital Improvement Plan Implications



✓ 35 Priority Projects Identified

- ✓ 15 Projects Completed
- ✓ 7 within Carver County
- ✓ 3 Projects Delayed Indefinitely due to lack of partner
- ✓ 6 Projects in feasibility or design phase
- ✓ All within Carver County
- ✓ RRL7 (=28) and ML3 (=24) moved to 2027
- ✓ Planned levy for GW and Wetland delayed 1 year
- ✓ B5 delayed 1 year
- 2nd Alum dose on Lotus delayed 1 year



WATERSHED DISTRICT

Thank You

Questions?