Riley-Purgatory-Bluff Creek Watershed District

Board of Managers Regular Meeting
Wednesday, December 5, 2018
5:30 Board Workshop
7:00pm Regular Board Meeting
DISTRICT OFFICE
18681 Lake Drive East
Chanhassen

Agenda

- 1. Call to Order
- 2. 5:30pm Duck Lake Road Workshop
- 3. 7:00 pm Approval of the Agenda (Additions/Corrections/Deletion) Action
- 4. Budget Informational Meeting
- 5. Matters of general public interest

Information

Welcome to the Board Meeting. Anyone may address the Board on any matter of interest in the watershed. Speakers will be acknowledged by the President; please come to the podium, state your name and address for the record. Please limit your comments to no more than three minutes. Additional comments may be submitted in writing. Generally, the Board of Managers will not take official action on items discussed at this time, but may refer the matter to staff for a future report or direct that the matter be scheduled on a future agenda.

6. Reading and approval of minutes

Action

Board of Manager Meeting, October 3, 2018

7. Consent Agenda

(The consent agenda is considered as one item of business. It consists of routine administrative items or items not requiring discussion. Any manager may remove an item from the consent agenda for action.)

- a. Accept November Staff Report
- b. Accept November Engineer's Report (with attached Inspection Report)
- c. Pay App #4 Scenic Heights Restoration
- d. Pay App #3 Lake Susan Park Pond
- e. Pay App #2 Chanhassen High School
- f. Permit #2018-067 Hennepin County Library Eden Prairie Branch Refurbishment
 - Approve with staff recommendations

g. Permit #2015-036 Saville West - Approve after the fact permit modification with staff recommendations

8. Citizen Advisory Committee

Information

9 Action Items

Action

- a. Accept October Treasurer's Report
- b. Approve Paying of the Bills
- c. Approve Auditor Engagement Letter
- d. LSWMP City of Minnetonka
- e. Hiring of HR Consultant
- f. Personnel Committee: Salary Adjustments
- g. Comprehensive Legal Review

10. Discussion Items

Information

- a. Bylaws modification and additions
- b. Upcoming January Board Meeting:
 - i. Cooperative Agreement with the City of Eden Prairie for Lower Riley Creek delayed to January
 - ii. Stormwater model update, flood risk mapping, mitigation and adaptation task order

11. Upcoming Events

Information

- Citizen Advisory Committee monthly meeting, December 17, 6:00 pm, 18681 Lake Drive East, Chanhassen.
- District is closed on December 24, 2018
- Board Workshop and Regular Board Meeting, January 2, 2018, 7:00pm, 18681 Lake Drive East, Chanhassen
- Meet and Greet the Board, February 6, 2018, 6:00pm, 18681 Lake Drive East, Chanhassen
- Regular Board Meeting, February 6, 2018, 7:00pm, 18681 Lake Drive East, Chanhassen

Draft 2017 Budget 11/29/18

		2018 LEVY		2018 Budget	End of Year 2018 forecast	Carry	y Over estimates	Plan	2019 Levy	2019 Porposed Bu
get Description	LEVY									
	REVENUES Plan Implementation Levy \$	3,420,000.00	\$	3,420,000.00	İ			\$ 3,605,500.00	\$ 3,602,500.00	\$ 3,602,50
l.	Permit	20000	\$	20,000.00				3,003,300.00	\$ 25,000.00	\$ 25,00
I.	Grant Income		1	\$373,175.27					\$400,000.00	\$400,00
I.	Data Collection Income									
I.	Other Income									
	Investment Income									
I.	Past Levies		\$	1,736,968.00					\$ 2,889,992.00	\$ 2,889,99
I.	2018 Partner Funds	3.440.000.00	\$	445,000.00					\$ 6,917,492.00	6 6047.4
I.	TOTAL REVENUE \$	3,440,000.00	Ş	5,995,143.27					\$ 6,917,492.00	\$ 6,917,49
I.	EXPENDITURES									
	Administration									
1	Accounting and Audit \$	40,000.00	Ś	40,000.00	ś -	1		\$ 42,000.00	\$ 42,000.00	\$ 42.00
2	Advisory Committees \$	4,000.00	\$	4,000.00	\$ -			\$ 5,000.00	\$ 5,000.00	\$ 5,00
3	Insurance and bonds \$	12,000.00	\$	12,000.00	\$ -			\$ 13,000.00	\$ 20,000.00	\$ 20,00
4	Engineering Services \$	103,000.00	\$	103,000.00	\$ -			\$ 106,000.00	\$ 106,000.00	\$ 106,00
5	Legal Services \$	75,000.00	\$	75,000.00	\$ -			\$ 78,000.00	\$ 78,000.00	\$ 78,00
6	Manager Compensation \$	19,000.00	\$	19,000.00	\$ -			\$ 20,000.00	\$ 20,000.00	\$ 20,00
7	Dues and Publications \$	8,000.00	\$	8,000.00	\$ -			\$ 9,000.00	\$ 12,000.00	\$ 12,00
8	Office Cost \$	100,000.00	\$	100,000.00	\$ -			\$ 103,000.00	\$ 144,000.00	\$ 144,00
9	Permit Review and Inspection \$	90,000.00	\$	90,000.00	\$ -			\$ 93,000.00	\$ 135,000.00	\$ 135,00
10	Recording Services \$	15,000.00		15,000.00	\$ -			\$ 16,000.00	\$ 10,000.00	\$ 10,00
11	Staff Cost \$	434,000.00		434,000.00	\$ -			\$ 448,000.00	\$ 550,000.00	\$ 550,00
	Subtotal \$	900,000.00	\$	900,000.00	\$ -	_		\$ 933,000.00	\$ 1,122,000.00	\$ 1,122,00
	Programs and Projects									1
l.	District Wide				1					1
12	10-year Management Plan \$	5,000.00	\$	9,661.91	\$ (21,000.0	0)		\$ 5,000.00	\$ 5,000.00	\$ 5,00
13	AIS Inspection and early response \$	75,000.00	Ś	75,000.00	\$ 13,000.0	0		\$ 75,000.00	\$ 75,000.00	\$ 75,00
14	Chloride Initative	,	1	,					\$ 19,000.00	\$ 119,00
15	Cost-share* \$	200,000.00	4	200,000.00	\$ 100,000.0	n s	100,000.00	\$ 200,000.00	\$ 100,000.00	\$ 200,00
16	Creek Restoration Action Strategies Phase 2* \$	20,000.00	Ś	20,000.00	200,000.0	. ,	100,000.00	\$ 20,000.00	\$ 20,000.00	\$ 20,00
17	Data Collection and Monitoring \$	180,000.00	Š	180,000.00				\$ 186,000.00	\$ 186,000.00	\$ 186,00
18	District Wide Floodplain Evaluation - Atlas 14/SMM model* \$	30,000.00	š	30,000.00	Carry over	Ś	20.000.00	200,000.00	200,000.00	\$ 20.00
19	Education and Outreach \$	115,000.00	Ś	115,000.00	,	*		\$ 119,000.00	\$ 119,000.00	\$ 119,00
20	Plant Restoration - U of M \$	40,000,00	Ś	40,000.00	ś -			\$ 40,000.00	\$ 42,000.00	\$ 42.00
21	Repair and Maintenance Fund *	,,,,,,	Ś	177,005.00	Carry Over	Ś	177,005.00	,	, , , , , , , , , , , , , , , , , , , ,	\$ 177,00
22	Survey and Analysis Fund *		\$	13,464.00	\$ -					
23	Wetland Management* \$	150,000.00	\$	150,000.00	Carry Over	\$	110,000.00	\$ 100,000.00	\$ 25,000.00	\$ 135,00
24	Groundwater Conservation* \$	130,000.00	\$	130,000.00	Carry Over	\$	130,000.00	\$ 100,000.00		\$ 130,00
25	Lake Vegetation Implementation \$	75,000.00	\$	75,000.00	\$ 25,000.0	0		\$ 75,000.00	\$ 75,000.00	\$ 75,00
26	Opportunity Project* \$	100,000.00	\$	100,000.00	Carry Over	\$	100,000.00	\$ 100,000.00	\$ 100,000.00	\$ 200,00
27	Stormwater Pond		\$	22,092.00	\$ -				\$ 22,000.00	\$ 22,00
28	TMDL - MPCA \$	10,000.00		10,000.00	Carry over	\$	10,000.00			\$ 10,00
	Subtotal \$	1,130,000.00	\$	1,347,222.91		\$	647,005.00	\$ 1,030,000.00	\$ 788,000.00	\$ 1,535,00
	Bluff Creek		1 .		ii	1 .	i i			
29			\$	236,741.00	Carry over	\$	180,000.00		\$ 50,000.00	\$ 230,00
30 31	Wetland Restoration and Flood Mitigation*	75 000 00		202 472 22				\$ 350,000.00	\$ 450,000.00	\$ 750,00
31	Chanhassen High School * \$ Subtotal \$	75,000.00 75,000.00		282,478.00 519,219.00	Carry over	S	20,000.00	\$ 350,000.00	\$ 500,000.00	\$ 20,00
		75,000.00	Þ	519,219.00		Ş	200,000.00	\$ 350,000.00	\$ 500,000.00	\$ 1,000,00
32	Riley Creek Lake Riley - Alum Treatment 1st dose *		ć	22.424.13	Carry over	Ś	20.000.00			\$ 20.00
33	Lake Susan Improvement Phase 1 *		ė	7,105.72	carry over	\$	20,000.00			20,00
34	Lake Susan Water Quality Improvement Phase 2 *~ \$	80,000.00	Š	353,365.58	Carry over	1 2	50,000.00			\$ 50,00
35	Rice Marsh Lake in-lake phosphorus load \$	150.000.00		150,000.00	Carry over	Ś	50,000.00			\$ 50.00
36	Rice Marsh Lake Water Quality Improvement Phase 1*	130,000.00	,	130,000.00		Ļ	55,000.00	\$ 150,000.00	\$ 150,000.00	\$ 150,00
30			1		Carry over+ 100K from			- 130,000.00	- 130,000.00	150,00
37	Riley Creek Restoration (Reach E and D3) *~ \$	400,000.00	Ś	1,427,987.00	Purgatory Creek at 101		1,477,987.00	\$ 300,000.00	\$ 250,000.00	\$ 1,727,98
38	Upper Riley Creek Stabilization and Restoration*	400,000.00	,	1,427,307.00	. arbatory creek at 101	٠	1,477,307.00	\$ 425,000.00	\$ 425,000.00	
30	Subtotal \$	630,000.00	\$	1,960,882.43		\$	1,597,987.00	\$ 875,000.00	\$ 825,000.00	\$ 2,422,98
	Purgatory Creek		1.7	2,000,002.10			2,001,001100		+	,,
39	Fire Station 2 (Eden Prairie)*		Ś	100,262.00	\$ -		1			\$
40	Purgatory Creek Rec Area- Berm/retention area - feasibility/design*		\$	50,000.00	Carry over	\$	50,000.00			\$ 50,00
41	Lotus Lake in-lake phosphorus load control* \$	345,000.00	\$	345,000.00	Carry over	\$	95,000.00			\$ 95,00
42	Lotus Lake - Feasability Phase 1		\$	18,802.00	\$ 18,802.0	0				\$
l.			1		126259 - 100K to Lowe					1
43	Purgatory Creek at 101*		\$	246,258.40	Riley Creek					\$
	Silver Lake Restoration - Feasibility Phase 1*		\$	11,003.00	\$ -			\$ 167,500.00	\$ 167,500.00	\$ 167,50
44	Scenic Heights*		\$	208,957.00	Carry over	\$	80,000.00			\$ 80,00
		20,000.00	\$	20,000.00	Carry over	\$	20,000.00	\$ 150,000.00	\$ 100,000.00	\$ 120,00
44 45 46	Hyland Lake in-lake phosphorus load control \$	20,000.00		220,000.00	Carry over	\$	200,000.00			\$ 200,00
44 45	Hyland Lake in-lake phosphorus load control \$ Duck Lake watershed load* \$	220,000.00	P	220,000.00					4 267 500 00	\$ 712,50
44 45 46				1,220,282.40		Ş	445,000.00	\$ 317,500.00	\$ 267,500.00	712,30
44 45 46	Duck Lake watershed load* \$	220,000.00				\$	445,000.00	\$ 317,500.00	\$ 267,500.00	3 712,3
44 45 46 47	Duck Lake watershed load* \$ Subtotal \$	220,000.00 585,000.00	\$	1,220,282.40		Ş	445,000.00			
44 45 46 47	Duck Lake watershed load* \$ Subtotal \$ Reserve \$	220,000.00 585,000.00 100,000.00	\$	1,220,282.40 99,628.00		\$		\$ 100,000.00	\$ 100,000.00	\$ 100,00
44 45 46 47	Duck Lake watershed load* \$ Subtotal \$ Reserve \$ TOTAL EXPENDITURE \$	220,000.00 585,000.00 100,000.00 3,420,000.00	\$ \$	99,628.00 6,047,234.74		\$	2,889,992.00	\$ 100,000.00	\$ 100,000.00	\$ 100,00
44 45 46 47	Duck Lake watershed load* \$ Subtotal \$ Reserve \$	220,000.00 585,000.00 100,000.00 3,420,000.00	\$ \$	1,220,282.40 99,628.00		\$		\$ 100,000.00	\$ 100,000.00	\$ 100,00

 Payable 2018 Net Tax
 Net Tax Capacity Percent Distribution
 Apportionable Payable 2019
 * Denotes multi-year projects and programs - please see budget description sheet for further details County Carver Hennepin Watershed Total 838,910.57 2,763,589.43 3,602,500.00 OARD WORKSHOP: August 27, 2018 UBLIC HEARING: September 17, 2018 ECEMBER BOARD MEETING: Decembe Transfer 100K from Purgatory Creek at 101 to

Budget Description Number	Item & Description	Buo	dget Amount	Change from '18 Plan increase (decrease)	
	1 Accounting and Audit	\$	42,000.00	\$	-
	Preparation of the District's annual audit, provide monthly accounting services.				
	2 Advisory Committees	\$	5,000.00	\$	-
	Budget to cover Miscellaneous expenses related to the duties and activities of District advisory Committees.				
	Insurance and bonds District general liability, workers compensation, property/casualty, public official liability insurance. The increase reflect in the amount of expenditure increase, increase in staff numbers.	\$	20,000.00	\$	7,000.00
	4 Engineering Services	\$	106,000.00	\$	-
	Oversight of all District Engineerins activities. Engineering attendance at meetings of the District - covers board and related project meetings, mini case studies, assisting in District water management planning activities, and other matters requiring District Engineer.				
	5 Legal Services	\$	78,000.00	\$	-
	Legal advice at meetings, research on various issues for Board consideration, preparation and publication of legal notices, preparation of Board resolutions, and other matters requiring legal counsel.				
	6 Manager Compensation	\$	20,000.00	\$	-
	Manager per diems for regular and special meeting attendance. Manager expenses incurred in the performance of official manager duties, such as attendance at conferences and meetings and related expenses.				
	7 Dues and Publications	\$	12,000.00	\$	3,000.00
	Dues for appropriate organization memberships (MAWD, League of Minnesota Cities, etc.) and for purchase of necessary publications and reference materials. Due membership for MAWD have shaply increased (\$4,000 to \$7,500). We will see a dues increase with the League as well.				
	0.011		444.000.00	•	44 000 00
	Rent, Office supplies, utilities, purchase additional office equipment, janitorial expenses, compter software, telecommunications and postage.	\$	144,000.00	\$	41,000.00
	Utilities 850, Telecommunication 800, Rent 7600, Cleaning Costs 350, Miscellaneous Costs \$1400			\$	9,600.00
	Current Budget runs around 11,000 per month for expenses.				
!	9 Permit Review and Inspection	\$	135,000.00	\$	42,000.00
	Provides for engineering assistance in review of permit applications, clarifying problems with the developer, meet developer on-site, coordinate permit issues with communities, counties, and other regulatory bodies. Inspects projects.				

Enhance data base cost (estimated 35,000). Please see separate spreadsheet for further details. $\begin{tabular}{ll} \hline \end{tabular}$

10	Recording Services Recording Services for the District. 2019 will include publication of official notices.	\$ 10,000.00	\$ -
11	Staff Cost Includes salary, taxes, insurance, benefits and employee expenses (mileage, parking,professional development and supplies) for existing full time staff as well as interns). We hired one additional staff member and 4 interns over the summer. This budget includes an allowance for salary increases and benefit costs. Salary (380,000) with Benefits 532,000 with 1.4 multiplier. \$18,000 left for traveling expenses, continuing education, professional development.	\$ 550,000.00	\$ 102,000.00
12	10-year Management Plan Update the 10-year plan as needed.	\$ 5,000.00	\$ -
13	AIS Inspection and early response Support AIS inspections in Chanhassen and Eden Prairie. Support early rapid response to new infestation.	\$ 75,000.00	\$ -
14	Chloride Initative This is a new budget item. The District is taking the lead on a chloride initiative for Hennepin County.	\$ 19,000.00	\$ 19,000.00
15	Cost-share* Provides technical assistance and funds for our cost-share program.	\$ 200,000.00	\$ -
16	Creek Restoration Action Strategies Phase 2* Provide funds to determine causes and solution to the deterioration of creek reaches. The funds allow us to conduct prefeasabilities analysis.	\$ 20,000.00	\$ -
17	Data Collection and Monitoring Monitor and collect water quality data as identifies in our lakes and creeks report as well as collecting data for potential CIP sites and monitoring effectiveness of implmented CIPs.	\$ 186,000.00	\$ -
18	District Wide Floodplain Evaluation - Atlas 14/SMM model* Maintain and update SWMM model.	\$ 20,000.00	\$ 20,000.00
19	Education and Outreach Develop education materials to raise awareness. Fund master water stewards program. Support programs that engage our community from youth to local decision makers. Maintain and enhance website.	\$ 119,000.00	\$ -
20	Plant Restoration - U of M Partner with the University of Minnesota to implement plan restoration measures on Lake Susan, Lake Riley, Mitchell Lake and Staring Lake.	\$ 42,000.00	\$ 2,000.00
21	Repair and Maintenance Fund *	#REF!	#REF!

Develop and implement grant program that LGU can use to repair and maintain stormwater infrastructure.

This is a multi year program that has a balance of \$102,005. Next levying is expected in 2020.

	levying is expected in 2020.		
22	Survey and Analysis Fund * Funds in this category are funds dedicated in helping the District survey its resources as well as for analysis This is a multi year program that has a balance of \$13,837.	\$ 177,005.00	\$ 177,005.00
23	Wetland Management* The District will have enough carry over from 2018 that it will not need all of 2019 plan allocation. Work currently is in the surveying of watershed and identifying function and values of the wetlands.	\$ 135,000.00	\$ 35,000.00
24	Groundwater Conservation* Groundwater Conservationw as also identified as part of our 10 year plan process. The funds will be used in for project and studies.	\$ 130,000.00	\$ 30,000.00
25	Lake Vegetation Implementation Funds in this category are to cover expenses for approved lake vegetation plans.	\$ 75,000.00	\$ -
26	Opportunity Project* Funds in this category are for new opportunity projects that were not identified in the 10 year plan CIP program.	\$ 200,000.00	\$ 100,000.00
27	Stormwater Pond The District is partnering with the University of Minnesota and the Cities of Bloomington, Chanhassen, Eden Prairie and Shorewood on a research project to identify if ponds are internally contributing phosphorus and if iron filings could reduce internal loads.	\$ 22,000.00	\$ 22,000.00
28	TMDL - MPCA Assist and provide input in the TMDL process.	\$ 10,000.00	\$ -
29	Bluff Creek Tributary* Based on finalizing design for the project an additional \$50,000 is being allocated for the implmentation of this project. This project is made in partnership with the City of Chanhassen.	\$ 230,000.00	\$ 230,000.00
30	Wetland Restoration and Flood Mitigation*	\$ 750,000.00	\$ 400,000.00
	This project will rehabiliate a wetland complex on the northwest corner of Pioneer and 101. The funds identified in here are for the purchases of two of three homes that would need to be removed. The City of Chanhassen will be purchasing the third home through the help of the Department of Natural Resources. In addition, the District will be recieving targeted funds for restoration purposes only for close to 300K. The City of Chanhassen, Department of Natural Resources, Clean		

20,000.00 \$

20,000.00

Water Legacy Funds, Carver County Soil and Water Conservation

District.

31 Chanhassen High School *

Implement capture and reuse project at Chanhassen High School.

This is a multi-year project that is funded by a Stormwater Metropolitan Council Grant (\$200,000) with a District match of \$50,000. Additional funds are needed for this project in order to implement as bids came back higher then expected. The District

is levying an additional \$75,000. Chanhassen will be contributing as well. 32 Lake Riley - Alum Treatment 1st dose * 20,000.00 \$ 20,000.00 Alum treatment was implemented in 2016. District will be monitoring but no additional funds are needed at this time. This is a multi-year project. No additional funds are needed at this time. Monitoring will continue to assess longetivity at efficacity of the treatment. Ś Ś 33 Lake Susan Improvement Phase 1 * The Spent Lime project will be completed in 2016 and the District will be monitoring in 2017 through their data collection program. The City of Chanhassen was a partner on this project. No additional funds are needed at this time. Monitoring technology through Data Collection. Project is complete. 50.000.00 \$ 50.000.00 34 Lake Susan Water Quality Improvement Phase 2 *~ Lake Susan Water Quality project is looking at capturing and resuing water from towncenter. Project is currently being implemented. This is a multi-year project funded by the Clean Water Legacy Funds (\$233,400) and with \$150,000 District funds levied in 2015. The City of Chanhassen is a partner on this project. Based on Recent Bids an adiitional \$80,000 was identified as needed. 35 Rice Marsh Lake in-lake phosphorus load 50.000.00 \$ 50,000.00 Alum treatment is anticipated to be implemented in 2018 if conditions are right. 36 Rice Marsh Lake Water Quality Improvement Phase 1* \$ 150,000.00 \$ The Rice Marsh Lake Water Quality Improvement Phase 1 is to address external loads that are coming from the subwatershed

northwest of Rice Marsh Lake.

37 Riley Creek Restoration (Reach E and D3) *~

Provide funds to implement restoration of Reach E and D3 on Riley Creek. Additional funds are needed to complete the project. This is a multi-year project. The District is levying an additional \$400,000 in 2018 for this project. Anticipated cost for the project is \$1,515,000. The City of Eden Prairie and the Lower Riley Creek Watershed District will be partnering in this effort but funds (anticipate \$300,000 and \$150,000 respectively).

38 Upper Riley Creek Stabilization and Restoration*

This project will be levied over several years. The anticipated cost of this project is 1,625,000.

39 Fire Station 2 (Eden Prairie)*

\$ 1,727,987.00 \$ 1,427,987.00

\$ 425,000.00 \$

\$ \$ Implement a project to capture and reuse water at fire station 2 in Eden Prairie.

This is a multi-year project that is funded by a Stormwater Metropolitan Council Grant (\$99,287), City of Chanhassen and the District match of \$19,206.50 each. Project anticipated to be completed in 2017. No additional funds needed.

Purgatory Creek Rec Area- Berm/retention area - 40 feasibility/design* The District and the City of Eden Prairie will be doing a feasibility to design phase to determine maintenance and repairs needed for this area.	\$ 50,000.00	\$ 50,000.00
41 Lotus Lake in-lake phosphorus load control* Pending feasibility study and invasive species check, internal control of phosphorus is anticipated in Lotus Lake in 2018.	\$ 95,000.00	\$ 95,000.00
42 Lotus Lake - Feasability Phase 1 The UAA identified management of internal loads to Lotus Lake.	\$ -	\$ 95,000.00
43 Purgatory Creek at 101*	\$ -	\$ -
Project will be implemented in 2016 - no additional funds are needed for the creek restoration on Purgatory Creek near highway 101. The City of Minnetonka was a partner on this project. <i>Project completed.</i>		
44 Silver Lake Restoration - Feasibility Phase 1* Implement stabilization project north of pleasant view rd.	\$ 167,500.00	\$ -
45 Scenic Heights* This is water quality and habitat restoration located on the School of Forest grounds at Scenic Heights Elementary School. This is a multi-year project. Partners include Minnetonka School District (\$45,000), City of Minnetonka and Hennepin County (\$50,000).	\$ 80,000.00	\$ 80,000.00
46 Hyland Lake in-lake phosphorus load control This project is intended to stabilized an existing gully that is delivering sediment to Silver Lake. In conjunction with the channel stabilization, storm sewer improvements will be made to reduce the scour force of the runoff. Ditch checks with iron filing will be installed within the channel to reduce phosphorous loading to Silver Lake as well. Three River Park District is a partner on this project.	\$ 120,000.00	\$ (30,000.00)
47 Duck Lake watershed load* The project has change to focus on implementing watershed load reductions in the subwatershed and working with our stakeholders.	\$ 200,000.00	\$ 200,000.00
48 Reserve Contingency funds.	\$ 100,000.00	\$ -

MEETING MINUTES

Riley-Purgatory-Bluff Creek Watershed District

November 7, 2018, Board of Managers Governance Workshop and Monthly Meeting

PRESENT:

Managers: Jill Crafton, Treasurer

Larry Koch

Dorothy Pedersen, Vice President

Dick Ward, President

David Ziegler, Secretary

Staff: Zach Dickhausen, Water Resources Technician

Terry Jeffery, Project and Permit Manager

Michelle Jordan, Community Outreach Coordinator Joshua Maxwell, Water Resources Coordinator

Scott Sobiech, Engineer (Barr Engineering Company)

Maya Swope, RPBCWD Staff

Michael Welch, Attorney (Smith Partners)

Other attendees: Paul Bulger, CAC Ryan Majkrzak, Lake Riley Improvement Assoc.

Cole Harrison, Homestead Partners Bryan Maloney, LRIA Greg Hawks, Chanhassen Env. Laurie Susla, LLCA

Commission

1. Call to Order

2

5

8

1

3

Manager Ward called to order the Wednesday, November 7, 2018, Board of Managers Monthly Meeting at 7:01 p.m. at the District Office, 18681 Lake Drive East, Chanhassen, MN 55317.

2. Approval of the Agenda

President Ward noted that the Board had previously cancelled the Board Workshop on the Permitting Program that had originally been scheduled for 5:30 p.m. tonight. He said it will be rescheduled, and he added it as agenda item 9d – Reschedule Permitting Workshop. President Ward removed from the agenda item 8j – Personnel Committee: Salary Adjustments, which will be on the December agenda. He added item 9e – Watershed Development Workshop. Manager Crafton requested adding a discussion item about tracking ecological services that are lost. President Ward added it as agenda item 9f.

Manager Koch requested removing 6a – Accept October Staff Report, 6b – Accept October Engineer's Report with Attached Inspection Report, and 6c – Pay App #2 Lake Susan Park Pond – from the Consent Agenda. Manager Koch requested an update on the Peterson contracts and being brought up to date on the Chanhassen High School and Lake Susan Park Pond projects during the discussion of the Engineer's Report. President Ward added these items as 9g, 9h, and 9i respectively. Manager Koch requested that a discussion about the annual audit

and the auditor be added to the agenda for this month or the December agenda. The Board agreed to add it to the December agenda.

December agenda.

Mr. Jeffery reported that the City of Eden Prairie requested the Board remove agenda item 8g – Approve Cooperative Agreement with the City of Eden Prairie for Lower Riley Creek.

Attorney Welch pointed out that the Board may want to hear the project status update before acting on the Pay App #2.

Manager Pedersen moved to approve the agenda as amended. Manager Crafton seconded the motion. <u>Upon a vote</u>, the motion carried 5-0.

3. Matters of General Public Interest

6

7

1

2

4

5

8 9

1 2

3

4

5

6

7

8

1

2

3

5

7

8

President Ward explained the procedure for raising matters of general public interest and opened the floor.

Mr. Paul Bulger of 15807 Southlawn Road, Eden Prairie and president of the CAC asked the Board to please use the microphones during the meeting. He commented he found the meeting minutes from the TAC extremely helpful and encouraged the Board to adopt said practices moving forward.

Mr. Ryan Majkrzak of 9001 Lake Riley Boulevard and president of the Lake Riley Improvement Association commented bout the discovery of zebra mussels in Lake Riley. He extended his appreciation for the watershed's spirit of collaboration about the zebra mussel discovery and communication about next steps. Mr. Majkrzak remarked that this could be used as an opportunity to learn and improve for the future. He said one area to focus on is inspections, and he talked about how Lake Riley had a part-time inspection schedule. Mr. Majkrzak commented that other lakes in the watershed are at a great risk of zebra mussel infestation now due to the risk of zebra mussels being carried from Lake Riley to other lakes. He went into different ideas of a more robust inspection program. He commented that education is another area for focus. There was a brief discussion of what could have been done more effectively to engage the lakeshore homeowners regarding prevention and monitoring.

Ms. Laurie Susla of 7008 Dakota Avenue, Chanhassen, commented that she does not understand any scenario in which part-time inspections are worthwhile. She said her plea is that the watershed steps up its involvement because prevention is the only way. She encouraged the watershed to work with the cities and county to encourage them to step up their involvement. Manager Koch noted that residents of Lotus Lake contribute their own funds to pay for additional inspection time. Ms. Susla said that since 2012, residents around Lotus Lake have been paying for additional inspection time. She said that Christmas Lake residents privately fund inspections to the tune of \$40,000 per year.

4. Reading and Approval of Minutes

a. October 3, 2018, RPBCWD Board of Managers Monthly Meeting

Manager Ziegler asked for a correction on page 10, line 354 so the sentence reads, "...submissions and..."

Manager Crafton requested that on page 2, line 19 the word "was" be inserted so the sentence reads "the vote was taken." She also asked that on page 5, line 135, the minutes be edited to correctly identify the Technical Advisory Committee. Manager Crafton noted a correction on page 3, line 59 to change the word "explaining" to "explain."

Manager Pederson noted that on page 4, line 122, the word "approved" should be corrected to "approve." She also requested that on page 5, line 160 the words "give that" be replaced with "because," and on page 8, line 267 insert the word "was" so that the sentence reads, "...that was the intention."

5

6

7

1

2

3

5

6

8

9

1 2

3

5

8

9

Manager Koch requested a change on page 7, line 215 to change "retains" to "will retain." He also noted a

change to be made on page 8, line 292 to replace the word "satisfactory" with "substantial."

Manager Crafton moved to accept the minutes as amended. Manager Pedersen seconded the motion. Upon a vote, the motion carried 5-0.

5. Consent Agenda

President Ward read aloud the Consent Agenda item: 6a – Approve Permit 2017-047 Fawn Hill Modification with Staff Recommendations [previously item 6d].

Manager Ziegler moved to approve the Consent Agenda. Manager Koch seconded the motion. Upon a vote, the motion carried 5-0.

6. Citizen Advisory Committee (CAC)

Mr. Paul Bulger, CAC President, reported that the CAC had a meeting in October and an item of note was the discussion of the Cost-Share Program. He noted that Ms. Jordan led the discussion. Mr. Bulger said that the details are in the CAC's meeting minutes.

Ms. Jordan summarized what will be discussed at the CAC's November 19th meeting.

Manager Koch requested the Board hold a workshop on the Cost-Share Program and policy. There was discussion about the idea of a workshop and the timeline for the updates to the Cost-Share Program. Ms. Jordan noted that the plan is to bring a first draft to the Board at its January meeting. President Ward directed staff to schedule a workshop for the same evening as the Board's January monthly meeting. Ms. Jordan noted that the District typically holds workshops at 5:30 p.m.

Manager Pedersen asked Mr. Bulger if the CAC discussed the number of members it would like to have on the CAC in 2019. He said no. Manager Pedersen asked his opinion on the best number of CAC members for a functioning committee. Mr. Bulger responded that there are 12 appointed CAC members now and the committee struggles to get 8 members to show up. He said that he doesn't see a need to restrict the committee to 12 members.

7. Action Items

a. Accept September Treasurer's Report

Treasurer Crafton communicated that the report has been reviewed in accordance with the District's internal controls and procedures. Manager Ziegler moved to approve the Treasurer's Report. Manager Pedersen seconded the motion. Manager Koch had a question about the Landbridge item. Mr. Jeffery respond that the Landbridge check represents two previous checks that were never received by the company, so the District voided them and is reissuing payment in one check. Manager Koch went through his additional questions about the Treasurer's Report. Attorney Smith pointed out the motion should be to accept the Treasurer's Report instead of approve it. Managers Ziegler and Crafton accepted that friendly amendment to the motion. Upon a vote, the motion carried 5-0.

b. Approve Paying of Bills

Manager Crafton moved to pay the bills. Manager Koch asked Engineer Sobiech for details about Pay App#2, the adjustment, and how the total payment amount of \$104,250 was configured. Engineer Sobiech responded with details about how the Pay App #2 was adjusted. Manger Ziegler seconded the motion.

1

3

5

7 8

2 3

6

5

2

3 5

2 3

5 6

Attorney Welch noted that the Board is considering Pay App #2 before Paying the Bills. Manager Ziegler withdrew his second. Manager Crafton withdrew her motion to pay the bills.

Manager Crafton moved to approve Pay App #2 Lake Susan Park Pond Watershed Treatment and Stormwater Reuse Project. Manager Ziegler seconded the motion. Attorney Welch asked the managers if they were all comfortable with the nature of the revision of this motion. The managers responded yes. Upon a vote, the motion carried 5-0.

Manager Crafton moved to pay the bills. Manager Ziegler seconded the motion. Upon a vote, the motion carried 5-0.

c. Release Call for Application to 2019 Citizen Advisory Committee

Ms. Jordan noted that the meeting packet included the application materials the District used last year, and the recommendations made last year by the subcommittee established to look at the CAC appointment process. The managers discussed their opinions about the language in the notice for applications and the number of CAC members to appoint.

Attorney Smith clarified that the purview of the CAC is defined by the CAC, and the CAC can take up any watershed issues it wants. He added that he doesn't see any legal issues with the Board expressing in its notice what might be interests that the CAC will consider. Attorney Smith stated that statute requires the membership to include at least five members. He commented that he doesn't see a legal concern with the notice language as it is written. He explained that overall the language as written strikes him as descriptive and inviting, not limiting.

Mr. Bulger recommended the Board reconsider the need for a CAC quorum. Attorney Smith remarked the need for a CAC quorum was established by the CAC in its Bylaws, so if the CAC wants to modify that item, it needs to revisit its Bylaws.

There was further discussion.

Manager Ziegler moved to grant staff flexibility with the language in the notice for CAC applications and provide staff flexibility to make such minor edits as needed including about the length of time to keep the application process open. Manager Crafton seconded the motion. Manager Koch moved to amend the motion to limit the number of CAC members to 12. Manager Pedersen seconded the motion to amend. Upon a vote, the motion to amend carried 5-0.

Upon a vote, the motion made by Manager Ziegler, seconded by Manager Crafton, carried 5-0. Ms. Jordan asked if the Board is also directing staff to issue the notice. The Board indicated yes.

d. Approve 2018 Annual Communication

Ms. Jordan mentioned that staff plan to print some copies of the communication in-house to bring to MAWD in December, and then the piece will be updated with final numbers at the end of the year. She asked the Board for feedback on the 2018 Annual Communication. Managers provided their comments about the piece. Manager Pedersen recommended including information about the recent discovery of zebra mussels in Lake Riley.

Manager Koch moved to approve the 2018 Annual Communication and direct staff to distribute it. Manager Pedersen seconded the motion. <u>Upon a vote, the motion carried 5-0.</u>

e. Approve Permit 2018-056 Bluff Creek SW Tributary Restoration with Exception and Staff Recommendation

Mr. Jeffery explained that this permit application is from the watershed district to improve a channel

tributary to Bluff Creek. He described the channel and noted the District's CRAS identified this reach as a high priority. Using PowerPoint slides he pointed out aspects of the site. Mr. Jeffery said that the District has secured an easement with the City of Chanhassen but has not yet secured one with the Bluff Creek Senior Housing. He pointed out on a map the area that does not yet have the secured easement.

He went through the review as related to rules B, C, D, F, and G. He talked about the project goals, including reduction of shear stress and reduction of scour.

Mr. Jeffery stated that staff recommended approval of the exception to Rule B and approval of the permit based on staff recommendations. Manager Ziegler asked of the easement isn't granted will the project be at risk. Mr. Jeffery responded no. Engineer Sobiech noted that the easement aspect will not impact the rest of the project. Staff answered further questions asked by the managers. Manager Pedersen noted that the included plant list comprises plants that deer love to eat, which could be an issue, and there are better plant options. She said she will be happy to send a list of more appropriate plants to Mr. Jeffery.

Attorney Smith provided comments including that the recommendation on the permit includes, as it is stated in Mr. Jeffery's report, that staff finds that there is adequate technical basis for the exception. Attorney Smith explained that this means all of the data supplied and all of the findings are significant in that there is a lot of technical data supporting the exception request.

Manager Ziegler moved to approve the exception request for permit application 2018-056 based on recommendations and review of the project by staff and based on that information provided indicating the options to the exception would lead to results worse than if the exception was granted. Manager Crafton seconded the motion. Attorney Smith asked if the Board wanted to handle both the exception and permit in the same motion. The Board indicated yes. Manager Zeigler made the friendly amendment to his motion to include approving Permit 2018-056 based on staff recommendations.

Upon a vote, the motion carried 5-0.

Attorney Smith stated that this is structured unusually because it is one of the requirements for complete application to have the ownership necessary. He said that given that and given the timing the applicant is looking at, the second condition listed in the information in the Board packet means if the easement is given at the time that the project needs to move forward, then this permit approves it; if the easement isn't granted, then this permit doesn't approve it but does carry on with the approval for all the rest of the project.

f. Local Surface Water Management Plan (LSWMP) - City of Minnetonka

Mr. Jeffery noted that the City of Minnetonka provided its LSWMP to the District, and the District requested a review extension from the City. He stated that the City approved, in writing, the extension. Mr. Jeffery said staff will bring this item back to the Board at a future meeting.

g. Award Bid for Bluff Creek Tributary Project

Engineer Sobiech reported that on October 26, the District Engineer held the bid opening for the Bluff Creek Tributary Project. He reported on the received bids. Engineer Sobiech explained that Sunram Construction submitted the lowest bid at \$213,599, and the contractor supplied all of the required documents except for the sworn statement. He noted that the contractor did supply to Barr Engineering an electronic copy of the sworn statement by 1:30 p.m. and supplied a wet copy to the District later. Engineer Sobiech said staff recommends the Board awards the bid to Sunram Construction as the apparent low bidder and authorizes the Administrator to sign the notice of award, agreement, notice to proceed at the appropriate times, and to execute change orders not to exceed 10% cumulatively, and, if need be, execute a change order to change the project to remove from the project the watershed on the Senior Housing property is that easement is not attained.

2

3

4 5 7

the sworn statement later via email and subsequently via hard copy. Attorney Smith reported that the District's Legal Counsel's analysis finds that this situation does not create a competitive advantage for Sunram and it is within the scope of irregularities that the owner, the Watershed District, reserves for itself the right to waive. He said the spirit of the oversight was corrected within hours and the letter of the oversight was corrected within days. Attorney Smith reiterated that Legal Counsel's view is that this situation in which the sworn statement was not with the bid at the time of the opening and the oversight was corrected such that the sworn statement was provided to the District is within the realm of the Board's right to waive. Additionally, Attorney Smith noted that under the contract documents, the Board can reject all bids and decline to award a contract. He reiterated that the Board is not required to award a bid. Manager Koch moved to send out notice of bid award and that the District confirms its findings that the

Attorney Welch said that in this circumstance, the apparent lowest bidder and the second-lowest bidder

neglected to include the sworn statement of responsible bidder. He said that the lowest bidder provided

bid was submitted with the required statutory notice, the sworn statement was submitted within hours of bid opening, the Board finds the fact that the sworn statement not being included at bid opening does not give advantage to the lowest bidder in comparison to the other bidders, and the Board authorizes the Administrator to send out the notice of award and execute change orders as described and recommended by staff. Manager Ziegler seconded the motion. Upon a vote, the motion carried 5-0.

h. MAWD Annual Meeting

President Ward said that the Board needs to appoint two representatives and one alternate to represent the District was the Annual MAWD meeting being held November 29-December 1. He summarized topics that will be addressed at MAWD. Mr. Jeffery noted the managers who are not delegates should make their position on the items known so the delegates can consider all information in deciding how to vote.

Manager Pedersen nominated Manager Crafton as a MAWD delegate. Manager Ziegler seconded the motion. Manager Koch nominated President Ward as a delegate. Manager Pedersen seconded the motion. Manager Pedersen nominated Manager Ziegler as the alternate delegate. Manager Koch moved to consolidate the motions into one motion and to approve the motion to appoint Manager Crafton and President Ward as delegates and Manager Ziegler as alternate. Manager Zeigler seconded the motion. Upon a vote, the motion carried 5-0.

Attorney Smith noted the Board meeting packet contains the information about the MAWD resolutions being considered at the annual meeting. He highlighted Resolution #4 that would require watershed district permits for the Department of Natural Resources. Attorney Smith described the resolution and its implications for the District. The Board briefly discussed this item. The managers agreed to send comments about the resolutions directly to Administrator Bleser.

8. Discussion Items

a. Upcoming Meetings

President Ward noted the list of upcoming meetings and events as listed on the meeting agenda.

b. Upcoming 2019 Board of Managers Regular Meeting Schedule

President Ward noted that the 2019 meeting schedule is included with the meeting materials in the Board packet.

c. Rescheduling Permitting Program Workshop

The Board agreed to hold the permitting workshop on November 14 from 5:30 p.m. to 7:00 p.m. Mr. Jeffery mentioned the City of Eden Prairie would like to hold a meeting with the Board to discuss the Duck Lake Project. The Board directed Mr. Jeffery to coordinate a meeting with the City of Eden Prairie and to set it for a time immediately prior to the Board's December regular monthly meeting if possible.

d. Watershed Development Workshop

Manager Pedersen said she thinks this watershed has made huge gains, is organized, has a great 10-year plan, has great staffing, and has been recognized for its accomplishments. She said she thinks this watershed has been working toward becoming a leader for watersheds in the state. Ms. Pedersen commented she thinks this watershed should explore what it could do to forge a path of cooperation to better use limited dollars that are available in order to start looking a little bigger, even beyond the 10-year plan. She proposed the District set up a brainstorming session with the managers, staff, the public, and other key people to discuss how to come up with projects that could involve many groups, including agencies, cities, non-profits, lake and homeowner associations, and so on. Manager Pedersen said that one example is the irrigation controllers that have been discussed at recent meetings. She said this collaboration could move forward water conservation policy.

Manager Pedersen moved to direct staff to coordinate a brainstorming session in the form of a watershed development workshop to discuss the topics as mentioned. Manager Crafton seconded the motion. <u>Upon a vote, the motion carried 5-0.</u>

e. Tracking Ecological Services

Manager Crafton remarked that the District has focused on water, but there are a lot of natural systems in place in the watershed. She said an example is that when a project removes trees, the functions of those trees are removed from the ecological system.

Manager Crafton moved to direct staff to figure out how and start tracking lost ecological services and gains, too. Manager Pedersen seconded the motion. Manager Koch moved to amend the motion to direct staff to gather the information about what is available and what could be accomplished and to report back to the Board. Manager Crafton seconded the motion to amend. The motions were acted upon in one vote. Upon a vote, the motion carried 5-0.

f. Accept October Staff Report

Manager Koch raised the topic of 3D imaging for data collection. Engineer Sobiech described collecting data by drone and 3D-imaging. Manager Koch said he thinks the District should review its Aquatic Invasive Species (AIS) monitoring program. He commented that he learned that zebra mussels can spread between waterbodies via transport on watermilfoil. He asked for updates on the Chanhassen High School and Lake Susan Park Pond projects. Engineer Sobiech provided the updates. Manager Koch asked for an update on the District's wetlands work. Mr. Jeffery responded. Manager Koch asked staff to provide at a future meeting an update on the Lakes AIS meeting.

Manager Ziegler moved to accept the October staff report. Manager Koch seconded the motion. <u>Upon a vote</u>, the motion carried 5-0.

g. Accept October Engineer's Report

Manager Koch noted his questions about the hydrologic and hydraulic model referenced in the report and asked for more information on what the Engineer is proposing. Engineer Sobiech noted the District has routinely budgeted for routine updates of that model. He said that to take it a step further, staff met with the City of Bloomington, and the City is willing to provide its model to incorporate it into the District's model. Engineer Sobiech said this work with the model will allow finer resolution and address not only flooding but also water quality and trying to tack on protecting creeks downstream from further erosion.

8

3

0

5

8

7

1 2

3

Engineer Sobiech said the idea is to use the City of Bloomington and its model integration as a scalable pilot test and come up with an idea and go back to the TAC to discuss how it worked and benefits and enhancements and ask if other cities are interested.

Manager Koch asked about the status in which certain construction was taking place without a permit. Mr. Jeffery said yes, in Saville West a house was constructed, and the homeowner has brought his property into compliance by installed the stormwater reuse system that was a condition of the developer's permit from the watershed. Mr. Jeffery reported that the developer has resubmitted to the District, and Engineer Sobiech is in the process of reviewing that submittal. Mr. Jeffery said that progress is being made, but there is still a disconnect.

Manager Ziegler moved to accept the Engineer's Report. Manager Pedersen seconded the motion. <u>Upon a vote</u>, the motion carried 5-0. Upon a vote, the motion carried 5-0.

9. Upcoming Events

- Citizen Advisory Committee Meeting, November 19, 6:00 p.m., District Office, 18681 Lake Drive East, Chanhassen
- RPBCWD office closed, Friday, November 23, 2018.
- MAWD (Minnesota Association of Watershed Districts) Annual Meeting, November 29-December 1, Alexandria, Minnesota.
- RBCWMD Board of Managers Regular Board Meeting, December 5, 2018, 7:00 p.m., District Office, 18681 Lake Drive East, Chanhassen

10. Adjourn

Manager Koch moved to adjourn the meeting. Manager Ziegler seconded the motion. <u>Upon a vote, the motion carried 5-0</u>. The meeting adjourned at 9:34 p.m.

Respectfully submitted,
David Ziegler, Secretary

RPBCWD Staff Report

December 5, 2018

Administrative

50th Anniversary Celebration: Come explore with us!

Staff continues to prepare for 2019 events.

Aquatic Invasive Species

The district is hosting an informational meeting on December 12th. The event is held in partnership with the City of Chanhassen, City of Eden Prairie, Carver County, and MNDNR. In addition to announcing to our membership the event, the District also sent to approximately the invitation to shoreline residents in the District.

Annual Report

Staff has begun working on the Annual Report.

Audit

Please see packet for additional information.

Budget

Please see packet for further information.

Data Requests and Research Extension

No requests.

Grants

Metropolitan Council approved our final grant reporting for Fire Station #2. Grant is closed BWSR - Lake Susan Park Pond. We will be completing the grant this year and will be reporting for final payment.

Metropolitan Council - Chanhassen High School. We will be closing out this grant at completion of the project.

Hennepin County Chloride Initiative - Workplan was approved

Cost-share Chloride Program - Workplan was approved

Wetland Restoration at Pioneer - Workplan was approved

MAWD

Staff has been preparing for the annual meeting. The District will be tableing an education and outreach program. We will be highlighting the District's canoe education tool.

Minnetonka Local Surface Water Management Plan

Please see board packet for further information.

Citizens Advisory Committee

October meeting

The CAC met for their monthly meeting Monday, November 19. Manager Ward attended as the board representative. Staff Jordan continued work with the committee on the cost-share program revamp (see cost-share section below). CAC meeting minutes are included in the board packet.

2019 CAC appointments

Cost share applications were opened November 8th, with a deadline of December 20th, 4 pm. Promotions were sent to partner orgs, general contacts, and news outlets. A press release was picked up by two news outlets. The application form is hosted on the district website. As of Nov 29, three new individuals had applied. One of these lives within the watershed district, two do not. Four of the nine current members have reapplied. The chair, Paul Bulger will not be reapplying. Staff anticipate the other four current members will reapply. The applications that have been submitted to date are included at the end of the staff report. Staff will continue to promote the open positions over the next month.

Programs and Projects District-Wide

Cost-share program

Updates:

Staff continued work with the Citizens Advisory Committee at their November meeting. The agenda for the discussion is included below. The last two items, the survey and looking at other programs did not fit into the meeting due to the robust conversation that was had. Staff send this information out in a follow-up email and are collecting feedback on it from the CAC. Managers discussed the idea of having a board workshop on the results of the process in January or a later date if appropriate. At this point, it looks like February might be a more timely target for that workshop. Staff will continue to update the board on the process as it continues.

Cost-share discussion: agenda

1. Nuts and bolts

Walk through draft timeline as presented to the board

Question: What is missing

2. What is the need?

Review comments and themes from previous discussion

Question: Are these categories reflective?

Question: What is missing?

Review description of the program from the 10-Year Plan

Question: How do your ideas and the plan align?

Review existing program description & application

Question: How does it align with your ideas and the plan?

3. How do we build a program that addresses that need?

Review existing program description & application

Question: What is getting in the way?

Review draft survey questions

Question: What do we most want to know?

Question: What is missing? Review examples of other organizations.

Question: What already exists that can serve us?

4. What is already out there we can learn from?

Organization What do you like? What don't you like?

Nine Mile Creek WD

MWMO

Rice Creek WD

Ramsey-Washington Metro WD

Capital Region WD

Philadelphia Water Rain Check

Thrivent Action Team

Other thoughts:

5. What can we learn from our program participants? Please review draft survey questions and submit changes and additions.

Regulatory Program (T. Jeffery)

<u>Permitting</u>

Three (3) applications were submitted to the District's online permitting system since the Movember 7, 2018 Board Meeting. These include a redevelopment of a warehouse in Eden Prairie which will involve less than 50% disturbance of impervious surface, the construction of a new home in Deephaven, and CenterPoint Energy is continuing their inspection and maintenance of an existing gas pipeline. Administratively approved permits are listed in the table below.

PERMIT #	ADDRESS	PROJECT DESCRIPTION
2018-069	C.R. 101, Minnetonka	The excavation and repair of an existing pipeline. This was considered an emergency repair under Rule A. Rule C - Erosion Prevention and Sediment Control was the only rule triggered.
2018-070	4917 Vinehill Road, Deephaven	Construction of a new single family home on existing lot of record. As the project was more than 500 feet

from a waterbody, the site only triggered Rule C.

The meeting held on November 2nd produced additional ideas about potential alternatives to achieve the required water quality removal efficiencies, including the utilization of Pond K. Eden Prairie was going to get bathymetry data to help determine if adequate water quality volume is present in Pond K. Staff Jeffery and Engineer Sobiech continue working with Eden Prairie and their consulting engineer to permit the proposed Preserve Boulevard project.

Staff Jeffery and Engineer Sobiech met with Eden Prairie Staff and their consulting engineer on November 21, 2018 to continue discussions regarding Duck Lake Road. There has been no



change in the proposed stormwater treatment, as the project still would rely on school property to treat runoff from Prairie View Elementary School and a small portion of the road leaving most of the project area untreated. A significant portion of the project area would only be treated for large solids with the use of sump manholes or similar practice. These would not address smaller sediment particles, phosphorus removal, or abstraction. RPBCWD Rule J require that the applicant "Provide for at least 60 percent annual removal efficiency for total phosphorus (TP) and at least 90 percent annual removal efficiency for total suspended solids (TSS) from site runoff, and no net increase in TSS or TP loading leaving the site from existing condition." The design

team provided an exhibit, which depicts quite clearly, the limitations to infiltrating within the corridor.

The project also proposes trails on both sides of the road, resulting in significant floodplain fill and some wetland impacts. Staff Jeffery and Engineer Sobiech question if they have adequately investigated alternatives that may avoid the need for fill in the floodplain and wetland impacts. The project, as proposed, would result in several variance requests.

- 1. They are not providing compensatory storage for the fill in Duck Lake to construct the trail as as required by Rule B Floodplain Management and
- 2. They are not treating all of the runoff from their site as required by Rule J Stormwater Management.
- 3. Rule G Waterbody Crossings and Structures must comply with Rule B necessitating a variance. (See 1)

Staff still recommends the use of a boardwalk, similar to the one near Chanhassen High School and crossing Nine Mile Creek and floodplain wetlands near Edina High School as well as other areas, to minimize wetland impacts and eliminate fill within the floodplain. Eden Prairie is hesitant as they contend it cannot be maintained in the winter. Staff is also requesting that the site be evaluated for additional opportunities to provide stormwater management and minimize impacts.

Chanhassen, MNDOT, and Carver County have begun preliminary design for the T.H. 101 reconstruction from CSAH 61 to Pioneer Trail. A kick off meeting was held on November 1, 2018. Engineer Sobiech attended on behalf of RPBCWD. A standing monthly meeting is scheduled. Staff Jeffery or Engineer Sobiech will attend these meetings.

Permitting, final design, and right-of-way acquisition is tentatively scheduled to be completed by late fall of 2019. Construction is tentatively scheduled to begin in April of 2020. There are multiple jurisdictions and permitting processes to get through. An Environmental Assessment Worksheet (EAW) has already been performed. A negative declaration was issued for the EAW. A public open house is scheduled for December 4, 2018 from 6 to 7:30PM to be held at Chanhassen City Hall in the Senior Center. More information about the project can be found here: https://www.highway101improvements.com/

Wetland Conservation Act Administration

Since assuming WCA responsibility for Shorewood in October, RPBCWD has not had any WCA application.

Since assuming WCA responsibility for Deephaven in March, RPBCWD has not had any WCA application. There have been four instances of consulting with land owners about various aspects of WCA.

Minnesota Rules allow for RPBCWD to collect a reasonable fee. Per instruction of the Board, staff is evaluating how to best capture the actual costs accrued due to WCA Administration.

Stormwater Research (Gulliver)

No new updates

Data Collection (J. Maxwell)

Rice Marsh Aeration

Staff posted the public aeration notice last month in the Chanhassen and Eden Prairie newspapers twice, as required for the operation of the unit during 2018-2019. Due to the fisheries benefit and common carp management plan, staff were able to waive the \$200 aeration fee. The unit will be turned on in early December. Staff attended the MN DNR aeration workshop this past month which reviewed aeration rules/regulations and highlighted current and upcoming changes to the permitting program.

Summer Field Season

Staff has finalized all physical and chemical data collected in 2018 and submitted it to Barr Engineering for an additional quality control check. Work on summarizing the data for the annual report has begun. All macroinvertebrate samples were sent to Dean Hansen of the University of Minnesota for identification. Zooplankton identification is nearing completion by staff. Staff started training under Limnotech staff on programming the Enviro DIY monitoring

stations. These units will allow the District to remotely monitor and collect continuous water quality data.

Common Carp Management

Common carp surveys across the District were completed in early October, results should be available shortly and will be included in the annual report. The barrier was pulled for the winter.

Staff received 14 radio tags for tracking common carp this winter and have implanted four tags in fish in the upper purgatory creek recreational area and ten in Staring Lake. Two of the tags are are experimental in that they are easier to find but have a shorter battery life.

Creek Restoration Action Strategy

The Creek Restoration Action Strategy was published in the Water Science Bulletin of the Center for Watershed Protection on October 2018.

Staff began walking parts of Purgatory Creek this fall, including the Lotus Lake Branch and the north tributary feeding the Silver Lake Branch. Staff will continue to walk sections of Purgatory Creek to update scores this spring.

CRAS updates and potential additional monitoring for 2019:

- -Additional bank pins installed now and in 2019 at sites that align with upcoming projects (e.g., upper riley)
- -Walking 1st order tributaries that haven't been assessed
- -Doing the LRAS
- -Assessing additional ravine erosion areas
- -Using the stream power index (SPI) to identify and assess potential areas of erosions upstream of wetland, creeks, and lakes
- -Installing DIY stations
- -Use CRAS2 to advance creek stability assessments. TAC suggested District assess potential areas for extended detention to address creek stability concerns rather than require public project to do channel protection as part of the contemplated potential regulatory revisions. Similar to Upper Riley Creek work. Additionally, combine CRAS2 and H&H effort could allow for a larger area assessment.

WOMP Station - Metropolitan Council

Staff visited the WOMP stations twice this month for baseline sample collection.

Education and Outreach (M. Jordan and M. Swope) Volunteer program

Volunteer Appreciation Event December 13th

Staff will host an appreciation event for anyone who has volunteered with the district in the past year. The event will take place on Thursday, December 13th, 6:30-8pm at the Staring Lake Outdoor Center. We'll have a bonfire, refreshments, and a visit from the outdoor center's owl.

Service Learners

Fall service learners have begun wrapping up their service with the district. A total of 6 service learners assisted us with data collection, carp management, and countless other tasks this fall.

Adopt a Dock Program

Most volunteers have returned their plates. Volunteers were notified of the detection of mussels on Lake Riley, and asked to check over their docks if they had not already removed them. No new siting of zebra mussels or brittle naiad were recorded. In the coming months, staff will work to engage more adopt-a-dock volunteers for next season, so as to create a more robust monitoring program.

Master Water Stewards Program

This year's cohort of Master Water Stewards began classes in October, and has participated in 3 sessions to date. The watershed district hosted a coffee meetup on November 15th at Smith Coffee and Cafe, in which RPBCWD stewards from 4 years of the program met to share their capstone projects, talk about other ways to improve local water quality, and learn from staff about the zebra mussels recently found on Lake Riley.

Citizen Advisory Committee

See CAC section above.

Communication Program

Annual Communication

The annual communication is completed and will be updated with final tracking numbers and then distributed to the public.

Speakers Bureau

No new updates.

Tabling & Meetings

No new updates

Water Quality Fact Sheets

Work has begun to update the fact sheets for 2018.

Website & Newsletter

The new website has been launched, and staff are continuing to update content and design on the site.

Youth Outreach

Earth Day Mini-Grants

No new updates. Applications for 2019 will open late winter of next year.

Scenic Heights School Forest Restoration

Postcards were sent to the residents near the school updating them on the project status and plans for 2019. Text included below.



An exciting first year

Scenic Heights Elementary school embarked on an exciting project this year. In partnership with other organizations including the Riley Purgatory Bluff Creek Watershed District, they are restoring the beloved school forest to healthy native habitat.

Last winter saw the removal of woody invasive plants like buckthorn and tartarian honeysuckle. In the spring, the eroded gulley that brings stormwater to the pond was restored. Throughout the growing season invasive plants were managed and in the fall 1.3 acres of short grass prarie were installed.

A hearty thank you (photo on front)

In the fall volunteers installed over 100 native trees and shrubs, that were grown in a gravel bed tree nursery built by an Eagle Scout candidate.

Good things to come

In 2019, we will continue to manage invasive plants like garlic mustard and motherwort and the rest of the 7 acre site will be seeded with natives. A large volunteer planting event will take place in spring, contact us to participate!

Ouestions?

Contact Michelle: mjordan@rpbcwd.org

St. Hubert's 4th Graders

Staff Jordan and Swope visited three 4th-grade science classes at St. Hubert's school on November 8th. They led activities for students to practice the water cycle and learn about watersheds using the watershed sandbox. Staff worked with more than 65 students over the afternoon.



Continuing Education Program

Interfaith winter maintenance outreach.

Staff Jordan and Swope partnered with Nine Mile Creek Watershed District, Bassett Creek Watershed Management Organization, Minnehaha Creek Watershed District, and the City of Minnetonka to lead a winter salting workshop on November 14th. These workshops are designed to train those who buy or use deicing salt at places of worship and nonprofits, on proper materials and application techniques. A similar workshop will be offered on January 8th at the Nine Mile Creek Watershed District headquarters.

Businesses and Professionals Program

Professional luncheon series

No new updates.

Wetland Management

Wetland Inventory

The growing season has ended. Currently more than 100 wetlands have been assessed. Staff Jeffery is working on a way to import into Microsoft Access version of MNRAM. The Board of Soil and Water Resources no longer supports MNRAM and MNRAM v3.0 is not compatible with Microsoft Access 2016

Wetland Conservation Act Administration

There have been no WCA submittals for Deephaven or Shorewood since the last meeting. The District has received a notice of application for Preserve Boulevard in Eden Prairie, T.H. 101 in Chanhassen, and a request from Chanhassen to offer guidance on a late season delineation.

Hennepin County Chloride Initiative

Administrator Bleser met with Freshwater Society, Fortin Consulting and Hennepin County. We discussed ways we can combine efforts in the Chloride Initiative. Workplan for the grant was approved by BWSR.

H and H - Flood Hazard Mitigation and Adaptation

Administrator Bleser and

Bluff Creek One Water

Chanhassen High School

The system is operational and is now being winterized. It will restart in the spring with final stabilization.

Bluff Creek Tributary Restoration

Project has been awarded. Work will begin in December with substantial completion in January.

Riley Creek One Water

Lake Susan Park Pond

Lake Susan Park Pond work is completed and the system has been winterize. Final closeout will happen in the Spring after site is fully stabilized.

Riley Creek

The District is waiting for the bridge specs from the City of Eden Prairie. This is taking a little bit longer than anticipated and thus are delaying us in the agreement and bidding timeline. The City of Eden Prairie continues to review the cooperative agreement. They anticipate putting the agreement in front of council in January.

Rice Marsh Lake Alum

Treatment is completed.

Purgatory Creek One Water

Duck Lake Subwatershed

Administrator Bleser and Staff Jordan have been working with BARR on the Duck Lake Subwatershed assessment.

Fire Station 2

Grant is closed

Lotus Lake Alum

Project completed.

Purgatory Creek at 101

Project is closed.

Scenic Heights School Forest

See updates in Youth Outreach section above.

Professional Workgroups and Continuing Education

American Water Resources Association

- Pre-Conference Workshop
 Administrator Bleser attended a 1 day workshop on water conflict management
 and transformation. The workshop included exercises to strengthen lessons
 learned on managing conflicts.
- Conference

A few highlight from the conference included:

■ A panel discussion from various news sources discussed the biggest obstacles of bringing the science to the public. The idea is to unpoliticize the science and bring it to the public in a way that they can see why it matters. Delivering your own message and ensuring that the public can understand is important. You also need to make sure that you diversify your news source as your audiences look at diverse news sources. You need to keep your messaging concise. The reader needs to be able to visualize and you need to identify the people who will be impacted.

- Quantifying trees and urban forest benefits. Urban trees are desirable and affordable. Average cost benefit is \$71.18/year.
- Stormwater for Sale. Washington D.C. have a rule that retains 1.2" of rainfall on site. Their are no waivers. They do have a fee in lieu structure which is calculated based on the projects they do. Their current fee is \$3.61/per gallon/year. A permit applicant can build up to 1.7" of retention and then sale .5". The District certifies and approves the trade.
- Workshop: Administrator Bleser presented at the conference.

To: Michelle Jordan

Application for Citizen Advisory Committee (CAC)

Name: Joan E. Palmquist

8905 Cove Pointe Road Eden Prairie, MN 55347

I am NOT employed by the district

Email: <u>Joan.Palmquist@outlook.com</u> **Phone:** 952-829-5316 home

612-590-9965 cell

Which sub-watershed are you a part of? Red Rock

Why are you interested in becoming a Citizen Advisor for the Watershed District?

I see this as the next level of involvement in my own journey: moving from unaware, to aware, to active on water quality and achieving sustainable uses for the lakes in our community, and the role of the Watershed District. My husband and I attended a "Evening with the Watershed District" years ago, and from that became aware of and participated in programs like the Shallow Lakes Symposium, the tour of the watershed district, and we are recipients of a cost sharing grant for lakeshore restoration (planted in spring of this year). I just retired and now have time to get more involved in topics of interest to me—like this.

What do you hope to accomplish while serving on this committee?

I hope to help educate and engage more members of our community in the importance of preserving our water quality, the vital role the watershed districts play in this important work, and what individuals can do.

What are the strengths and/or qualifications you can bring to help this committee fulfill its goals?

- Marketing and research consultant for nearly 40 years, with skills to conduct and analyze survey research as well as understand data and make it tell a story. (Retired EVP from GfK)
- Journalism training, grant writing experience
- General business management experience, (running meetings, goal setting, strategic planning, team building, writing, MS Office tools, etc.)
- Interest, enthusiasm and energy for the topic

One of the roles of CAC members is to identify education needs in the community. What is one need related to water, that you have seen?

I see a need for education and awareness building on issues related to what individuals can do.

At the first "Evening with the Watershed" I came away with a much better understanding of the ecosystem of our shallow lake, and several ideas of things we could do like aerating, letting the grass grow longer, etc. I believe education is critical to make people aware of the big picture, but also of what they can personally do to have an impact. I'd like to help improve education and awareness, especially of those who live directly on the lakes.

This could involve, for example, articles or letters to the editor in the local papers, or a column on what people can be doing at certain times of the year, or additional survey analysis.

In addition, there are several large landscaping companies that serve our community (like C'N R) and it might be worthwhile to talk with them about including educational materials to their clients, or improved practices (e.g. cut grass longer) as part of their offerings.

Please send via email to mjordan@rpbcwd.org, or to the address below: 18681 Lake Drive East, Chanhassen MN 55317

RILEY
PURGATORY
BLUFF CREEK
WATERSHED DISTRICT

Deadline: 27 November 2017

Application:

Citizen Advisory Committee (CAC)

Name:

Address wl



Marilynn Torkelson 8956 Braxton Dr Eden Prairie, MN 55347

ise also list address of employment)

Email: Marilynn Torkelson @gmailicom 952 906-1482 home 952 240-1496 cell
Why are you interested in becoming a Citizen Advisor for the Watershed District? I am interested in preserving / restoring aquatic plants, animals, and their habitato
What do you hope to accomplish while serving on the committee?
I hope to provide Knowledge about local mative blant communities & how they help keep water lean & even restore water quality. What are the strengths and/or qualifications you can bring to help this committee fulfill its purpose and duties?
I am a Master Water Steward, Moster Naturalist and President of Prairie Edge Chapter of Wild Omes Wild Omes is a national non profit with local chapter of with local chapter of one of the roles of CAC members is to identify education needs in the community. What is one need, related to water, that you have seen?
Property owners have the power to make a difference

Are you able to commit to attending monthly meetings and special topical meetings as needed?

Position description:

Citizen Advisory Committee (CAC)

deadline: 28 Nov 2016

Position: Citizen Advisor

Type: Volunteer

Term: CAC memberships are renewed annually; no term limits

Time Commitment: CAC members meet on a regular basis. This may include monthly meetings and special topical meetings as needed. Citizen advisors are expected to attend 50% of these meeting and show commitment to volunteering.

Reports to: The District Administrator and the RPBCWD Board of Managers

Purpose: The CAC meets at the request of the RPBCWD Board of Managers to assist in developing programs and activities that help improve and protect the water resources of the RPBCWD. The CAC fulfills legislative requirements for watershed districts (Minnesota Statutes: Section 103D.331).

Scope of Responsibilities: Citizen Advisors provide suggestions to the RPBCWD staff and Board of Managers and volunteer for a variety of projects and activities that help the Watershed District carry out its mission of protecting, managing, and restoring water resources.

Membership Policy

Preference is given to applicants who:

- Are residents of the RPBCWD*
- Represent a balance of areas across the watershed district
- Are property owners, employers or employees in the RPBCWD

Desired Qualifications:

- Interest in natural resource protection/management, education & outreach, planning, etc
- Ability to serve as a liaison to the RPBCWD for the area you live/work
- Ability to work and communicate effectively with others

Benefits:

- Learn more about the watershed and issues facing our land and water resources
- Become an engaged citizen and meet other community-minded people
- Participate in watershed activities and trainings

Deadline:

28 November 2016



^{*}Please check our website for District boundaries or call Michelle Jordan at 952-607-6481

Please send via email to mjordan@rpbcwd.org, or to the address below: 14500 Martin Drive, Suite 1500, Eden Prairie 55344

RILEY
PURGATORY
BLUFF CREEK
WATERSHED DISTRICT

Application:

Citizen Advisory Committee (CAC)

deadline: 28 Nov 2016

Name: Jim Boettcher

Address (if you are employed in the District, please list address of employment):

7476 Crocus Court Chanhassen, MN 55317

Email: jaboettch1@aol.com Phone Number: 612-201-4381

Which sub-watershed are you part of? (example: Duck Lake, Riley Creek, etc. Don't know? leave blank)

Bluff Creek

Why are you interested in becoming a Citizen Advisor for the Watershed District?

Have been involved in lake/stream related issues for over 30 years, as a member of several different advisory committees and commissions in 5 states. Currently a member of the Chanhassen Parks and Rec Commission, Carver County Parks Commission, Carver County Water Management Organization and the DNR's Statewide AIS Advisory Committee. Would like to continue my involvement with the watershed district to help solve water related issues in the district.

What do you hope to accomplish while serving on the committee?

Review all current and future projects in the district; take input from the public on pressing issues; provide guidance to district managers on project objectives.

What are the strengths and/or qualifications you can bring to help this committee fulfill its goals?

Past experience with other watershed management organizations, ability to work with others in resolving issues, personal desire to see improvement in water related issues.

One of the roles of CAC members is to identify education needs in the community. What is one need, related to water, that you have seen?

Need to work with lake organizations to limit amount of contaminants introduced into area lakes, including input from watershed district staff and research groups.

New or returning	aff notes Do they live g in the t watershed district?	First name	Last name	Address where you reside	If you are employed in the watershed district, please also list that address	Email address Phone number	Why are you interested in becoming a Citizen Advisor for the watershed district?	What do you hope to accomplish while serving on the committee?	What are the strengths and/or qualifications you can bring to help this committee fulfill its purpose and duties?	One of the roles of CAC members is to identify education needs in the community. What is one need, related to water, that you have seen?	Are you able to commit to attending monthly meetings and special topic meetings as needed?
New	No (Carver County WMO)	Amber	Wickenhauser	9080 Meadow Way		Amberwicke11 651304: @gmail.com	7129 I am passionate about the environment and making a difference while spreading awareness. I would love to be able to dedicate some of my free time towards this type of volunteer work because I would like to go into an environmental field.	I hope to spread awareness, learn and gain experience in water quality, and meet amazing people who care about the same things that I do.		Runoff for sure. Especially with their lawn care and the type of chemicals that go into the water supply.	
Duplicat	e Duplicate	Amber	Wickenhauser	9080 Meadow Way		Amberwicke11 651304: @gmail.com	7129 I am interested in pursuing a field within environmental management, as well as a position that holds many of my values and ethical viewpoints for how I want to handle environmental problems. I think this position would help me get some hands on and education experience that I have been looking for.	While in this committee I hope to spread awareness about water quality issues as well as come up with solutions with the public to reach a census. I would love to work with policy holders to better understand the policies and limitations and how to work around them.	I am organized, positive, driven worker who is passionate about environmental matters. I am a fast learner and I come from a background of Environmental Design as a degree. Through thsg degree was able to gain a lot of helpful knowledge about runoff, water quality, grading and plantings that can all help when dealing with water related problems.	Runoff is one education need that I have seen. There are many solutions to this issue and I think it would drastically help our water quality if there was more awareness about different planting and vegetation as well as the use of chemicals in our lawns and farms.	Yes
New	No (Lower Minnesota River WD)	Jamie	Bojado	4909 West 114th St.		jhierlmaier@g 952-564 mail.com 4189	I care deeply about clean water. My husband and I will raise our three children next to the river valley, and we want to encourage them to love it and nurture it.	I will be focusing on a dual major at the U of M. I hope to study environmental sciences policy and management, and Spanish. I would like to focus on education and communication. In the future I hope to serve my community in environmental education and advocacy. For now, I am learning and contributing however possible to gain experience.	strengths. I have years of experience in hospitality working with people to	I would like to see more education about compost, and recycling in public education. The history of garbage, and its solutions should be included. Connecting with police stations for national night out in neighborhoods would be great. Literature (stickers) for natural cleaning mixtures, storm drain maintenance, and proper disposal info could be shared as a talking point for communities. Policy is one of the greatest ways we can have an impact on Minnesota's water so I would also like to see citizen outreach and education on legislation, and lobby days.	d ,
New	Yes	Barry	Hofer	10464 Shelter Grove; Eden Prairie, MN 55347	NA	barry_hofer@h (952) 25 otmail.com 0293	had an interest in its beauty and respected its importance despite its apparent abundance to most people. However		excellent communicator, having worked with people at all levels of an organization in working toward a	I feel that most people simply are not aware that we have water quality issues right here in Minnesota, and specifically within the watershed. Unless people have heeded a warning about Zebra mussels or encountered a rare closed beach, I believe the community at large does not believe there are issues (or potential issues down the road) with water quality in the district. I would like to be a part of developing a solution to that education gap.	1
Returnin	g Yes	Sharon	McCotter	7000 Utica Lane, Chanhassen, MN, 55317		sharon.a.mccot 952-934 ter@wellsfargo 2440 .com	to continue to learn and grow my knowledge on local water issues and to provide whatever support the watershed managers need to advance protecting our	I continue to be excited and energized with the sub-committee approach the CAC has been using the past year. That approach has given CAC members the opportunity and frankly permission to participate and champion water causes that they are interested in. I've seen a renewed interest by several e CAC members since taking this approach. Members feel like they are really contributing and making a difference. I also really like the external focus of our work of late and also how the board of managers is entrusting us with more and more opportunities to learn and help i.e. the 10 year plan comment process, the website and of late the cost share process. Staff continue to invest in us so we can be better water stewards i.e. the Wetland Walk. The excitement over water protection last year was really contagious both within and outside the CAC. I would like to continue: Learning and sharing at appropriate levels within my community - Improving the CAC infrastructure i.e. on-boarding new CAC members, balancing CAC action with CAC education - Awareness and involvement in move volunteer opportunities - Supporting fellow CAC members with the passion projects	to help with agenda creation, minute review and meeting facilitation - Strong organizational skills - Reliable	While there are lots of resources, it's often daunting for the average person to know where to go for answers when they want/need to do a water related project. Many people are curious about rules, laws, etc. but are reluctant to ask, fearing there will be a spotlight on them and their property going forward. Past experiences with the DNR have not proved fruitful and have actually caused folks to take aversive action. How do we provide a safe haven for folks to ask question so they are armed with good information when making water related decisions? There needs to be a written concise way of explaining jurisdiction and whose rules take precedent over others. If it's not crystal clear to all of us and there may be a perception that there is no "safe haven" to ask questions, we aren't really fostering the spirit of compliance even when folks might want to comply. this continues to be a big opportunity for the watershed.	o
Returnin Returnin	g Yes	Marilynn Joan Jim	Torkleson Palmquest Boettcher	See attached See attached See attached							



Memorandum

To: Riley-Purgatory-Bluff Creek Watershed District Board of Managers and District Administrator

From: Barr Engineering Co.

Subject: Engineer's Report Summarizing November 2018 Activities for December 5, 2018, Board

Meeting

Date: November 28, 2018

The purpose of this memorandum is to provide the Riley-Purgatory-Bluff Creek Watershed District (RPBCWD) Board of Managers and the District Administrator with a summary of the activities performed by Barr Engineering Co., serving in the role of District Engineer, during November 2018.

General Services

- a. Reviewed the city of Minnetonka's Water Resources Management Plan and worked with Administrator Bleser and Counsel Welch to prepare review comments.
- b. Worked with Administrator Bleser to develop a task order to work in partnership with the city of Bloomington to enhance the District's Hydrologic and Hydraulic model to assess climate adaptation, flood mitigation options, and opportunities to address adverse impacts of increase precipitation as well as develop a potential prioritization process for the flood risk areas of the Purgatory Creek watershed within Bloomington.
- c. Attended a Duck Lake subwatershed assessment progress meeting on November 13th to discuss field observations, brainstorm BMP ideas, and strategize on the public outreach process for the project (including timeline).
- d. Coordinated with Administrator Bleser to start drafting a MCES grant reporting summary for the Chanhassen High School reuse project.
- e. Participated in a November 26th conference call with Permit Coordinator Jeffery and Counsel Welch focused on interpretation of how mill and overlay impacts the redevelopment provision in the stormwater rule.
- f. Prepared a presentation and participated in the November 14th permitting workshop.
- g. Participated in the November 7th regular Board of Managers meeting.
- h. Prepared Engineer's Report for engineering services performed during November 2018.
- i. Miscellaneous discussions and coordination with Administrator Bleser about lower Riley Creek cooperative agreement, revised Silver Lake subwatershed assessment, and upcoming Board meeting agenda.

Permitting Program

a. *Permit 2015-036: Saville West*: This project involves construction of a 5-lot single-family home subdivision in Minnetonka. The permit was conditionally approved on June 7, 2017;

To: Riley-Purgatory-Bluff Creek Watershed District Board of Managers and District Administrator

From: Barr Engineering Co.

Subject: Engineer's Report Summarizing November 2018 Activities for December 5, 2018, Board Meeting

Date: November 28, 2018

Page: 2

however, the conditions of approval have not yet been fulfilled. The applicant submitted a permit modification request on October 10, 2019 to replace the conditionally approved residential reuse systems with underground rock infiltration beds. The applicant was notified that the modification request was incomplete because of missing computations that matched the submitted plans. The revised submittal received on October 19th was considered complete. Completed additional reviews based on revised information submitted by the applicant on October 31st, November 15th, and November 21st. Prepared a permit review report for Board consideration at the December 5th regular meeting.

- b. Participated in a project coordination meeting on November 1st for the proposed Highway 101 project between Pioneer Trail and Flying Cloud Road. Attendees included staff from the city of Chanhassen, MnDOT, Carver County, engineering design consultant, and the Lower Minnesota River Watershed District. The discussion included project timeline, property acquisitions, slope failure concerns, budgets, and RPBCWD & LMRWD stormwater management and other permitting requirements. The city requested a separate meeting between the design engineers and watershed districts once the project reaches a 60% level of design.
- c. Participated in a project coordination meeting on November 2nd for the proposed reconstruction of Preserve Boulevard between Anderson Lakes Parkway and Prairie Center Drive in Eden Prairie. Attendees included staff from the city of Eden Prairie, SRF (engineering design consultant), and Permit Coordinator Jeffery. The project proposes to reconstruction Preserve Boulevard, construct a pumped outlet from Eden Lake, construct a new pond and use an existing stormwater ponds for stormwater management. While this project will trigger RPBCWD Rues B, C, D and J, the discussion focused on stormwater management (Rule J) and floodplain management criteria (Rule B).
- d. Participated in a project coordination meeting on November 21st for the proposed reconstruction of Duck Lake Road between Duck Lake Trail and Pavelka Drive in Eden Prairie. Attendees included staff from the city of Eden Prairie, Bolton & Menk (engineering design consultant), and Permit Coordinator Jeffery. The project proposes to reconstruct Duck Lake Road (including placing fill in Duck Lake to raise the roadway and provide space for a trail), replace the culvert under Duck Lake Road with a larger box culvert connecting the western basin to the main portion of Duck Lake, install a french drain to reduce the flood risk to six residences, and partner with the school district to construct an infiltration basin on school district property for stormwater management. The discussion focused on the stormwater management and floodplain management criteria of RPBCWD rules. Based on the preliminary information it appears the city might be requesting several variances for the project including compensatory storage, rate control, water body crossing no net increase in flood elevation, and abstraction n of site runoff.
- e. Performed erosion control inspections of active sites on November 15th, 16th, and 19th (see attached inspection report).
- f. Miscellaneous conversations with Permit Coordinator Jeffery about technical questions on permit requirements for potential development and redevelopment projects.

To: Riley-Purgatory-Bluff Creek Watershed District Board of Managers and District Administrator

From: Barr Engineering Co.

Subject: Engineer's Report Summarizing November 2018 Activities for December 5, 2018, Board Meeting

Date: November 28, 2018

Page: 3

Data Management/Sampling/Equipment Assistance

a. Prepared, uploaded to EQuIS and verified Met Council 2018 data.

- b. Uploaded into EQuIS and verified two lab reports.
- c. Continued correspondence with RMB laboratories regarding Barr identified discrepancies and uploaded and verified three subsequently revised reports.
- d. Prepared, uploaded to EQuIS and verified 2018 RPBCWD spent lime field analyzed data. Created export tables of all spent lime data for project team analysis.

Task Order 6: WOMP Station Monitoring

Purgatory Creek Monitoring Station at Pioneer Trail

a. Download and review data.

Purgatory Creek Monitoring Station at Valley View Rd

- a. Download and review data.
- b. Maintenance test replacement sampler controller.
- c. Storm event sampling set station /check on sample at site.

Task Order 13b: Lake Susan Watershed Treatment and Stormwater Reuse Enhancements Design and Construction Administration

- a. Performed construction administration tasks including construction oversight, preparation of construction observation notes, site photo review, and reviewed/processed Payment Application #3.
- b. Coordinated and participated in Pederson lead start-up/training on November 2, 2018, including site walk-through.
- c. Prepared project punch list and coordinated with Peterson Companies on punch list items completion and system winterization.
- d. Reviewed operations and maintenance manual and provided comments back to Peterson Companies (Peterson).
- e. During November Peterson completed most of the punch list item, prepared the O&M manual and delivered of hard copies/electronic files, delivered as-built drawings, and coordinated the irrigation system winterization and the removed the pond intake, thus fully winterizing the reuse system. Pederson indicated they intend to complete several other items during the week of November 26th, including installation of stainless steel strapping to secure backflow prevention valve to HDPE pipe in the creek, adding an additional strike plate for bottom door pin to be installed in treatment shelter floor at south door opening and providing shelter keys to city of Chanhassen
- f. Coordinated with the city of Chanhassen to have a lock installed on the lid of the water control structure to secure (City of Chanhassen).

From: Barr Engineering Co.

Subject: Engineer's Report Summarizing November 2018 Activities for December 5, 2018, Board Meeting

Date: November 28, 2018

Page: 4

- g. Remaining items to be completed during winter 2018/2019 or at spring start-up
 - 1. Prepare as-built drawings per PDFs provided by Peterson (Barr Engineering).
 - 2. Plant live plugs per the plans (Peterson)
 - Coordinate with Watertronics on programming changes needed over the winter (Peterson). Re-upload system program with implemented changes to match the functional description in Div. 4090000 Section 1.09 and the requests for the HMI screen read-outs (Peterson/Watertronics)
 - 4. Verify system functions according to the functional description in Div. 409000 after programming modifications with Watertronics (Peterson/Barr Engineering)
 - 5. Dial in VFD and float set points for the iron-enhanced sand filter system (Peterson/Barr Engineering)
 - 6. Re-start the system and train of City staff on operations (Peterson)



Reuse equipment inside the completed water treatment shelter

From: Barr Engineering Co.

Subject: Engineer's Report Summarizing November 2018 Activities for December 5, 2018, Board Meeting

Date: November 28, 2018

Page: 5



Completed iron-enhanced sand filter during start-up/testing

Task Order 14b: Lower Riley Creek Final Design

- a. Continued coordinating with the city of Eden Prairie on bridge plans to be included in the construction documents and buffer signage.
- b. Provided requested information to regulators (MnDNR and USACE) who are reviewing permit applications.
- Provided draft technical specifications for legal review

Task Order 19: Chanhassen High School Stormwater Reuse Design

- a. Worked with Peterson to finalize project punch list, which included general site clean-up, removal of erosion and sediment control, finishing final concrete work, adding additional pipe and secure caps for intake pipe storage, addition of grout at water level sensor base at outlet structure, replacing the alarm light, filling the hole in the CMU at the corner of the louvre opening on the shelter wall
- b. Reviewed and processed Payment Application #2
- c. Started developing the MCES grant reporting summary at the Administrators direction.
- d. Final payment has not been issued to Peterson Companies. Per Change Order 1, \$2,000 was held from payment until Spring 2019 when Peterson will assist the ISD112 with system start-up and will be applying fertilizer in the seeded turf area to help with establishment after frost out.

From: Barr Engineering Co.

Subject: Engineer's Report Summarizing November 2018 Activities for December 5, 2018, Board Meeting

Date: November 28, 2018

Page: 6

Task Order 21B: Bluff Creek Stabilization Project

a. Provided Notice of Award to Contractor

- b. Completed permit acquisition with the City and County for access of Audubon Road and work on City property.
- c. Worked with contractor to review insurance and performance and payment bonds.

Task Order 23: Scenic Heights School Forest Restoration

- a. After the first round of native seeding in October, the site is now stable for the winter. Work on managing invasive species will likely begin in April or May 2019, depending on spring weather.
- b. Andrew Hartmann, an Eagle Scout candidate, recently installed a newly created sign illustrated by Minnetonka High School art student Aimi Dickel in the school forest. The sign helps highlight a large box elder stump that was left standing on site to become a habitat element. The sign helps explain how rotting stumps like this one harbor a myriad of insects and other valuable ecological life.



Newly installed interpretive sign. 11/18/2018

Task Order 24: Preliminary Engineering Study for Silver Lake Water Quality Treatment Project

a. Barr staff updated the draft feasibility study to incorporate comments provide by District staff and provided to Administrator for final review.

From: Barr Engineering Co.

Subject: Engineer's Report Summarizing November 2018 Activities for December 5, 2018, Board Meeting

Date: November 28, 2018

Page: 7

Task Order 25: Duck Lake Water Quality Improvement Project

- a. Barr staff completed a walking field evaluation of the Duck Lake watershed on November 12th. Approximately 50 sites with potential for construction of water quality improvement practices were identified based on topography, soils, proximity to storm sewer, and other site characteristics.
- b. Barr staff held project meeting #2 at Barr offices with Administrator Bleser and Community Outreach Coordinator Jordan on November 13th to review the field evaluation results, formulate a public engagement process, and discuss how to engage the city of Eden Prairie in the project.
- c. Community Outreach Coordinator Jordan contacted the city of Eden Prairie and scheduled a coordination meeting between District staff, Barr staff, and city staff for December 5th at the District office.

To: RPBCWD Board of Managers

From: Dave Melmer

Subject: November 15, 16 and 19, 2018—Erosion Inspection

Date: November 28, 2018 **Project:** 23/27-0053.14 PRMT 9016

Barr staff has inspected construction sites in the Riley Purgatory Bluff Creek Watershed District for conformance to erosion and sediment control policies. Listed below are construction projects and the improvement needed for effective erosion control. The sites were inspected from November 16, 2018.

Site Inspections

Children's Learning Adventure - Private - Commercial/Industrial Northwest Coerner of Highway 5 and Galpin Avenue	2018-11-16
Chanhassen, Minnesota 55317 Site updates completed. Areas up to wetland signage was redone and infiltration basin redone. All bare areas covered and bio-rolls installed. Will monitor vegetation growth and establishment thru spring growing season-2019.	
Blossom Hill - Private - Residential 10841 Blossom Rd Eden Prairie, Minnesota 55347	2018-11-1
House construction at one site continuesall lots have been sold and have houses on them. BMP's look good. Additional silt fences installed at last house site. Slope to pond has been reworked and soils coveredditch checks installed.	
Saville West Subdivision - Private - Residential 5325 County Road 101 Minnetonka, Minnesota 55345	2018-11-19
Construction complete at 5320 Spring Ln. house site. Silt fence perimeter control in place. BMP's look good. Landscaping not complete -lot has been graded for sod or seeding. Silt fence installed on southwest and west side of development. Additional lot has silt fence perimeter control installed- no activity at this lot. Lots to south have been brushed/cleared. No change since October.	
Neutral Path Comm Belle Plaine to Mpls - Private - Commercial/Industrial Chaska, Chanhassen, Eden Prairie Chaska, Chanhassen, Minnesota 55317 Construction complete. Soils lightly covered. Will inspect next spring for vegetation growth and establishment.	2018-11-16
	Blossom Hill - Private - Residential 10841 Blossom Rd Eden Prairie, Minnesota 55347 House construction at one site continuesall lots have been sold and have houses on them. BMP's look good. Additional silt fences installed at last house site. Slope to pond has been reworked and soils coveredditch checks installed. Saville West Subdivision - Private - Residential 5325 County Road 101 Minnetonka, Minnesota 55345 Construction complete at 5320 Spring Ln. house site.Silt fence perimeter control in place. BMP's look good. Landscaping not complete -lot has been graded for sod or seeding. Silt fence installed on southwest and west side of development. Additional lot has silt fence perimeter control installed- no activity at this lot. Lots to south have been brushed/cleared. No change since October. Neutral Path Comm Belle Plaine to Mpls - Private - Commercial/Industrial Chaska, Chanhassen, Eden Prairie Chaska, Chanhassen, Minnesota 55317

To: RPBCWD Board of Managers

From: Dave Melmer

Subject: November 15, 16 and 19, 2018—Erosion Inspection

Date: November 28, 2018

Page: 2

2015-050 Arbor Glen Chanhassen - Private - Residential 9170 GREAT PLAINS BLVD Chanhassen, Minnesota 55317 Open CA(s): Street tracking Deadline: 11/17/2018

Perimeter control (silt fence) installed. Heavy equipment onsite and earthwork/grading complete. Roadway and detention pond installed. All slopes have been stabilized and covered. Rock entrances being installed at some locations. BMP's adequate. Construction at multiple sites underway. Quite a bit of tracking to street observed site representative was notified for street tracking. CA opened for this.

2015-053 RBSC Chanhassen LLC - Private - Commercial/Industrial 195 W. 79th Street Chanhassen. Minnesota 55317

No construction has begun. Site was being used as lay down yard for Hwy. 5 construction. Demobilization is complete. Catch basin protection still in place. Exposed soils have been covered and now vegetation is established. Site owner was notified about getting catch basin protection removed.

2015-055 Hampton Inn Eden Prairie - Private - Commercial/Industrial 11825 Technology Drive Eden Prairie, Minnesota 55344

Site construction has begun. Building demolition complete. BMP's in place.

2016-017 SWLRT - Government - Other

Varies Eden Prairie, Minnesota 55344

SWLRT work has begun at Emerson site. BMP's installed.

2016-019 Powers Ridge Lot 2 - Private - Commercial/Industrial 1361 Lake Dr. West Chanhassen, Minnesota 55317

No construction has begun to date.

2016-020 Prairie View Enclave - Private - Commercial/Industrial 12701 Pioneer Trail Eden Prairie, Minnesota 55347 55317

No activity observed to date.

2016-026 Foxwood Development - Private - Residential 9150 and 9250 Great Plains Blvd Chanhassen, Minnesota

Multiple house construction continues-BMP's look good-silt fences and rock entrances installed/ good perimeter control. Silt fences have been installed on unsold lots. Catch basin protection has been removed for winter. Final road asphalt top coat has been laid. Bare soils onsite have been spray-tac'd. Additional silt fences have been installed across site. Tracking to streets site wide. Site representative was notified. Sites entrances where construction is occurring could use a rock refresh. Site conditions overall are good. (November - 2018)

2018-11-19

2018-11-16

2018-11-15

2018-11-15

2018-11-19

2018-11-15

2018-11-16

RPBCWD Board of Managers To:

From: Dave Melmer

Subject: November 15, 16 and 19, 2018—Erosion Inspection

Date: Page: November 28, 2018

3

2016-028	Summit Place Apartments Drainage Improvements - Private - Residential 8501 Flying Cloud Drive Eden Prairie, Minnesota 55347 No construction activity observed to date.	2018-11-15
2016-030	IDI Distribution Building Expansion - Private - Commercial/Industrial 8303 Audubon Road Chanhassen, Minnesota 55317 Construction complete. All temporary BMP's have been removed. Site is stable. This will be last field inspection for this permit.	2018-11-19
2016-032	CSAH 61 Improvements - Government - Linear N/A Eden Prairie, Minnesota 55347	2018-11-15
	Construction continues. Slopes are covered with matting or have been spray tac'd. Area near creek crossing is completed BMP's look good. Construction west of Lions tap continues to Eden Prairie RoadBMP's look good.	
2016-033	Anderson Lakes-Purgatory Trail - Government - Other Anderson Lakes PKWY and Purgatory Creek Eden Prairie, Minnesota 55347 No construction observed to date.	2018-11-15
2016-041	Chanhassen West Water Treatment Plant - Government - Other 2070 Lake Harrison Road Chanhassen, Minnesota 55317 Silt fences installed on site. Construction complete. Landscaping and	2018-11-19
	seeding completeall soil covered with matting. BMP's look good. Entrance installed and pavedroadway complete. Vegetation has sprouted and growingsome bare areassite is stable. Playground installation on north side complete.	
2016-042	18663 St. Mellion PlaceEden Prairie (Bear Path) - Existing Single Family 18663 St. Mellion Place Eden Prairie, Minnesota 55347	2018-11-15
	Construction complete. Final grading underway. BMP's are good silt fence replaced with bio-logs. Additional biorolls are being installed until irrigation and sod installation in the spring.	
2016-045	MCES Blue Lake Interceptor Rehab - Government - Linear See attached multiple , Minnesota 55354	2018-11-19
	Construction complete. All temporary BMP's have been removed. Site is stable. This will be last field inspection for this permit., Construction complete. All temporary BMP's have been removed. Site is stable. This will be last field inspection for this permit.	
2016-045	MCES Blue Lake Interceptor Rehab - Government - Linear See attached multiple , Minnesota 55354	2018-11-19
	Construction complete. All temporary BMP's have been removed. Site is stable. This will be last field inspection for this permit.,	

To: RPBCWD Board of Managers

From: Dave Melmer

Subject: November 15, 16 and 19, 2018—Erosion Inspection

Date: November 28, 2018

Page: 4

Construction complete. All temporary BMP's have been removed. Site is stable. This will be last field inspection for this permit.

2017-001 Kopesky 2nd Addition - Private - Residential 18340 82nd St Eden Prairie, Minnesota 55347

Site grading complete. Perimeter control installed. Bare soils onsite have been recently covered with straw. Biorolls need to be replaced in some ares-post straw application. BMP's are good. Infiltration

basins completed. Basin protection is good. Minor street tracking observed.

2017-003 18761 Heathcote Dr Building Addition - Existing Single-Family 18761 Heathcote Dr Wayzata, Minnesota 55391

2018-11-19

2018-11-16

House construction complete. Pool installation complete. Landscaping complete--sod and shrubs installed. Temporary BMP's have not been removed bio-logs. September 2018. Spoke with homeowners will remove biorolls. Site is stable. This will be last field

inspection for this permit.

2017-007 Cedarcrest Stables - Private - Residential 16870 CEDARCREST DR Eden Prairie. Minnesota 55347

2018-11-15

No activity observed to date.

2017-011 Galpin Blvd Watermain Improvements - Government - Linear Galpin Blvd & Lake Harrison Road Chanhassen, Minnesota

2018-11-19

Construction complete. All temporary BMP's have been removed. Site is stable. This will be last field inspection for this permit.

2017-022 Chanhassen High School Stormwater Reuse - Government -

2018-11-16

220 Lyman Blyd Chan

220 Lyman Blvd Chanhassen, Minnesota 55317

Construction complete. BMP's in place. Soils covered and seeded. Will inspect next spring for vegetation growth and establishment. Site photos taken.

2017-023 Eden Prairie Assembly of God - Private - Commercial/Industrial 16591 Duck Lake Trail Eden Prairie, Minnesota 55347

2018-11-19

Construction complete. Perimeter control silt fence still installed. BMP's look good. Site grading is complete. Areas appear to have been sprayed. Will inspect next spring for vegetation growth and establishment.

2017-024 Prairie Bluffs Senior Living - Private - Residential 10280 Hennepin Town Rd Eden Prairie, Minnesota 55347

2018-11-15

Construction continues. Perimeter silt fence installed and bio-logs --catch basin protection in place. BMP's look good. Minor tracking to street--site representative was contacted and stated that the street is To: **RPBCWD Board of Managers**

From: Dave Melmer

Subject: November 15, 16 and 19, 2018—Erosion Inspection

Date: November 28, 2018

Page: 5

> swept regularly. Site entrances are adequate--could use a rock entrance "refresh".

6135 Ridge Road 6135 - Existing Single-Family Ridge Road

2017-026

Shorewood, Minnesota 55331

2018-11-19

Rock entrance is good. Silt fence maintenance has been completed. Bare soils on upper half of slope have been covered with straw matting. Will have to inspect for vegetation growth and establishment in spring. Southwest corner has rock retaining landscaping

completed.

2017-027 7500 Chanhassen Road - Existing Single-Family 7500 CHANHASSEN RD Chanhassen, Minnesota 55317 2018-11-19

Construction complete. Site has been graded for landscaping and is now completed. Sod installed. Silt fences removed and 20 ft. of biologs still in place-- home owner will remove in spring. Site is stable.

This will be last field inspection for this permit.

2017-029 Tweet Pediatric Dentistry - Private - Commercial/Industrial 7845 Century Blvd. Chanhassen, Minnesota 55317

2018-11-16

Construction complete . BMP's are installed and good. Catch basin protection installed in this area. Infiltration areas installed. Parking lot grading and curb/gutter installation complete. Infiltration pond has bio-logs staked in to control silt. Vegetation is growing. Will inspect next spring for vegetation growth and establishment.

2017-030

Elevate - Private - Commercial/Industrial 12900 Technology Drive Eden Prairie, Minnesota 55344 2018-11-15

Construction continues. Perimeter control installed. Catch basin protection installed. Some catch basins have bladders installed and drainage will be directed to other basins. BMP's look good. Site is well maintained.

2017-031

Lion's Tap - Private - Commercial/Industrial 16180 Flying Cloud Drive Eden Prairie, Minnesota 55344 2018-11-15

No activity observed to date.

2017-032 11193 Bluestem Lane - Government - Other 11193 Bluestem Lane Eden Prairie, Minnesota 55347 2018-11-15

Construction complete. All exposed soils on slope are covered and stabilized--vegetation growing--areas where seed did not sprout are observed-- matting is keeping soils stable. Bio-logs installed at toe of slope. Site is in good condition. Will monitor thru spring-2019. Site representative contacted concerning bare areas. Bio-logs can be

removed.

To: **RPBCWD Board of Managers** From: Dave Melmer Subject: November 15, 16 and 19, 2018—Erosion Inspection Date: November 28, 2018 Page: 2017-034 Park Road Overlay Chanhassen - Government - Linear 2018-11-19 Park Road Chanhassen, Minnesota 554317 Construction complete. All temporary BMP's have been removed. This will be last field inspection for this permit. 2017-037 The Venue - Private - Commercial/Industrial 2018-11-19 525 W 78th St Chanhassen, Minnesota 55317 Security fence installed. BMP's installed. Demolition of existing buildings complete. Construction continues. Additional BMP's installed--catch basin protection in new construction. Lower parking area complete. 2017-038 West Park - Private - Residential 2018-11-16 760& 781 Lake Susan Drive 8601 Great Plains Blvd Chanhassen, Minnesota 55317 Open CA(s): Street tracking on south end of project site. Deadline: 12/16/2018 Construction continues. Street installation on north and south side completed. Rock entrance installed on south side and to individual house sites. Perimeter control installed. Catch basin protection installed. BMP's look good. Additional silt fences have been installed. Bare soils that are nit being worked have been stabilized. Heavy tracking observed on street on south end of project site. Landscaping at some sites underway or completed. BMP's look good. (November -2018) Site representative was notified for tracking. 2017-039 Mission Hill Senior Living - Private - Residential 2018-11-16 8600 Grate Plains Boulevard Chanhassen, Minnesota 55317 Construction underway. BMP's installed look good. Site perimeter control installed. Catch basin protection installed. Site is in good shape. South swale has been stabilized. Roadway installed. Grading onsite during inspection --site wide. Minor tracking to street. 2017-047 Fawn Hill - Private - Residential 2018-11-19 7240 Galpin Road Chanhassen, Minnesota 55317

Earthwork completed/roadway installed. Perimeter silt fence installed and additional silt fences installed where needed. Exposed soils blown with straw and hydroseeded-vegetation has sprouted and is growing. BMP's to date look good- (November -2018) West pond overflow installed. Homesite lot signage installed-- house construction on first site has started-rock entrance installed. Minor tracking to street.

2017-052 Old Excelsior Senior Living - Private - Residential 17705 Hutchins Drive Minnetonka, Minnesota 55345

2018-11-19

Construction continues. Perimeter control installed. BMP's in place. Tracking to street observed. Street is swept regularly. Site landscape grading underway. (November -2018)

To: RPBCWD Board of Managers

From: Dave Melmer

Subject: November 15, 16 and 19, 2018—Erosion Inspection

Date: November 28, 2018

Page: 7

2017-053	Mastercraft - Private - Commercial/Industrial 17717 State Hwy 7 Minnetonka, Minnesota 55345	2018-11-19
	Construction complete. All temporary BMP's have been removed. Site is stable. This will be last field inspection for this permit.	
2017-055	Scenic Heights Elementary 2018 Addns - Government - Other 5650 Scenic Heights Drive Minnetonka, Minnesota 55345	2018-11-19
	Construction complete. All temporary BMP's have been removed with exception of catch basin protection on north side of project site. Site clean up underway.	
2017-063	Clear Springs Elementary 2018 Gymnasium Addition - Government - Other 5621 County Road #101 Minnetonka, Minnesota 55345 Construction continues . BMP's installed. Site is well contained. Site grading underway. Stock pile of dirt onsite not protected-may be spread soon. (November -2018)	2018-11-19
2017-064	Scenic Heights Elementary School Forest Restoration - Government - Other 5650 Scenic Heights Drive Minnetonka, Minnesota 55345 Site has been selectively cleared. Inflow area modified and BMP's installed. Restoration continues.	2018-11-19
2017-069	Scheels Redevelopment - Private - Commercial/Industrial 8301 Flying Cloud Dr. Eden Prairie, Minnesota 55347 BMP's installed. Demolition of building continues. Site earthwork and building construction has begun.	2018-11-15
2017-072	O'Reilly Auto Parts Eden Prairie - Private - Commercial/Industrial 8868 AZTEC DRIVE Eden Prairie, Minnesota 55347 No construction activity observed to date.	2018-11-15
2017-073	Preserve Village - Private - Residential 9625 Anderson Lakes Pkwy Eden Prairie, Minnesota 55344	2018-11-15
	Construction continues. Security fence installed. BMP's installed. Catch basin protection is adequate. Minor tracking to street. Site is well contained for runoff protection. Additional areas of bare soils observedappear to have been recently workedjust not covered to date. Infiltration basin construction underway.	
2018-001	Panera - Private - Commercial/Industrial 531 W. 79th Street Chanhassen, Minnesota 55317	2018-11-19
	Open CA(s): Filtration basin installed no bio rolls at toe of basin, no outlet protection at pipe location in basin site representative was notified. Deadline: 12/19/2018	

To: **RPBCWD Board of Managers**

From: Dave Melmer

Subject: November 15, 16 and 19, 2018—Erosion Inspection

Date: November 28, 2018

Page: 8

> Security fence installed. Construction trailer onsite. Demolition complete. BMP's installed. Construction continues. Parking lot installed -site grading/black dirt installed in medians. Filtration basin installed-- no bio rolls at toe of basin, no outlet protection at pipe

location in basin-- site representative was notified.

2018-004 903 Lake Drive Chanhassen - Government - Other 903 Lake Drive Chanhassen, Minnesota 55317

2018-11-19

Construction continues. BMP's installed. Site is in good condition. All soils covered. Will inspect next spring through growing season.

2018-011 Maloney Shoreline Stabilization - Existing Single-Family 108 Pioneer Trail Chanhassen, Minnesota 55327 Unit

2018-11-16

No activity observed to date.

Soccer Field 11 at Miller Park - Government - Other 2018-013 8250 Shoreline Drive Eden Prairie, Minnesota 55344

2018-11-19

Construction complete. All temporary BMP's have been removed. Site is stable. This will be last field inspection for this permit.

2018-014 Eden Prairie Road Reconstruction - Government - Linear Eden Prairie, Minnesota 55344

2018-11-15

Construction activity observed at south end. BMP's installed. No additional work observed since last inspection. Road closed on north end. No activity observed to date.

2018-015 Starbucks Coffee House - Private - Commercial/Industrial 19285 Highway 7 19245 Highway 7 Shorewood, Minnesota

2018-11-19

Construction trailer and heavy equipment onsite. Demolition complete. BMP's installed. Curb and gutter work complete--back filling underway. Earth work and back filling to foundation underway. Minor tracking to street. Catch basin protection removed for winter.

SW corner of Powers and Lyman Boulevard Chanhassen

2018-016 Avienda - Private - Commercial/Industrial

2018-11-16

No activity observed to date.

2018-020 9770 Sky Lane - Existing Single-Family 9770 sky lane Eden Prairie, Minnesota 55347

2018-11-15

Construction continues. BMP's onsite are installed. Downstream catch basin protection installed- 2 basins downstream. Site grading underway/boulder wall installation completed. Silt fences installed and secured.

2018-021 9810 Sky Lane - Existing Single-Family

2018-11-15

9810 sky lane Eden Prairie, Minnesota 55347

To: **RPBCWD Board of Managers**

From: Dave Melmer

Subject: November 15, 16 and 19, 2018—Erosion Inspection

Date: November 28, 2018

Page: 9

> Construction continues. BMP's onsite are installed. Boulder retaining wall installation on west side underway. BMP's adequate. Minor

tracking to street observed.

2018-022 Sunrise Park Court Improvement - Government - Other 9401 Bloomington Ferry Road Bloomington, Minnesota

2018-11-15

Construction complete. Temporary BMP's still in place. Tennis court fencing installed. All soils covered and some vegetation growth observed. Parking lot work still in progress.

2018-024 Kittelson Pool - Existing Single-Family 2165 Wynsong Lane Chanhassen, Minnesota 55317

2018-11-19

Construction complete-pool installed. Silt fence installed. BMP's look. Grading complete/rock wall installed. Will inspect spring 2019 for

sod/seeding installation.

2018-027 MAMAC - Private - Commercial/Industrial 8189 Century Boulevard Chanhassen, Minnesota 55317

2018-11-16

Perimeter control silt fence installed. Temporary BMP's installed. Security fence installed. Earthwork/grading continues. BMP's

adequate.

2018-028 Oak Point Elementary School Parking Lot - Government - Other 13400 Staring Lake Parkway Eden Prairie, Minnesota

2018-11-15

No construction observed to date.

2018-033 Eden Prairie High School Trail and Railroad Crossing -

2018-11-19

Construction completed. Bare soils have been hydro-seeded. Some growth observed. BMP's installed. Will inspect next spring for vegetation growth.

Government - Other Eden Prairie, Minnesota 55344

2018-034

Basin 05-11-A Cleanout - Government - Other

2018-11-19

Corner of Sequioa and Ginger Eden Prairie, Minnesota 55344 Robert Ellis-site representative stated that this work will begin in

2019.

2018-038 Eden Prairie Senior Living - Private - Residential 8460 Franlo Rd Eden Prairie, Minnesota 55344

2018-11-15

Construction continues. Perimeter control installed. BMP's look good. Minor street tracking observed. Rock entrances have been

refreshed. Soils onsite are currently being worked.

2018-039 **Emerson Site Improvments - Private - Commercial/Industrial**

2018-11-15

12001 Technology Drive Eden Prairie, Minnesota 55344

RPBCWD Board of Managers To:

From: Dave Melmer

Subject: November 15, 16 and 19, 2018—Erosion Inspection

Date: Page: November 28, 2018

10

	Site activity observed. BMP's in place. Area where SWLRT enters site has activity and BMP's installed here too	
2018-040	Center Point Carver Line Receiver - Private - Commercial/Industrial	2018-11-19
	Construction complete. BMP's installed. Site has been gradedsoils have been covered with straw matting. Will inspect next spring for vegetation growth and establishment.	
2018-041	Abra Auto Body - Private - Commercial/Industrial 13075 Pioneer Trail Eden Prairie, Minnesota 55347	2018-11-15
	No activity observed to date.	
2018-043	Control Concepts - Private - Commercial/Industrial 8077 Century Boulevard Chanhassen, Minnesota 55317	2018-11-16
	No activity observed to date.	
2018-044	Smith Village - Private - Residential 16389 Glory Lane Eden Prairie, Minnesota 55347	2018-11-19
	No site activity observed to date.	
2018-047	Peterson Borrow Site - Private - Commercial/Industrial 15900 Flying Cloud Drive Eden Prairie, Minnesota 55347	2018-11-15
	No activity observed to date.	
2018-049	D'Alessandro Home - Existing Single-Family 18702 Heathcote Dr Deephaven, Minnesota 55391	2018-11-19
	Construction has continues. Perimeter control installed. Bio-logs installed. Silt fence missing on west/northwest side of site. Rock entrances need to be maintained. Minor tracking to street. Terry Jefferys was notifiedI have no contact information for site representative.	
2018-050	Eden Prairie Cemetery - Private - Commercial/Industrial 8810 Eden Prairie Road Eden Prairie, Minnesota 55347	2018-11-15
	Construction limits have been surveyed and staked. No other activity observed to date.	
2018-052	HCRRA Culvert Replacement - Government - Linear Hennepin County Wayzata and Deephaven, Minnesota	2018-11-19
	Construction complete. BMP's installed. Will inspect next spring for vegetation growth and establishment.	
2018-053	Roberts Residence - Existing Single-Family 5925 Ridge Road Shorewood, Minnesota 55331	2018-11-19

RPBCWD Board of Managers To:

From: Dave Melmer

November 15, 16 and 19, 2018—Erosion Inspection Subject:

Date: Page: November 28, 2018

11

	Trees and brush have been cleared. BMP's installed. Earthwork underway.	
2018-055	Park Trail Improvement Project - Government - Other 1700 W. 98th Street Bloomington, Minnesota 55431	2018-11-15
	Trail work has started on NW section. BMP's in place.	
2018-056	Bluff Creek Restoration - Government - Other Liberty on Bluff Creek, Outlot B Audubon Road Chanhassen	2018-11-16
	No activity observed to date.	
2018-058	Walker Home - Existing Single-Family 9108 Stephens Pointe Eden Prairie, Minnesota 55347	2018-11-16
	Site has been cleared. House limits staked. No BMP's installed to date and excavation is scheduled soon. Terry Jefferys was notified as I do not have any contact information for site representative.	
2018-059	Mason Point Landscaping - Existing Single-Family 15363 Mason Pointe Eden Prairie, Minnesota 55347	2018-11-15
	No construction observed to date.	
2018-060	Loichinger Residence - Existing Single-Family 16396 Stratus Court Eden Prairie, Minnesota 55347	2018-11-15
	Construction well underway. Perimeter silt fence installed. Biorolls installed at street side.	
2018-061	McCoy Lake Inlet Sediment Removal - Government - Other Mitchell Road and Cumberland Road Eden Prairie, Minnesota 55347 No construction observed to date.	2018-11-15
2018-062	Lower Riley Creek Stabilization Project - Government - Other Ridge on Riley Creek, Outlot A Eden Prairie, Minnesota 55347	2018-11-15
	No activity observed to date.	
2018-063	Lake Susan Trail Rehab 2018 - Government - Other 903 Lake Drive East Chanhassen, Minnesota 55317	2018-11-16
	Construction complete. BMP's in place-bio-rolls. Soils covered and seeded. Will inspect next spring for vegetation growth and establishment.	
2018-064	Balaen Home - Existing Single-Family 18366 82nd St W Eden Prairie, Minnesota 55347	2018-11-16
	Foundation installed. Perimeter control installed. Rock entrance installed. BMP's look good. Minor tracking to street observed.	

To: RPBCWD Board of Managers

From: Dave Melmer

Subject: November 15, 16 and 19, 2018—Erosion Inspection

Date: November 28, 2018

Page: 12

Please contact me at 952.832-2687 or dmelmer@barr.com if you have questions on the projects listed above or any additional items that need to be addressed for the erosion control inspections.

November 14, 2018

President Dick Ward and Board of Managers Riley-Purgatory-Bluff Creek Watershed District 14500 Martin Drive Suite 1500 Eden Prairie, MN 55344

Re: Scenic Heights Elementary School Forest Restoration Project – Pay Application #4 Barr Project # 23/27-0053.14-023

Dear President Ward and Board of Managers:

Enclosed is the Application for Payment #4 from Landbridge Ecological (formally Wetland Habitats Restorations) for work completed through 10/24/18, on the above-referenced project. Upon your review and approval, please sign three copies and return one copy to me, one copy to the contractor and retain the remaining copy for your files.

Major items of work covered by this pay application include seeding of 1.3 AC of short grass prairie with cover crop, the installation of straw mulch in the seeded area, and the last remaining management visit for 2018.

Barr Engineering has reviewed the application, and is recommending payment in the amount of \$5,926.50. Payments shall be made directly to Landbridge Ecological at 670 Vandalia Street, St. Paul, MN 55114.

Please call me at 952-832-2649 if you have any questions or concerns about the application for payment, or about any other related matters.

Sincerely,

Matthew Kumka, PLA Barr Engineering Co.

c: Claire Bleser, RPBCWD

Elissa Thompson, Landbridge Ecological

Enclosure #1 – Application for Payment – Progress Payment 4

Scenic Heights School Forest Restoration Project Progress Payment Number 4

 2.0 Total Co 3.0 Total Co 4.0 Amount 5.0 Amount 6.0 Total An 7.0 Retainag 8.0 Amount Note 1: At rate of 10	mpleted Through This Period mpleted Previous Period mpleted This Period Retained, Previous Period Retained, This Period (See Note nount Retained e Released Through This Period Due This Period 9% until Completed to Date equatract Price \$199,225.00	:	\$7,500.00 \$5,365.00 \$658.50 \$6,023.50 sice and a rate of 0%	\$6,585.00 \$0.00 \$5,926.50 thereafter.
SUBMITTED BY:				
Name:	Elissa Thompson	Date: 11/14/2018		
Title:	Project Manager			
Contractor:	Landbridge Ecological			
Signature:	Clissa Thompson			
RECOMMENDED I	BY:			
Name:	Matt Kumka	Date: 11/14/2018		
Title:	Project Manager			
Engineer:	Barr Engineering Co.			
Signature:	efst fil	-		
APPROVED BY:				
Name:	Dick Ward	Date:		
Title:	President			
Owner:	Riley-Purgatory-Bluff Creek	Watershed District	_	
Signature:			<u> </u>	

			FSTIMATED	BID - LANDR		_	(2) Total Comple	ted Through		eted Through	(4) Total Completed Through				
				5.5 25		This Period	1	This Period		This Period			This Period		
Iter		UNIT	QUANTITY	UNIT COST	EXTENSION	Quantity	Amount	Quantity	Amount	Quantity	Amount	Quantity	Amount		
1.06.	Mobilization/Demobilization	L.S.	1	\$15,500.00	\$15,500.00	0	\$0.00	0	\$0.00	0	\$0.00	0	\$0.00		
1.06	Erosion Control Construction Entrance	Each	1	\$2,500.00	\$2,500.00	0	\$0.00	0	\$0.00	0	\$0.00	0	\$0.00		
1.06.	Desirable Plant Marking for Protection	L.S.	1	\$1,750.00	\$1,750.00	1	\$1,750.00	0	\$0.00	0	\$0.00	0	\$0.00		
1.06	Clear and Grub Woody Invasive Plant Removal (Trees under 8")	AC	7	\$4,500.00	\$31,500.00	6	\$27,000.00	1	\$4,500.00	0	\$0.00	0	\$0.00		
1.06	Clear and Grub Woody Invasive Plant Removal (Trees over 8")	Each	40	\$450.00	\$18,000.00	33	\$14,850.00	7	\$3,150.00	0	\$0.00	0	\$0.00		
1.06	Remove and Dispose of Adopt-A-Plots Signs	Each	30	\$85.00	\$2,550.00	30	\$2,550.00	0	\$0.00	0	\$0.00	0	\$0.00		
1.06	Heavy Duty Silt Fence	L.F.	85	\$15.50	\$1,317.50	0	\$0.00	0	\$0.00	0	\$0.00	0	\$0.00		
1.06	Erosion Control Blanket	S.Y.	125	\$5.50	\$687.50	0	\$0.00	125	\$687.50	0	\$0.00	0	\$0.00		
1.06	Remove and Salvage Topsoil (P)	C.Y.	80	\$45.00	\$3,600.00	0	\$0.00	80	\$3,600.00	0	\$0.00	0	\$0.00		
1.06	Grading	L.S.	1	\$5,900.00	\$5,900.00	0	\$0.00	1	\$5,900.00	0	\$0.00	0	\$0.00		
1.06	M Rock Riffle	Each	3	\$3,500.00	\$10,500.00	0	\$0.00	3	\$10,500.00	0	\$0.00	0	\$0.00		
1.06	Woodland Seed Mix with Cover Crop (Custom Mix)	AC	4.7	\$2,200.00	\$10,340.00	0	\$0.00	0	\$0.00	0	\$0.00	0	\$0.00		
1.06	Prairie Seed Mix with Cover Crop (MnDOT 35-221)	AC	1.3	\$1,950.00	\$2,535.00	0	\$0.00	0	\$0.00	0	\$0.00	1.3	\$2,535.00		
1.06	Woodland Edge Seed Mix with Cover Crop (MnDOT 36-711)	AC	1.2	\$1,850.00	\$2,220.00	0	\$0.00	0	\$0.00	0	\$0.00	0	\$0.00		
1.06	Wet Meadow Seed Mix with Cover Crop (MnDOT 34-261)	AC	0.5	\$3,500.00	\$1,750.00	0	\$0.00	0.3	\$1,050.00	0	\$0.00	0	\$0.00		
1.06	Live Stake (Furnish and Install)	Each	148	\$15.50	\$2,294.00	0	\$0.00	0	\$0.00	0	\$0.00	0	\$0.00		
1.06	#10 Cont. Tree (Furnish and Install)	Each	30	\$350.00	\$10,500.00	0	\$0.00	0	\$0.00	0	\$0.00	0	\$0.00		
1.06	Shrub, Bare Root (Furnish and Install)	Each	182	\$25.50	\$4,641.00	0	\$0.00	101	\$2,575.50	0	\$0.00	0	\$0.00		
1.06	Herbaceous Plug (Furnish, Install by others)	Each	2520	\$1.50	\$3,780.00	0	\$0.00	0	\$0.00	0	\$0.00	0	\$0.00		
1.06	Straw Mulch	AC	7.7	\$1,550.00	\$11,935.00	0	\$0.00	0	\$0.00	0	\$0.00	1	\$1,550.00		
1.06	Shredded Hardwood Mulch	C.Y.	45	\$65.00	\$2,925.00	0	\$0.00	0	\$0.00	0	\$0.00	0	\$0.00		
1.06	W Herbaceous Management Site Visit 2018	Each	7	\$2,500.00	\$17,500.00	0	\$0.00	3	\$7,500.00	3	\$7,500.00	1	\$2,500.00		
1.06	Herbaceous Management Site Visit 2019	Each	7	\$2,500.00	\$17,500.00	0	\$0.00	0	\$0.00	0	\$0.00	0	\$0.00		
1.06	Herbaceous Management Site Visit 2020	Each	7	\$2,500.00	\$17,500.00	0	\$0.00	0	\$0.00	0	\$0.00	0	\$0.00		
	CONSTRUCTION SUBTOTAL				\$199,225.00		\$46,150.00		\$39,463.00		\$7,500.00		\$6,585.00		



670 Vandalia Street | Saint Paul, MN 55114 612.503.4420 | www.landbridge.eco | info@landbridge.eco

BILL TO Riley Purgatory Bluff Creek WD 18681 Lake Dr. E.
Chanhassen, MN 55317

PROJECT 17-054 Scenic Heights Restoration

DATE 10/24/18 **TERMS** Net 30

DESCRIPTION	QTY	RATE	AMOUNT
Prairie Seed Mix with Cover Crop (MnDOT 35-221) (AC)	1.3	1,950.00	2,535.00
Straw Mulch (AC)	1	1,550.00	1,550.00
Herbaceous Management Site Visit 2018 (EA)	1	2,500.00	2,500.00

TOTAL \$6,585.00

\$0.00

PAYMENTS / CREDITS

BALANCE DUE \$6,585.00



November 14, 2018

President Dick Ward and Board of Managers Riley-Purgatory-Bluff Creek Watershed District 18681 Lake Dr E, Chanhassen, MN 55317

Re: Lake Susan Park Pond Watershed Treatment and Stormwater Reuse Project – Pay Application #3
Barr Project # 23/27-0053.14-013B

Dear President Ward and Board of Managers:

Enclosed is the Application for Payment #3 from Peterson Companies for work completed through 10/31/2018, on the above-referenced project. Upon your review and approval, please sign three copies and return one copy to me, one copy to the contractor and retain the remaining copy for your files.

Major items of work covered by this pay application include:

- Site restoration, including placement of erosion control blankets, mulch, and seed mix,
- Landscape edging around the treatment shelter,
- PVC underdrain for the iron enhanced sand filter (IESF),
- Remaining piping, including IESF cleanouts and the water level control structure,
- IESF flow distribution structure,
- HDPE piping with cut openings at the surface of the IESF,
- Water treatment system skids,
- Pond intake with self-backwashing screen and associated piping,
- Irrigation box connection,
- Electrical and controls,
- Pumps and appurtenances,
- Stilling well for pond water level monitoring, and
- Miscellaneous pipe and appurtenances.

Barr Engineering has reviewed the application, and is recommending payment in the amount of \$252,931.91. Payments shall be made directly to Peterson Companies.

Please call me at 952-832-2755 if you have any questions or concerns about the application for payment, or about any other related matters.

Sincerely,

Scott Sobiech, P.E.

Barr Engineering Co.

Statt Sobrect

c: Claire Bleser, RPBCWD

Andrew Marchant, Peterson Companies

Enclosure #1 – Application for Payment – Progress Payment 3

Lake Susan Park Pond Watershed Treatment and Stormwater Reuse Project Progress Payment Number 3

1.0	Total Completed Through This Period \$459.96	66.53
2.0	Total Completed Previous Period	\$205,628.79
3.0	Total Completed This Period	\$254,337.74
4.0	Amount Retained, Previous Period	\$10,281.44
5.0	Amount Retained, This Period (See Note 1)	\$1,405.83
6.0	Total Amount Retained	\$11,687.27
7.0	Retainage Released Through This Period:	\$0.00
8.0	Amount Due This Period	\$252,931.91
		\$\(\frac{\pi 232,931.91}{2}\)
Note 1: A	t rate of 5% until Completed to Date equals 50% of current Conf	root Price Pateins as after 500/ of annual C
		ract Filee. Retainage after 50% of current Contract
	etermined by Engineer based on character and progress of work.	
Note 2: Ci	urrent Contract Price \$467,460.69	
SUBMITT	ED BY:	
Name:	Andrew Marchant Date: 19-10	ovember, Zoig
Title	Duniant Manager	

SUBMITTED BY:			
Name:	Andrew Marchant	Date:	19- Novembers, 2018
Title:	Project Manager		
Contractor:	Peterson Companies		
Signature:	AND.		
RECOMMENDED BY	<i>7</i> :		
Name:	Scott Sobiech	Date:	11/19/2018
Title:	District Engineer		·
Engineer:	Barr Engineering Company		
Signature:	Stot Labras	5	
APPROVED BY:			
Name:	Dick Ward	Date:	
Title:	President		
Owner:	Riley Purgatory Bluff Creek W	atershed D	istrict
Signature:		-	

Lake Susan Park Pond Watershed Treatment and Stormwater Reuse Project Riley Purgatory Bluff Creek Watershed District Summary of Work Completed through 10/31/2018 for Progress Payment Number 3

						Γ	Γ	Τ	Τ	Τ		T	T	1					Τ	T	T	T	7	7	_		Γ		Γ	Γ		Γ	Γ	Τ	Τ	Τ	Τ	
			ΑF	ΑE	ð	ð	å	\$		1		<	٤ .	<	C	4	S	Ž	٦	1	7	5	Ž	Z	_	X		Ī	Ξ	G	٦	П	c	C	α	>	1	Ī
		CONSTRUCTION SUBTOTAL	Miscellaneous Pipe and Appurtenances	Stiling Well	Pumps and Appurtenances	Electric and Controls	Imigation Box Connection	Directional Drill	Intake/Backwash/Screen Flush Pipe Install	Water Treatment System	whater Freaument busing and Foundation	The Coping	Iron	High Density Polyethylene (HDPE) with Cut Openings and Angle	Flow Distribution Structure	Pea Rock	Clean Washed Sand	Iron Filings	Cleanouts, Cleanout Structure and Water Level Control Structure	Georgia	colonial character (r vo) Note-Fellorated ripe and riungs	Polyment Chloride (BVC) Non-Bodocotta Discourse ripe and riunige	Polyvinyl Chloride (BVC) Haderdrain Bedorated Biog and Evine	Site Restoration: Turf Reinforcement Mat (TRM)	Sile Restoration: Buffer Zone Signage	Site Restoration: Gray Trap Rock Mulch	Site Restoration: Plug Container Grass (Furnish and Install)	Site Restoration: 4" Black Powder Coated Landscape Edging	Site Restoration: Seed Mix	Common Excavation for Iron Enhanced Sand Filter	Riprap, MnDot Class III with Filter Materials	Erosion Control Blanket	Erosion Control Silt Fence	Clearing and Grubbing	Erosion Control Construction Entrance	Mobilization/Demobilization	I FIN DESCRIPTION	מבנים הבנים היים ביים ביים ביים ביים ביים ביים בי
			LS	ĿS	LS	LS	LS	LS	Ŀs	ıs	S	15	5	: {	5	ğ	Ton	Ton	LS	SY	Ş	5	: :	Ş	Each	ઇ	Each	두	Acre	СХ	Ton	SY	F	Acre	Each	ıs	ONIT	
			-	1	1	1	1	1	1	1		-3	240		1	62	470	24	_	790	150	240	200	48	6	1.2	354	42	6.0	615	40	2500	1400	0.2	1		QUANTITY	ESTIMATED
Subtotal		1,1	\$4.500.00	\$12,913,00	\$5,825.00	\$41,375.00	\$5,867.00	\$26,855.00	\$3,721.00	\$138,200.00	\$50,622.50	\$6,400.00	\$46.70	00,000,00	\$5 ADD OD	\$104.75	\$103.20	\$109.00	\$5,930.00	\$2.70	\$12.40	\$14.20	00.626	00.042¢	570.00	\$776.70	\$3.60	\$12.00	\$7,788.00	\$25.75	\$116.25	\$1.85	\$2.10	\$26,740.00	\$904.00	\$36,889.00	UNIT COST	BID - Peterso
\$467,490.69	\$457,490.69	\$467 400 CD	\$4 500 00	00 510 613	\$5.825.00	\$41,375.00	\$5,867.00	\$26,855.00	\$3,721.00	\$138,200.00	\$50,622.50	\$6,400.00	\$11,208.00	\$5,490,00	÷5,404,50	לה אפא בח	\$48.504.00	\$2,616,00	\$5,930.00	\$2,133.00	\$1,860.00	\$3,408.00	\$1,132.8U	00.0 011 ,15	21 440 00	77,770	\$1.274.40	\$648.00	\$7,009.20	\$15,836.25	\$4,650.00	\$4,625.00	\$2,940.00	\$5,348.00	\$904.00	\$36,889.00	EXTENSION	
					1	1	_	1	1	1	1	1	240	L.	, e	57	470	24	1	553	150	265	0		1.2	100	0 8	60	0.9	461.25	38.52	4287	1900	0.2	1	0.9	Quantity	(1) Total Comp Period
\$459,966.53	\$459,966.53	00,00c,#¢	\$4,500,00	220,000	\$5.8.25.00	\$41 375 no	\$5,867.00	\$26,855.00	\$3,721.00	\$138,200.00	\$50,622.50	\$6,400.00	\$11,208.00	\$5,490.00	\$6,494.50	\$10,000,000	\$48 504 00	\$2,616.00	\$5,930.00	\$1,493.10	\$1,860.00	\$3,763.00	\$0.00	\$0.00	*U.770¢	20.00	50.00	00.0025	\$7,009,20	\$11.877.19	\$4,477.95	\$7,930.95	\$3,990.00	\$5,348.00	\$904.00	\$33,200.10	Amount	(1) Total Completed Through This Period
		U	0 0	, ,	0 0	0		0	0	0	0	0.3	0	0	0	+/0	17.7	34				0	0	c	c			5 0	0	461 75	0			0.2	1	0.5	Quantity	(1) Total Completed for Pay Application #1
\$95,096.79	\$95,096.79	\$0.00	\$0.00	\$0.00	50.00	\$0.00	\$0.00	\$0.00	\$0.00	\$0.00	\$0.00	\$1,920.00	\$0.00	\$0.00	\$0.00	\$40,504.00	CAR TO 00	63 616 00	\$0.00	\$1,493,10	\$0.00	\$0.00	\$0.00	\$0.00	\$0.00	\$0.00	\$0.00	\$0.00	00.05 CT. / 10/17¢	\$11 877 10	\$0.00	\$0.00	un ueb E\$	\$5.348.00	200 000	\$18,444.50	Amount	
		0	0	ļ	0.5	2	<u></u>	4 6	٥	٥	1	0.3	0	0	62	c	0	,	2 4	0	0	0	0	0	0	0	, -			2 4	2 .	5 6	١	0 4	0	0	Quantity	(1) Total Completed for Pay Application #2
\$110,532.00	\$110,532.00	\$0.00	\$0.00	\$0.00	\$20,687.50	00.00	00.658,054	20.00	\$0.00	50.00	\$50.622.50	\$1,920,00	\$0.00	\$0.00	\$6,494.50	\$0.00	\$0.00	00.00	\$0.00	co oo	\$0.00	\$0.00	\$0.00	\$0.00	\$0.00	\$0.00	\$0.00	50.00	\$0.00	25,55,00	\$3.000 00.00	\$0.00	\$0.00	00.0¢	\$0.00	20.00	Amount	
		1	1	щ	0.5	1	٥			4	0 3	0 4	240	1	0	0	0					26	0	0	1.2	o	60			4.52					1:0		Ouantity	(1) Total Complete #3
\$254,337.74	\$254,337.74	\$4,500.00	\$12,913.00	\$5,825.00	\$20,687.50	\$5,867.00	\$0.00	\$3,/21.00	00.007'9ET¢	200.00	\$2,000.00	\$3 560 00	\$11 208 00	\$5,490.00	\$0.00	\$0.00	\$0.00	00.066/5\$	\$0.00	71,600.00	\$1,000,00	\$3,763,00	\$0.00	\$0.00	\$872.04	\$0.00	\$720.00	\$7,009.20	\$0.00	\$525.45	\$7,930.95	\$0.00	\$0.00	\$0.00	09.557,416	C14 755 C0	Amount	(1) Total Completed for Pay Application #3

To(OWNER): Riley Purgatory Bluff Creek WD 18681 Lake Drive East

1651 Lake Drive

Chanhassen, MN 55317-8583

Project: Lake Susan Park Pond SW Reuse

From: Peterson Companies, Inc. 8326 Wyoming Trail Chisago City, MN 55013

Chanhassen, MN 55317-4711

Via(Architect/: Engineer)

(651) 257-6864

For:

Contract sum	467,490.69
Completed to date	460,208.03
Retainage	23,010.43
Total earned less retainage	437,197.60
Previous billings	195,576.74
Current payment due	241,620.86
Sales tax	0.00
Total due	241,620.86

Application No: 3 Invoice No: 38217

Invoice Date: 10/24/2018

Terms: Net 30

Due Date: 11/23/2018

Period To: 10/31/2018

Project No: 18080F

Contract Date: 5/10/2018

Page 1

To(OWNER):	Riley Purgatory Bluff Creek WD 18681 Lake Drive East Chanhassen, MN 55317-4711	-	1651 Lake Drive	51 Lake Drive Invoice No: 38217 anhassen, MN 55317-8583 Invoice Date: 10/24/2018 Terms: Net 30		Invoice Date: 10/24/2018		Page 2	
From:	Peterson Companies, Inc. 8326 Wyoming Trail Chisago City, MN 55013 (651) 257-6864	Via(Architect/: Engineer)			Perioc Project	Date: 11/23/20 d To: 10/31/20 d No: 18080F Date: 5/10/2018	18		
For: AM									
		Total	Unit	Total	Completed	Current	Prior	Due This	
No.	<u>Description</u>	Quantity	Cost	Cost	<u>Units</u>	<u>Value</u>	<u>Value</u>	Request	
A	Mobilization/Demobilization	1	17,951.00	$17,95\overline{1.00}$	0.9	16,155.90	8,975.50	7,180.40	
Α	Mobilization/Demobilization	1	9,230.00	9,230.00	0.9	8,307.00	4,615.00	3,692.00	
Α	Mobilization/Demobilization	1	9,708.00	9,708.00	0.9	8,737.20	4,854.00	3,883.20	
	Erosion Control Construction Entrance	1 EA	904.00	904.00	1	904.00	904.00	0.00	
B C	Clearing and Grubbing	0.2 AC	26,740.00	5,348.00	0.2	5,348.00	5,348.00	0.00	
D	Erosion Control Silt Fence	1,400 LF	2.10	2,940.00	2,015	4,231.50	4,231.50	0.00	
E	Erosion Control Blanket	2,500 SY	1.85	4,625.00	4,287	7,930.95	0.00	7,930.95	
F	Riprap, MnDot Class III with Filter Materials	40 Ti	N 116.25	4,650.00	38.52	4,477.95	3,952.50	525.45	
G	Common Excavation for Iron Enhanced Sand Filter	615 C	Y 25.75	15,836.25	461.25	11,877.19	11,877.19	0.00	
Н	Site Restoration: Seed Mix	0.9 AC	7,788.00	7,009.20	0.9	7,009.20	0.00	7,009.20	
I	Site Restoration: 4" Black Powder Coated Landscape Edging	54 LF	12.00	648.00	60	720.00	0.00	720.00	
נ	Site Restoration: Plug Container Grass (Furnish and Install)	354 EA	3.60	1,274.40	0	0.00	0.00	0.00	
K	Site Restoration: Gray Trap Rock Mulch	1.2 C	726.70	872.04	1.2	872.04	0.00	872.04	
L	Site Restoration: Buffer Zone Signage	6 EA		1,440.00	0	0.00	0.00	0.00	
М	Site Restoration: Turf Reinforcement Mat (TRM)	48 S\		1,132.80	0	0.00	0.00	0.00	
N	Polyvinyl Chloride (PVC) Underdrain Perforated Pipe and Fitt	240 LF		3,408.00	265	3,763.00	0.00	3,763.00	
Ο	Polyvinyl Chloride (PVC) Non-Perforated Pipe and Fittings	150 LF		1,860.00	150	1,860.00	0.00	1,860.00	
Р	Geotextile	790 SY		2,133.00	553	1,493.10	1,493.10	0.00	
Q	Cleanouts, Cleanout Structure and Water Level Control Struct	1 LS	·	5,930.00	1	5,930.00	0.00	5,930.00	
R	Iron Filings	24 TN		2,616.00	24	2,616.00	2,616.00	0.00	
S	Clean Washed Sand	470 TI		48,504.00	470	48,504.00	48,504.00	0.00	
Т	Pea Rock	62 TN		6,494.50	62	6,494.50	6,494.50	0.00	
U	Flow Distribution Structure	1 LS		5,490.00	1	5,490.00	0.00	5,490.00	
V	High Density Polyethylene (HDPE) with Cut Openings and Angle	240 LF		11,208.00	240	11,208.00	0.00	11,208.00	
W	HDPE piping	1 LS	6,400.00	6,400.00	1	6,400.00	3,840.00	2,560.00	

To(OWNER): Riley Purgatory Bluff Creek WD

From: Peterson Companies, Inc.

(651) 257-6864

8326 Wyoming Trail

Chisago City, MN 55013

18681 Lake Drive East Chanhassen, MN 55317-4711

1

Chanhassen, MN 55317-8583

Project: Lake Susan Park Pond SW Reuse

1651 Lake Drive

Via(Architect/: Engineer) Application No: 3 Invoice No: 38217

Invoice Date: 10/24/2018 Terms: Net 30

Terms: Net 30
Due Date: 11/23/2018
Period To: 10/31/2018

Page 3

Project No: 18080F Contract Date: 5/10/2018

For:

ĺ		Total	Unit	Total	Completed	Current	Prior	Due This
No.	<u>Description</u>	Quantity	<u>Cost</u>	<u>Cost</u>	<u>Units</u>	<u>Value</u>	<u>Value</u>	Request
X	Water Treatment Building and	1 LS	50,622.50	50,622.50	1	50,622.50	50,622.50	0.00
i	Foundation							!
Υ	Water Treatment System	1 LS	138,200.00	138,200.00	1	138,200.00	0.00	138,200.00
Z	Intake/Backwash/Screen Flush Pipe	1 LS	3,721.00	3,721.00	1	3,721.00	0.00	3,721.00
i	Install		•	-		•		- !
AA	Directional Drill	1 LS	26,855.00	26,855.00	1	26,855.00	26,855.00	0.00
AB	Irrigation Box Connection	1 LS	5,867.00	5,867.00	1	5,867.00	0.00	5,867.00
AC	Electric and Controls	1 LS	41,375.00	41,375.00	1	41,375.00	20,687.50	20,687.50
AD	Pumps and Appurtenances	1 LS	5,825.00	5,825.00	1	5,825.00	0.00	5,825.00
AE	Stilling Well	1 LS	12,913.00	12,913.00	1	12,913.00	0.00	12,913.00
AF	Miscellaneous Pipe and	1 LS	4,500.00	4,500.00	1	4,500.00	0.00	4,500.00
i	Appurtenances		•	•		•		-
1								
1				467,490.69		460,208.03	205,870.29	254,337.74

18080F Lake Susan Empty

06:03 PM Axle 1: Total:

9/12/2018 16280 lb 16280 lb

06:25 AM Axle 1:

Total:

9/12/2018 25320 lb 25320 lb

18080F-10 10/

RipRap

November 19, 2018

President Dick Ward and Board of Managers Riley-Purgatory-Bluff Creek Watershed District 18681 Lake Dr E, Chanhassen, MN 55317

Re: Chanhassen High School Stormwater Reuse Project – Pay Application #2 Barr Project # 23/27-0053.14-019

Dear President Ward and Board of Managers:

Enclosed is the Application for Payment #2 from Peterson Companies for work completed through 10/31/2018, on the above-referenced project. Upon your review and approval, please sign three copies and return one copy to me, one copy to the contractor and retain the remaining copy for your files.

Major items of work covered by this pay application include:

- Mobilization/demobilization,
- CMU Water treatment shelter,
- Electrical and controls,
- Water treatment system and installation,
- Pump station and foundation,
- Reconfiguration of the existing irrigation box,
- Connection to the existing irrigation line,
- Piping and appurtenances,
- Stilling well installation, and
- Seeding and restoration (erosion control blanket)

Barr Engineering has reviewed the application, and is recommending payment in the amount of \$236,060.19. Payments shall be made directly to Peterson Companies.

Please call me at 952-832-2755 if you have any questions or concerns about the application for payment, or about any other related matters.

Sincerely,

Scott Sobiech, P.E. Barr Engineering Co.

c: Claire Bleser, RPBCWD Andrew Marchant, Peterson Companies

Enclosure #1 – Application for Payment – Progress Payment 2

Chanhassen High School Stormwater Reuse Project Progress Payment Number 2

 2.0 Total Co 3.0 Total Co 4.0 Amount 5.0 Amount 6.0 Total An 7.0 Retainag 8.0 Amount 	mpleted Through This Period mpleted Previous Period mpleted This Period Retained, Previous Period Retained, This Period nount Retained e Released Through This Period: Held this Period Until Spring 201 Due This Period	19 (See Not	\$279,825.75 e 1)	\$43,963.75 \$2,198.19 \$0.00 \$2,198.19 \$2,000.00	\$235,862.00 \$2,198.19 \$236,060.19
Note 1: Per Change	Order 1, \$2,000 held until comple	etion of sys	tem start-up in Spring	g 2019.	
Note 2: Current Con	tract Price \$279,685.80 (per Char	nge Order 1)		
SUBMITTED BY: Name: Title: Contractor:	Andrew Marchant Project Manager Peterson Companies	Date:	11. November	2018	
Signature:					
Signature.	Jan Mark				
RECOMMENDED E	BY:				
Name:	Scott Sobiech	Date:	11/20/2018		
Title:	District Engineer				
Engineer:	Barr Engineering Company				
Signature:	Swith About				
APPROVED BY:					
Name:	Dick Ward	Date:			
Title:	President			· · · · · · · · · · · · · · · · · · ·	
Owner:	Riley Purgatory Bluff Creek W	Vatershed D	istrict		
Signature:					

Chanhassen High School Stormwater Reuse Project Riley Purgatory Bluff Creek Watershed District Summary of Work Completed through 10/31/2018 for Progress Payment Number 2

			ESTIMATED	BID - Peterso	on Companies	(1) Total Completed Period	U	(1) Total Complete	d for Pay Application #1	(1) Total Completed	for Pay Application #2
Item	ITEM DESCRIPTION	UNIT	QUANTITY	UNIT COST	EXTENSION	Quantity	Amount	Quantity	Amount	Quantity	Amount
1 - A	Mobilization/Demobilization	LS	1	\$21,500.00	\$21,500.00	1	\$21,500.00	0.5	\$10,750.00	0.5	\$10,750
2 - A	Erosion Control Silt Fence	LF	320	\$2.10	\$672.00	0	\$0.00	0	\$0.00	0	\$0
3 - A	Sediment Control Log	LF	766	\$2.55	\$1,953.30	100	\$255.00	100	\$255.00	0	\$0
4 - A	Inlet protection	Each	5	\$133.00	\$665.00	1	\$133.00	1	\$133.00	0	\$0
5 - A	Woodchip Construction Entrance	Each	1	\$968.00	\$968.00	1	\$968.00	1	\$968.00	0	\$0
6 - A	Water Treatment Shelter - Wood Framed Building	LS	0	\$18,100.00	\$0.00	0	\$0.00	0	\$0.00	0	\$0
7 - A	Water Treatment Shelter Foundation	LS	1	\$21,644.00	\$21,644.00	1	\$21,644.00	1	\$21,644.00	0	\$0
8 - A	Water Treatment Shelter - Electrical Fixtures and Wiring	LS	1	\$3,740.00	\$3,740.00	1	\$3,740.00	0.5	\$1,870.00	0.5	\$1,870
9 - A	Water Treatment System	LS	1	\$66,300.00	\$66,300.00	1	\$66,300.00	0	\$0.00	1	\$66,300
10 - A	Pump Station & Foundation	LS	1	\$65,576.00	\$65,576.00	1	\$65,576.00	0	\$0.00	1	\$65,576
11 - A	24" CPEP Pipe	LF	45	\$30.75	\$1,383.75	84	\$2,583.00	0	\$0.00	84	\$2,583
12 - A	3" PVC Pipe	LF	115	\$22.00	\$2,530.00	110	\$2,420.00	0	\$0.00	110	\$2,420
13 - A	Connection to Existing Irrigation Line	LS	1	\$6,738.00	\$6,738.00	1	\$6,738.00	0	\$0.00	1	\$6,738
14 - A	Reconfiguration of Existing Irrigation Box	LS	1	\$6,700.00	\$6,700.00	1	\$6,700.00	0	\$0.00	1	\$6,700
15 - A	Stilling Well	Each	1	\$5,120.00	\$5,120.00	1	\$5,120.00	0	\$0.00	1	\$5,120
16 - A	Electrical & Controls	LS	1	\$37,570.00	\$37,570.00	1	\$37,570.00	0	\$0.00	1	\$37,570
17 - A	Irrigation Control Wires - Direct Bury	LF	1875	\$4.45	\$8,343.75	1875	\$8,343.75	1875	\$8,343.75	0	\$0
18 - A	Turf Seed	SY	1144	\$2.50	\$2,860.00	1144	\$2,860.00	0	\$0.00	1144	\$2,860
19 - A	Prairie Seed	SY	173	\$10.00	\$1,730.00	173	\$1,730.00	0	\$0.00	173	\$1,730
20 - A	Erosion Control Blanket	SY	520	\$3.15	\$1,638.00	1140	\$3,591.00	0	\$0.00	1140	\$3,591
	CONSTRUCTION SUBTOTAL				\$257,631.80		\$257,771.75		\$43,963.75		\$213,808
T-						_					
	Bid Alternates			_							
Bid	Western Transferrent Challen Community Management Init	1.5	4								
C	Water Treatment Shelter - Concrete Masonry Unit	LS	1	\$34,054.00	\$34,054.00	1	\$34,054.00	0	\$0.00	1	\$34,054
	•	1			. ,	-	. , ,		,	<u> </u>	,
CO-1	Change Order 1: Credit for Project Delays	LS	1	-\$12,000.00	-\$12,000.00	1	-\$12,000.00	0	\$0.00	1	-\$12,000
				Subtotal	\$279,685.80		\$279,825.75		\$43,963.75		\$235,862

Due to selection of Bid Alternate C (Water Treatment Shelter - Concrete Masonry Unit), Item 6-A removed from the project scope.

Peterson Companies, Inc. 8326 Wyoming Trail Chisago City, MN 55013 Phone: (651) 257-6864 Fax: (651) 257-3393

Letter of **PETERSON**Transmittal

TO: Barr Engineering

Jennifer Koehler Date: 10/30/18 Project # 18071F RE: Chanhassen HS Stormwater Reuse ATTN: Jennifer Koehler RE: Pay App 2 We are sending you the following: ⊠ Attached ☐ Under Separate Cover The following items: ☐ Submittals ☐ Prints ☐ Plans ☐ Requisitions \square Change Orders \square Samples Description Copies Date No. 10/30/2018 2 Pay Application 2 These are transmitted as indicated below: \square Approval as noted \boxtimes For Approval \square Approved for Construction \boxtimes For review and comment \square Returned for corrections \square For payment ☐ Return ☐ Corrected Prints ☐ For bids due: _____ Remarks: Signed: _____

To(OWNER): Riley Purgatory Bluff Creek WD 18681 Lake Drive East

From: Peterson Companies, Inc.

(651) 257-6864

8326 Wyoming Trail

Chisago City, MN 55013

Chanhassen, MN 55317-4711

Project: Chanhassen HS Stormwater Reuse 2200 Lyman Boulevard Chanhassen, MN 55317-4711 Application No: 2 Invoice No: 38218 Page 1

Invoice Not. 30210
Invoice Date: 10/24/2018
Terms: Net 30
Due Date: 11/23/2018

Period To: 10/31/2018 Project No: 18071F Contract Date: 5/9/2018

Via(Architect/: Engineer)

For:

Original Contract sum	291,685.80
Change Orders	-12,000.00
Contract sum	279,685.80
Completed to date	279,825.75
Retainage	13,991.29
Total earned less retainage	265,834.46
Previous billings	41,765.56
Current payment due	224,068.90
Sales tax	0.00
Total due	224,068.90

To(OWNER): Riley Purgatory Bluff Creek WD Project: Chanhassen HS Stormwater Reuse 18681 Lake Drive East 2200 Lyman Boulevard

Via(Architect/:

Engineer)

Chanhassen, MN 55317-4711

Due Date: 11/23/2018 Period To: 10/31/2018 Project No: 18071F

Invoice No: 38218

Invoice Date: 10/24/2018 Terms: Net 30

Application No: 2

Contract Date: 5/9/2018

Page 2

For:

Chanhassen, MN 55317-4711

From: Peterson Companies, Inc.

(651) 257-6864

8326 Wyoming Trail

Chisago City, MN 55013

AΜ

		Total	Unit	Total	Completed	Current	Prior	Due This
No.	<u>Description</u>	Quantity	<u>Cost</u>	<u>Cost</u>	<u>Units</u>	<u>Value</u>	<u>Value</u>	Request
1-A	Mobilization/Demobilization	2	1,206.00	2,412.00	2	2,412.00	1,206.00	1,206.00
1-A	Mobilization/Demobilization	1	19,088.00	19,088.00	1	19,088.00	9,544.00	9,544.00
2-A	Erosion Control Silt Fence	320 LF	2.10	672.00	0	0.00	0.00	0.00
3-A	Sediment Control Log	766 LF	2.55	1,953.30	100	255.00	255.00	0.00
4-A	Inlet protection	5 EA	133.00	665.00	1	133.00	133.00	0.00
5-A	Woodchip Construction Entrance	1 EA	968.00	968.00	1	968.00	968.00	0.00
7-A	Water Treatment Shelter Foundation	1 LS	21,644.00	21,644.00	1	21,644.00	21,644.00	0.00
8-A	Water Treatment Shelter - Electrical Fixtures and Wiring	1 LS	3,740.00	3,740.00	1	3,740.00	1,870.00	1,870.00
9-A	Water Treatment System	1 LS	66,300.00	66,300.00	1	66,300.00	0.00	66,300.00
10-A	Pump Station & Foundation	1 LS	65,576.00	65,576.00	1	65,576.00	0.00	65,576.00
11-A	24" CPEP Pipe	45 LF	30.75	1,383.75	84	2,583.00	0.00	2,583.00
12-A	3" PVC Pipe	115 LF	22.00	2,530.00	110	2,420.00	0.00	2,420.00
13-A	Connection to Existing Irrigation Line	1 LS	6,738.00	6,738.00	1	6,738.00	0.00	6,738.00
14-A	Reconfiguration of Existing Irrigation Box	1 LS	6,700.00	6,700.00	1	6,700.00	0.00	6,700.00
15-A	Stilling Well	1 EA	5,120.00	5,120.00	1	5,120.00	0.00	5,120.00
16-A	Electrical & Controls	1 LS	37,570.00	37,570.00	1	37,570.00	0.00	37,570.00
17-A	Irrigation Control Wires - Direct Bury	1,875 LF	4.45	8,343.75	1,875	8,343.75	8,343.75	0.00
18-A	Turf Seed	1,144 SY	2.50	2,860.00	1,144	2,860.00	0.00	2,860.00
19-A	Prairie Seed	173 SY	10.00	1,730.00	173	1,730.00	0.00	1,730.00
20-A	Erosion Control Blanket	520 SY	3.15	1,638.00	1,140	3,591.00	0.00	3,591.00
C 1.4	Water Treatment Shelter - Concrete Masonry Unit	1 LS	34,054.00	34,054.00	1	34,054.00	0.00	34,054.00
CO 1-2	CO 1 Credit for LDs	1 LS	-12,000.00	-12,000.00	1	-12,000.00	0.00	-12,000.00
				279,685.80		279,825.75	43,963.75	235,862.00



18681 Lake Drive East Chanhassen, MN 55317 952-607-6512 www.rpbcwd.org

Riley Purgatory Bluff Creek Watershed District Permit Application Review

Permit No: 2018-067

Received complete: November 9, 2018

Board Meeting: December 5, 2018

Applicant: Hennepin County – ATTN: Margo Geffen **Consultant:** BKBM Engineers – ATTN: Joel Maier

Project: Hennepin County Eden Prairie Library Refurbishment – Site improvements to create an

outdoor area for patrons, ameliorate winter icing, and install EV Charging Stations.

Location: 565 Prairie Center Drive, Eden Prairie MN

Reviewer: Terry Jeffery, Permit Coordinator

Applicable Rule Conformance Summary

Rule	ls	sue	Conforms to RBPCWD Rules?	Comments
С	Erosion Control	Plan	See comment	See Rule Specific Permit Condition C1.
J	Stormwater	Rate	Yes	
	Management	Volume	Yes	
		Water Quality	Yes	
		Low Floor Elev.	Yes	
		Maintenance	See comment	See Rule Specific Permit Condition J1.
L	Permit Fee		See comment	Government Entity
M	Financial Assura	ince	See comment	Government Entity

Proposed Board Action		
It was moved by Manager	_, seconded by Manager	to approve
permit application No. 2018-067 with the	conditions recommended by staff.	

Project Description

The project involves the removal of 4,132 square feet of an existing parking lot for the creation of an outdoor area for the use of library patrons. This area will also serve as a bioretention area, providing the necessary rate control, water quality treatment, and abstraction volume as required by Rule J. In addition, the project will result in reconstruction of 1,375 square feet of concrete and bituminous surface to install electrical vehicle charging stations and to route roof drainage to avoid the icing conditions that occur at the front entrance. Sidewalks, totaling 2,305 square feet, will be added on the north and west sides of the building to provide pedestrian access to the outdoor area. These 4-foot wide sidewalks will have a downstream, pervious "buffer" area between 12 and 70 feet wide. Concurrent with this work, the remaining 1.81 acres of parking and drive aisles will be milled and overlain. The sidewalks and resurfacing work are exempt from the stormwater-treatment requirements in rule J.

The total area of disturbance for the proposed project, including the mill and overlay, is approximately 2.70 acres. The proposed improvements will result in 3,680 square feet of new or fully reconstructed impervious surface.

The project site information is summarized below:

- 1. Total Site Area: 4.42 acres (192,535 square feet)
- 2. Existing Site Impervious Area: 3.27 acre (142,441 square feet)
- 3. Post Construction Site Impervious: 3.21 acres (139,827 square feet)
- 4. Change in Site Impervious Area: -0.06 acre (- 2,614 square feet) (1.8% decrease in site impervious area)
- 5. Total Disturbed Area: 2.70 acres (117,612 square feet)
- 6. Total existing impervious area disturbed: 1.8 acres (80,345 square feet) 56.4 percent of the existing impervious area, consisting of:
 - o 1.76 acres (76,665 square feet) mill & overlay
 - o 0.03 acres (1,375 square feet) fully reconstructed impervious
 - o 0.05 acres (2,305 square feet) trail and sidewalk¹
- 7. Total new/reconstructed impervious surface: 3,680 square feet.
- 8. Total regulated impervious surface: 1,375 square feet.²

Exhibits:

1. Permit Application from Hennepin County dated October 24, 2018 (received 11/5/18)

¹ In addition, the applicant proposes 710 square feet of permeable pavement. Based on review of the construction plans (showing adequate drainage underneath the permeable pavement), the RPBCWD engineer has determined that this area is not impervious for purposes of the RPBCWD rules.

² 2,305 square feet of trails are exempt under Rule J, subsection 2.2.d

- 2. Set of six plan sheets C100 C600 dated August 1, 2018 (last revision 11/15/18)
- 3. Hydrology narrative dated October 23, 2018 (last revised 11/15/18)
- 4. MIDS Calculator dated November 12, 2018
- 5. Existing and Proposed Conditions HydroCAD Model dated October 23. 2108
- 6. Geotechnical Engineering Report by Gale-Tec Engineering dated April 4, 2018
- 7. A Stormwater Best Management Practices Operations and Maintenance Plan undated (received October 23, 2018)
- 8. Draft maintenance declaration dated October 11, 2018.

Rule Specific Permit Conditions

Rule C: Erosion and Sediment Control

Because the project will result in 2.70 acres of land disturbance, including 1.76 acres of bituminous mill and overlay, the project must conform to the requirements in the RPBCWD Erosion and Sediment Control rule (Rule C, Subsection 2.1).

The erosion control plan prepared by BKBM Engineers includes installation of perimeter control where appropriate, inlet protection for storm sewer catch basins, a rock construction entrance, placement of a minimum of 6 inches of topsoil, delineation of areas to be protected from compaction, decompaction of areas compacted during construction, retention of native topsoil onsite, and a plan for final stabilization including a landscaping plan. The contractor to be responsible for erosion control at the site needs to be determined. To conform to the RPBCWD Rule C requirements the following revisions are needed:

C1. The Applicant must provide the name and contact information of the individual responsible for erosion and sediment control at the site. RPBCWD must be notified if the responsible party changes during the permit term.

Rule J: Stormwater Management

Because the project will result in alteration of 2.70 acres of land surface, stormwater management must be provided under Rule J (2.1b). As summarized above, somewhat more than 50 percent of the existing impervious surface on the parcel will be disturbed for the project, which would trigger the requirement under subsection 2.3 of Rule J that the applicant provide stormwater treatment for runoff from <u>all</u> of the impervious area (existing and proposed) on the parcel. However, because mill and overlay is

rehabilitation that, by definition, does not disturb underlying soils, only runoff from new and fully reconstructed impervious surfaces on the property need be treated.³

Of the 3,680 square feet of new or fully reconstructed imperviousness shown in the project plans, 2,305 square feet consists of sidewalks, four (4) feet in width and bordered down gradient by a pervious area ranging in width between 12 feet and 70 feet. As this width of impervious area is more than half the width of the sidewalk, it qualifies for the exemption in Rule J section 2.2.d. Therefore, the applicant must provide for compliance with the criteria of RPBCWD's Stormwater Management Rule for the remaining 1,375 square feet of impervious area (3,680 square feet – 2,305 square feet).

The applicant is proposing a bioretention feature (rain garden). Pretreatment will be provided through a proprietary rain guardian inlet treatment device. The rain garden will be used to provide the required rate control, volume abstraction, and water quality management on the site. Rate Control

To meet the rate control criteria listed in Subsection 3.1.a, the 2-, 10-, and 100-year post development peak runoff rates must be equal to or less than the existing discharge rates at all locations where stormwater leaves the site.

The Applicant used a HydroCAD hydrologic model to simulate runoff rates for pre- and post-development conditions for the 2-, 10-, and 100-year frequency storm events using a nested rainfall distribution, and a 100-year frequency, 10-day snowmelt event. The existing and proposed 2-, 10-, and 100-year frequency discharges from the site, as well as the 10-day snowmelt event are summarized in the following table.

Modeled Discharge Location	2-Year Discharge (cfs)		10-Year Discharge (cfs)		100-Year Discharge (cfs)		10-Day Snowmelt (cfs)	
	Ex	Prop	Ех	Prop	Ex	Prop	Ex	Prop
Building	4.87	4.87	7.47	7.47	12.09	12.09	0.21	0.21
West Parking	8.44	8.44	13.43	13.43	22.59	22.59	0.39	0.39
East Parking	2.58	1.98	4.24	3.30	7.34	5.87	0.13	0.12

The proposed project conforms to RPBCWD Rule J, Subsection 3.1.a

Page | 4

³ Subsection 2.3 of the rule states, "For purposes of this paragraph, disturbed areas are those where underlying soils are exposed in the course of redevelopment." Otherwise in the rules, mill and overlay and other forms of impervious-surface rehabilitation are "land-disturbing activity."

Volume Abstraction

Subsection 3.1.b of Rule J requires the abstraction onsite of 1.1 inches of runoff from all new and disturbed impervious surface on the parcel. An abstraction volume of 126 cubic feet is required from the 1,375 square feet of regulated impervious area on the project subject for volume retention. The developer is proposing a bio-retention basin (rain garden). The table below summarizes the volume abstraction on the site.

Required Abstraction Depth (inches)	Required Abstraction Volume (cubic feet)	Provided Abstraction Volume (cubic feet)
1.1	126	179

Soil borings performed by Gale-Tec Engineering show that soils in the location of the proposed BMP consist primarily of lean clay (CL). This soil profile is in the hydrologic group "D" and have an infiltration rate of 0.06" per hour. The design was based upon this infiltration rate of 0.06 inch/hour. No groundwater was observed to the bottom of the 14.5-foot-deep boring at an elevation of 865 feet. The bottom of the infiltration feature is set at 877 feet. As such, there is no less than 12 feet of separation to ground water at the site of the proposed rain garden. This exceeds the 3 feet minimum separation required by Rule J, Subsection 3.1.b.ii. The facility is designed to draw down within 48 hours in conformance with Rule J, Subsection 3.1.b.iii. Based on information reviewed, the proposed project conforms to Rule J, Subsection 3.1.b.

Water Quality Management

Subsection 3.1.c of Rule J requires the applicant provide for at least 60 percent annual removal efficiency for total phosphorus (TP), and at least 90 percent annual removal efficiency for total suspended solids (TSS) from site runoff. The applicant is proposing a bioretention feature. The table below summarized the water quality treatment provided for the site. Based on information reviewed, the proposed project conforms to Rule J, Subsection 3.1.c.

Pollutant of Interest	Regulated Site Loading (lbs/yr)	Required Load Removal (lbs/yr) ¹	Provided Load Reduction (lbs/yr)
Total Suspended Solids (TSS)	30.8	27.7 (90%)	28.76 (93%)
Total Phosphorus (TP)	0.166	0.0996 (60%)	0.120 (72%)

¹Required load reduction is calculated based on the removal criteria in Rule J, Subsection 3.1c and the new and reconstructed impervious area site load.

Low floor Elevation

No structure may be constructed or reconstructed such that its lowest floor elevation is less than 2 feet above the 100-year event flood elevation and no stormwater management system may be constructed or reconstructed in a manner that brings the low floor elevation of an adjacent structure into noncompliance according to Rule J, Subsection 3.6.

The low floor elevations of the structure and the adjacent stormwater management feature are summarized below.

Location Riparian to Stormwater Facility	Low Floor Elevation of Building (feet)	100-year Event Flood Elevation of Adjacent Stormwater Facility (feet)	Freeboard (feet)	Provided Distance Between Building and Adjacent Stormwater Feature (feet)	Required Separation to Ground water based on Appndx J, Plot 1 (feet)	Provided Separation to Ground water based on Appndx J, Plot 1 (feet)
Library	882.7	880.7	2.0	NA	NA	NA

The proposed freeboard separation is compliant with Rule J, subsection 3.6.

Maintenance

Subsection 3.7 of Rule J requires the submission of maintenance plan. All stormwater management structures and facilities must be designed for maintenance access and properly maintained in perpetuity to assure that they continue to function as designed.

J1. Permit applicant must provide a draft maintenance agreement. Once approved by RPBCWD, the Applicant must enter into the maintenance agreement with the District. (If the applicant wishes instead to record a maintenance declaration, it may satisfy the maintenance-requirements condition by doing so, subject to the same approval process.)

Rule L: Permit Fee:

The applicant is Hennepin County and, as a governmental agency, are not required to pay an application fee.

Rule M: Financial Assurance:

The applicant is Hennepin County and, as a governmental agency, are not required to submit financial assurance.

Applicable General Requirements:

- The RPBCWD Administrator shall be notified at least three days prior to commencement of work.
- 2. Construction shall be consistent with the plans and specifications approved by the District as a part of the permitting process. The date of the approved plans and specifications is listed on the permit.

Findings

- 1. The proposed project includes the information necessary, plan sheets and erosion control plan for review.
- 2. The proposed project will conform to Rule C and Rule J if the rule specific permit conditions listed above are met.

Recommendation:

Approval, contingent upon:

- 1. Continued compliance with General Requirements.
- 2. The Applicant must provide the name and contact information of the individual responsible for erosion and sediment control at the site. RPBCWD must be notified if the responsible party changes during the permit term.
- 3. The Applicant has provided an inspection and maintenance plan for the stormwater facility. A maintenance agreement covering stormwater management facilities will be required. The Applicant must provide a draft agreement to the District for review and approval and execution after approval. (If the applicant wishes instead to record a maintenance declaration, it may satisfy the maintenance-requirements condition by doing so, subject to the same approval process.)

By accepting the permit, when issued, the applicant agrees to the following stipulations:

1. Per Rule J Subsection 4.5, upon completion of the site work, the permittee must submit as-built drawings demonstrating that at the time of final stabilization, stormwater facilities conform to design specifications as approved by the District.



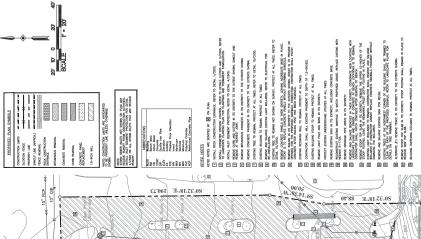
z(

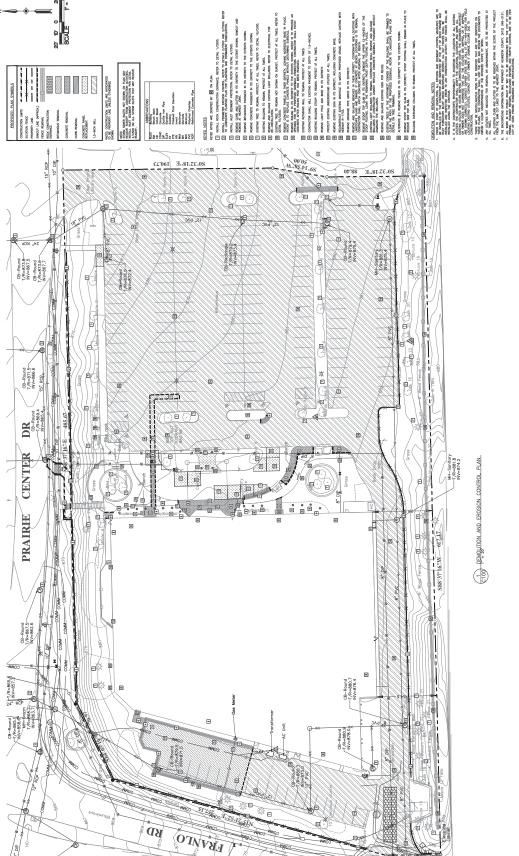
The control of the co

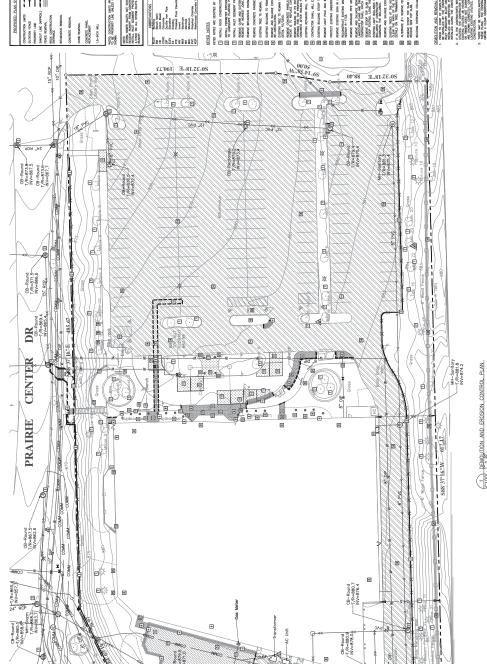
March Consolidate, March Continued March

DEMOLITION AND EROSION CONTROL PLAN







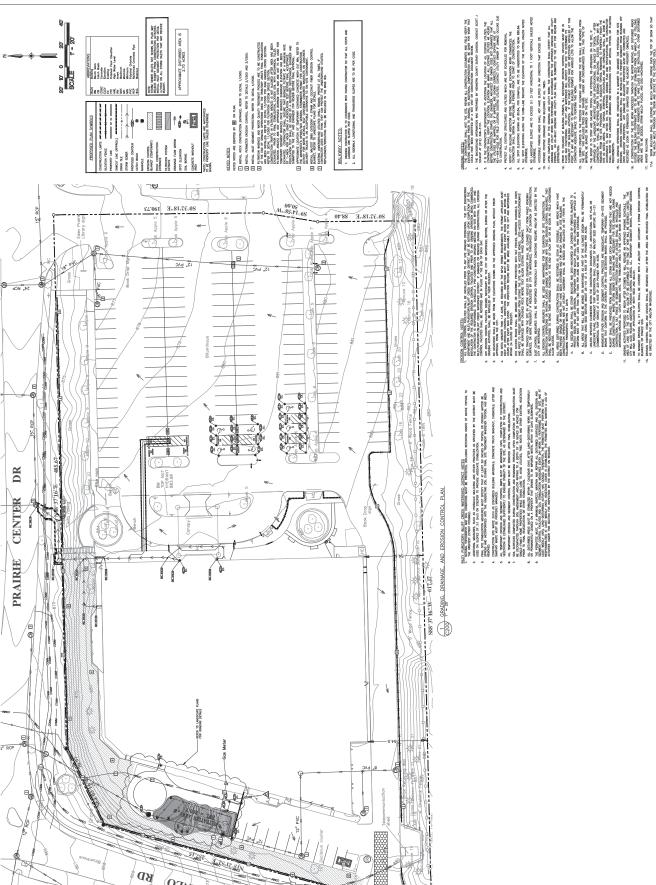


GRADING, DRAINAGE, AND EROSION CONTROL PLAN

EDEN PRAIRIE, MN

REFURBISHMENT HENNEPIN COUNTY - EDEN PRAIRIE LIBRARY





NAME OF THE OF

MSR Principal Jeffren 1841-200 Actionize 8 (1797-200) and Actionize 8 (1797-200) and Investor end 4 (1797-200) and University account shippings

TEN X TEN STUDIO

IT IS THE COMPACTOR'S RESPONSELLY TO ARCESTAN THE LICOTRON OF ALL DISTING UTLINES. THE CHRONICATION STATE OF THE TOTAL TO ADMINISTRATION OF THE TOTAL TO A THE CHROIT OF THE TOTAL THE TOTAL TO ADMINISTRATION OF THE TOTAL TO A SEEL-164-1000 FOR TELL LICOTRON DISTINGUISHED CONTROL TO AN EXPENSIVE OCCURRENCE TO SEEL-164-1000 FOR TELL LICOTRON DISTINGUISHED COUNTRY.

PRODUCT ALL DESIDES DESIDENTES AND ULTER AND HE AREA OF THE TOPOLOGICAL FOR THE AND ALL STATES AND ESTIMATE A

A CONTRACTOR OF THE CONTRACT O

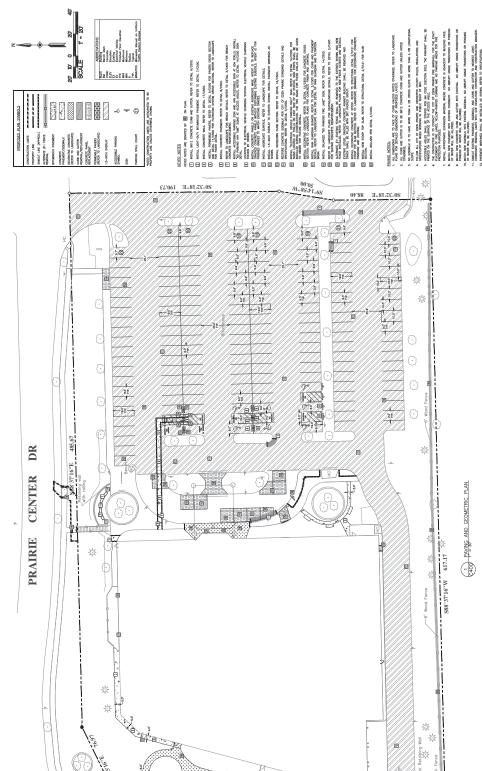
The Manuscript Service (1990) do Manuscript Service (1997) for the or some to have strength service (1990) do Manuscript Service (19

z(

EDEN PRAIRIE, MN 565 PRAIRIE CENTER DRIVE





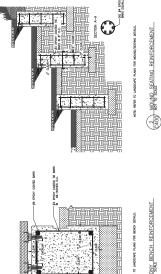


袋


00.05

FRANLO

ВD







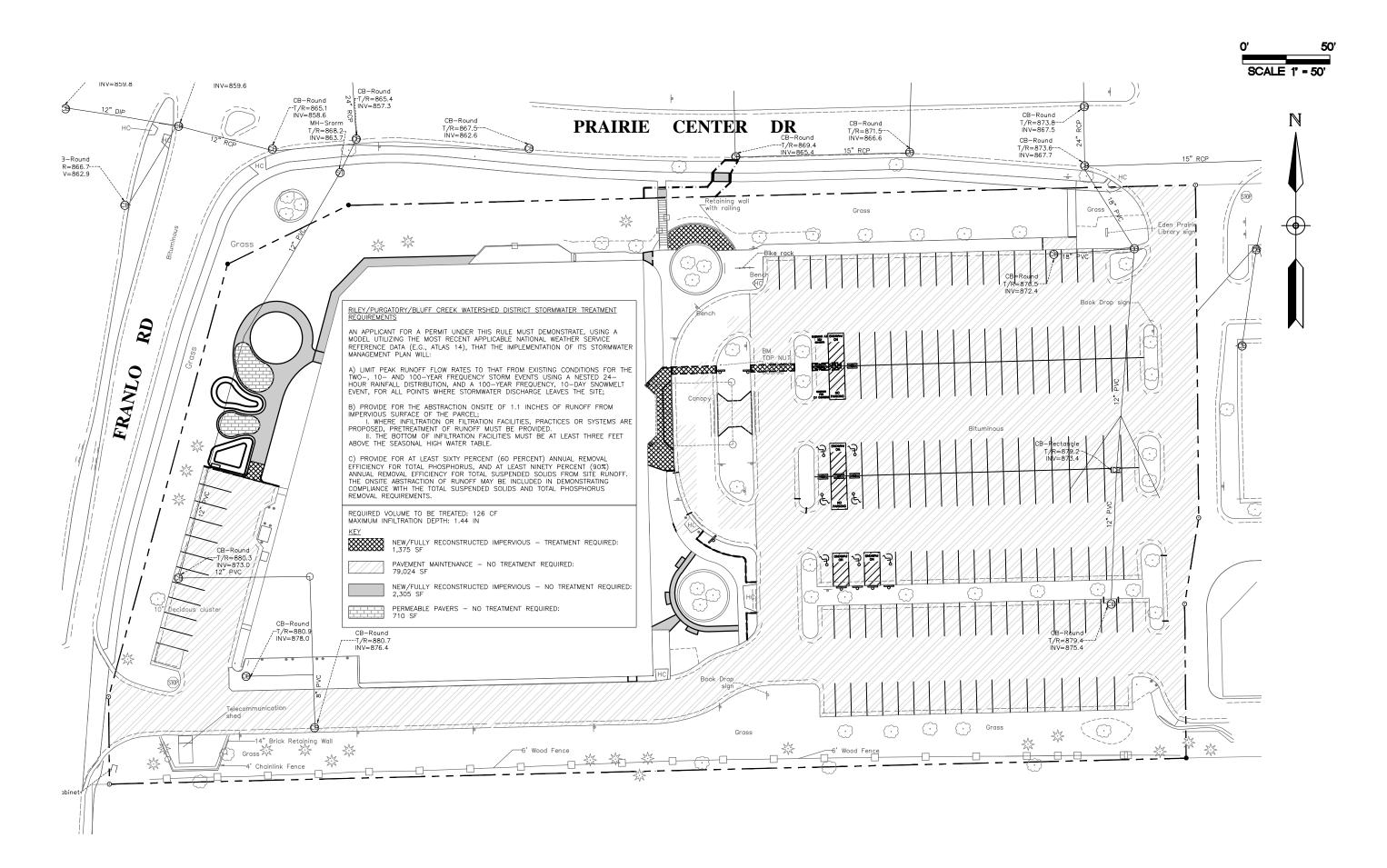












EDEN PRAIRIE LIBRARY - IMPERVIOUS AREA EXHIBIT



18681 Lake Drive East Chanhassen, MN 55317 952-607-6512 www.rpbcwd.org

Riley Purgatory Bluff Creek Watershed District Permit Application Review

Permit No: 2015-036

Considered at Board of Manager's Meeting: December 5, 2018

Project Procedural History: Permit application conditionally approved at September 1, 2016 meeting; first modification request conditionally approved at June 7, 2017 meeting; request for one-year extension of conditional approval conditionally denied, effective October 2, 2018, at the September 5, 2018 meeting; conditions were substantially met, therefore the board action denying the extension became moot and the extension became effective as a matter of law. The applicant now requests approval of a second modification of the application, which is in part an after-the-fact application, given home construction and land-disturbing activities that have already taken place.

Modification Request #2 Received complete: October 19, 2018

Applicant: Lake West Development LLC

Consultant: Chris Call, Landform Professional Services

Project: Saville West Subdivision –Construction of a 5-lot single-family home subdivision, one

home/lot of which has already been constructed. Three infiltration basins, three rock infiltration trenches, vegetated swales and rainwater harvesting/reuse will provide storm

water quantity, volume and quality control.

Location: 5325 County Road 101, Minnetonka, MN

Reviewer: Scott Sobiech, PE, Barr Engineering

Proposed Board Action					
It was moved by Manager	, seconded by Manager	_ to approve			
the 2 nd modification request, after the fact in part, for permit 2018-067 with the conditions					
recommended by staff.					

Applicable Rule Conformance Summary

Rule	Issue		Conforms to RBPCWD Rules?	Comments
С	Erosion Control	Plan	See comment	See rule-specific permit condition C1.
D	Wetland and Creek Buffers		See Comment	See rule-specific permit condition D1.
J	Stormwater	Rate	Yes	
	Management	Volume	See comment.	See rule-specific permit condition J1.

Rule	Issue		Conforms to RBPCWD Rules?	Comments
		Water Quality	Yes	
		Low Floor Elev.	Yes	
		Maintenance	See Comment	See Rule Specific Permit Condition J2.
L	Permit Fee		See Comment	\$1,000 was received on July 6, 2015 and initial excess cost of recovery (\$2,860.70) was received on September 24, 2018. Excess cost recovery due \$7,004
М	Financial Assurance		See Comment	The financial assurance has been calculated at \$206,600.

Background

The application, as modified in a request received April 20, 2017, was conditionally approved at the June 7, 2017, meeting of the RPBCWD Board of Managers. The conditions of June 2017 approval were as follows:

- 1. Continued compliance with General Requirements.
- 2. Financial assurance in the amount of \$185,700.
- 3. Receipt in recordation [of] a maintenance declaration for the stormwater management facilities and wetland buffer. The declaration must also include a stormwater reuse monitoring and reporting plan. A draft must be approved by the District prior to recordation.
- 4. Receipt of an additional permit fee of \$2,860.70 for excess cost recovery.

The conditions on approval have not, to date, been completely fulfilled. On May 9, 2018, a notice of probable violation (NOPV) was sent Lake West Development Co, alerting Lake West that work (construction of a single-family home) had been undertaken notwithstanding that the permit had not been secured. The NOPV sought immediate submission of updated site plans and a request for a permit modification for work necessary to bring the project into compliance with the terms of permit 2015-036 and RPBCWD rules.

On June 4, 2018, RPBCWD received a request from Lake West to extend the conditional approval of application 2015-036, as modified in June 2017. On June 28, 2018, Permit Coordinator Jeffery the RPBCWD engineer met with Perry Ryan Vice President of Land Development at Lake West, at the RPBCWD offices to discuss options for retrofitting compliance measures for the already constructed home and necessary steps for RPBCWD to approve another modification to the application for the completion of the proposed subdivision.

At the September 5, 2018 meeting of the Board of Managers, the Managers unanimously denied the request for a one-year permit extension for conditionally approved permit 2015-036, effective October 2, 2018, unless the applicant submitted by September 21, 2018, all of:

- 1. a request to extend the review period through the October meeting of the managers;
- 2. payment of outstanding excess cost recovery fees of \$2,860; AND
- 3. designs and plans demonstrating compliance of the project and property with RPBCWD rules.

On September 21, 2018, Mr. Ryan submitted an updated stormwater and grading plan for Saville West and a request to extend the review period through the October meeting of the managers, thus fulfilling items 1 and 3. Mr. Ryan provided payment of outstanding excess cost recovery fees of \$2,860 (item #2) on Monday September 24, 2018.

The existing conditional approval applies to a permit application to construct a 5-lot single family residential development within the city limits of Minnetonka, Minnesota. The original permit review report and permit modification are attached for reference. The project proposes the subdivision of three existing single-family home properties into five. The proposal includes the construction of three new homes, while two of the lots will retain the existing single-family homes; as noted, a lot for one of the three proposed new homes has been sold and the new property owner constructed (without an RPBCWD permit) a new single-family home. The property owner, Alan Au, when alerted by RPBCWD that no permit had been issued for the construction, constructed a rainwater-harvest system on the property to treat stormwater. The modification request presently before the managers relies, in part, on a rainwater-harvest system necessary for the overall redevelopment to meet RPBCWD stormwatermanagement requirements for the entire project. The suggested approval is conditioned, therefore, on the applicant's securing authorization to apply for the permit from Alan Au and recordation of the necessary stormwater-facility maintenance and reuse-system operation terms on the deed to the property (in addition to compliance with maintenance requirements for the other stormwater facilities, as discussed below). In addition to the rainwater-harvest system, the project includes three infiltration basins, three rock infiltration trenches and vegetated swales. The combination of these best management practices are intended to provide storm water quantity, volume and quality control. The proposed subdivision also has already occurred (i.e., the subject property is now five separate lots in the county land records). A best management practice has been or will be constructed on each of the lots in the subdivision and while the engineer has not assessed stormwater management-compliance on a lotby-lot basis, his professional judgment is that runoff from each lot will be effectively treated on that lot such that cross-drainage easements among the lots need not be required as a condition of approval.

Only the stormwater management facilities are proposed to be modified with this request, and analysis of the proposed modified grading plan and stormwater-management treatment is provided below (Rule C and Rule J). An existing wetland is located on the northeast portion of the site. The Wetland and Creek Buffer Rule D analysis from the original application is repeated here (below), because the factual basis for analysis and analysis itself under Rule D is unchanged from the original application. This report and proposed terms and conditions of approval of the after-the-fact second modification request, as provided below and as may be modified by the managers, will supplant the original approval in its entirety.

The following materials were reviewed in support of the after-the-fact 2nd permit modification request:

- 1. Permit Application dated July 6, 2015.
- 2. Construction Plan Sheets (13 sheets) dated September 21, 2018 (revised October 22, 2018, October 31, 2018; 11 sheets, November 21, 2018, and November 27, 2018).
- 3. Rainwater storage tank plans received October 31, 2018 and November 21, 2018
- 4. Stormwater Management Plan dated September 21, 2018 (revised October 22, 2018, October 31, 2018, and November 21, 2018).
- 5. P8 Models received on October 22, 2018 (revised October 31, 2018 and November 21, 2018).
- 6. MIDS calculator model received October 31, 2018 (revised November 21, 2018)
- 7. HydroCad models for existing and proposed conditions received October 22, 2018 (revised October 31, 2018 and November 21, 2018)
- 8. Response to Comments dated October 31, 2018 and November 21, 2018.

Rule C: Erosion and Sediment Control

Because the project will alter more than 1.34 acres of land-surface area the project must conform to the requirements in the RPBCWD Erosion and Sediment Control rule (Rule C, Subsection 2.1).

The erosion control plan prepared by Landform Professional Services includes installation of silt fence, inlet protection for storm sewer catch basins, a rock construction entrance, placement of a minimum of 6 inches of topsoil, decompaction of areas compacted during construction, and retention of native topsoil onsite. The applicant indicated Lake West Excavating will be responsible for all erosion control on the site. To conform to the RPBCWD Rule C requirements the following revisions are needed:

C1. The applicant must provide the name and contact information of the individual responsible for erosion control at the site. RPBCWD must be notified if the responsible individual changes during the permit term.

Rule D: Wetland and Creek Buffers

Because the proposed work triggers a permit under RPBCWD Rules B and J and the onsite wetland is protected by the state Wetland Conservation Act, Rule D, Subsections 2.1a and 3.1 require buffer on the portion of the wetland downgradient from the proposed land-disturbing activities. No draining, filling of the onsite wetland is proposed.

A 2014 wetland delineation for the site was included with the submittal. The MnRAM analysis dated February 6, 2014 indicates that the wetland onsite is a medium value wetland according to Appendix D1. Rule D, Subsection 3.1.a.iii requires a wetland buffer with an average of 40 feet from the delineated edge of the wetland, minimum 20 feet. The applicant proposed wetland buffers for the wetland which provide a 40-foot average, 25-foot minimum consistent with the widths identified in Rule D, Subsection 3.1 for medium value wetlands. The applicant is proposing buffer monument locations consistent with criteria in Rule D, Subsection 3.3. The Applicant is proposing revegetating disturbed areas within the proposed buffer with native vegetation in conformance with Rule D, Subsection 3.2. A note is included on the plan sheet indicating the project will be constructed so as to minimize the potential transfer of aquatic invasive species (e.g., zebra mussels, Eurasian watermilfoil, etc.) to the maximum extent possible conforming to Rule D, Subsection 3.5. To conform to the RPBCWD Rule D the following revisions are needed:

D1. Buffer areas and maintenance requirements must be documented in a declaration recorded after review and approval by RPBCWD in accordance with Rule D, Subsection 3.4.

Rule J: Stormwater Management

Because the project will alter over 1.34 acres of land-surface area the project must meet the criteria of RPBCWD's Stormwater Management rule (Rule J, Subsection 2.1). The criteria listed in Subsection 3.1 will apply to the entire project parcel because the project will increase the imperviousness of the entire parcel by more than 100 percent (Rule J, Subsection 2.3). The project site information is summarized below:

	Modification Request
Total Site Area (acres)	3.81
Existing Site Impervious (acres)	0.24
New (Increase) in Site Impervious Area (acres)	0.495 (107% increase)
Total Disturbed Area (acres)	1.34

The developer is proposing construction of three infiltration basins, three rock infiltration trenches and vegetated swales, in combination with the already constructed rainwater-harvest system on the lot where the new home was constructed without a District permit to provide the rate control, volume abstraction and water quality management on the site. The rock trenches will have an elevated underdrain to promote infiltration of runoff. Vegetated filter strips and swales will provide pretreatment for the infiltration basins and rock infiltration trenches.

Rate Control

In order to meet the rate control criteria listed in Subsection 3.1.a, the 2-, 10-, and 100-year post development peak runoff rates must be equal to or less than the existing discharge rates at all locations where stormwater leaves the site. The applicant used a HydroCAD hydrologic model to simulate runoff rates for pre- and post-development conditions for the 2-, 10-, and 100-year frequency storm events using a nested rainfall distribution, and a 100-year frequency, 10-day snowmelt event. The existing and proposed 2-, 10-, and 100-year frequency discharges from the site are summarized in the table below. The proposed project is in conformance with RPBCWD Rule J, Subsection 3.1.a.

Modeled Discharge Location		2-Year Discharge (cfs)		10-Year Discharge (cfs)		100-Year Discharge (cfs)		10-Day Snowmelt (cfs)	
	Ex	Prop	Ex	Prop	Ex	Prop	Ex	Prop	
Tracy Lynn	2.8	0.1	5.3	0.6	10.1	6.2	1.6	1.2	
South	1.2	0.4	2.2	0.9	4.3	4.2	0.6	0.6	
Wetland	2.7	0.2	5.1	0.9	9.9	7.8	1.7	1.6	

Volume Abstraction

Subsection 3.1.b of Rule J requires the abstraction onsite of 1.1 inches of runoff from all impervious surface of the parcel. An abstraction volume of 1,975 cubic feet is required from the 0.495 acres (21,550 square feet) of impervious area on the site for volume retention. The applicant proposes to use three infiltration basins, three rock trenches, and the already-constructed rainwater harvesting/reuse irrigation system to abstract 3,436 cubic feet, 2,177 cubic feet, and 299 cubic feet, respectively, of runoff from the site. Pretreatment of runoff is provided vegetated filter strips.

Soil borings performed by Northern Technologies, Inc. show that soils in the project area are primarily clays; the MN Stormwater Manual indicates an infiltration rate of 0.06 inches per hour for such soils. The soil boring collected at the bottom of proposed infiltration basin A indicate sandy silt soils, which have an infiltration rate of 0.45 inches per hour according to the MN Stormwater Manual. The soil borings show no groundwater was observed to a boring depth of 21 feet. Groundwater is at least 3 feet below the bottom of the proposed infiltration basins and rock infiltration trench B (Rule J, Subsection

3.1.b.ii). The applicant assumed an infiltration rate of 0.06 inches per hour for the design of rock infiltration system #1 or #2 because soil boring information at those locations was not collected.

Required Abstraction	Required Abstraction	Provided Abstraction	Provided Abstraction
Depth	Volume	Depth	Volume
(inches)	(cubic feet)	(inches)	(cubic feet)
1.1	1,975	3.3	5,912

Because the proposed water reuse irrigation systems require consistent use at a specified rate to meet District requirements, performance monitoring for the site will be required to ensure that the project is able to meet the RPBCWD volume abstraction requirement as has been proposed. In accordance with Rule J, Subsection 2.6 performance monitoring, and as a stipulation of issuing a permit for this project, the Applicant must submit an operations plan and monitor the proposed irrigation systems to determine the ability of the system to achieve the estimated volume abstraction as presented in the design. The monitoring program must be included in the maintenance declaration that is recorded with the County. The recorded reuse volume must be submitted to the RPBCWD on a yearly basis for five years from the date of substantial completion. If it is determined that the system is not performing as designed, the applicant will need to submit a revised design and construction plan to demonstrate that the volume abstraction standard will be achieved. The engineer proposes that the conditional approval of the permit include a stipulation that \$5,000 of the financial assurance for the project will be held to secure submission of the necessary reports and data.

To conform to the RPBCWD Rule J, Subsection 3.1.b the following revision is needed:

J1. Paragraph 4.3c of the rule requires a soil boring at the proposed infiltration sites to demonstrate that the bottoms of the filtration and infiltration basins are at least 3 feet above the water table, the soils present below the basin and confirm the infiltration capacity. The applicant must submit documentation verifying the soils present, infiltration capacity of the soil and the groundwater elevation at the proposed rock trench #1 or #2. This can be accomplished by soil boring, permeability tests, infiltrometer test, potholing or other methods. If groundwater elevation is higher than anticipated or infiltration capacity is less than anticipated, design modifications to achieve compliance with RPBCWD requirements will need to be submitted (in the form an application for a permit modification or new permit).

Water Quality Management

Subsection 3.1.c of Rule J requires the Applicant provide for at least 60 percent annual removal efficiency for total phosphorus (TP), and at least 90 percent annual removal efficiency for total

suspended solids (TSS) from site runoff. The Applicant is proposing three infiltration basins, three rock infiltration trenches, and vegetated swales, combined with the already-constructed rainwater harvesting/reuse practice to achieve the required TP and TSS removals and submitted a P8 model and MIDS calculator file to estimate the TP and TSS removals.

Based on information reviewed, the proposed project conforms to Rule J, Subsection 3.1.c.

Pollutant of Interest	Regulated Site Loading (lbs/yr)	Required Load Removal (lbs/yr) ¹	Provided Load Reduction (lbs/yr)
Total Suspended Solids (TSS)	534	481(90%)	485.6 (90.9%)
Total Phosphorus (TP)	1.8	1.1 (60%)	1.53 (85%)

¹Required load reduction is calculated based on the removal criteria in Rule J, Subsection 3.1c and the load generated from all the impervious area on the site.

Low floor Elevation

No structure may be constructed or reconstructed such that its lowest floor elevation is less than 2 feet above the 100-year event flood elevation according to Rule J, Subsection 3.6. The low floor elevation of the homes and the adjacent stormwater management feature is summarized below. The project meets the requirements of Rule J, Subsection 3.6.

Location Riparian to Stormwater Facility	Low Floor Elevation of Building (feet)	100-year Event Flood Elevation of Adjacent Stormwater Facility (feet)	Freeboard (feet)
Lot 1	929.0	917.12	11.88
Lot 2	933.3	931.26	2.04
Lot 3	928.9	926.68	2.22
Lot 4	927.0	924.6	2.4
Lot 5	918.0	915.37	2.63

Maintenance

Subsection 3.7 of Rule J requires the submission of a maintenance plan. All stormwater management structures and facilities must be designed for maintenance access and properly maintained in perpetuity to assure that they continue to function as designed.

J2. Permit applicant must provide a draft maintenance and inspection plan. Once approved by RPBCWD, the plan must be recorded on the deed in a form acceptable to the District.

Rule L: Permit Fee:

Fees for the project are:

Rule C & J\$1,000

The RPBCWD permit fee schedule adopted in December 2015 provides that costs of site inspections, analysis of the proposed activities, services of consultants and compliance assurance in excess of \$2,000 for properties less than 5 acres will be charged to the permit applicant. In accordance with the adopted RPBCWD permit-fee schedule, because the engineer and legal time to review this permit exceeded \$2,000 the applicant must submit an additional permit fee of \$7,004 for excess cost recovery for the period between June 2017 through November 28, 2018 because initial excess cost of recovery (\$2,860.70) was received on September 24, 2018...

Rule M: Financial Assurance:

Rules C: Silt fence: 1,800 L.F. x \$2.50/L.F. =	\$3,700
Restoration: 3.4 acres x \$2,500/acre =	\$3,350
Rules D: Wetland Buffer: \$5,000 + \$1,000/acre over 10 acres =	\$5,000
Rules J: Infiltration basins: 10,212 sq. ft. x \$6/sq. ft. =	\$61,300
Rock Trenches: \$36,840 x 125% of engineer's opinion of cost=	\$46,100
Water Reuse: \$20,000 x 125% of engineer's opinion of cost =	\$25,000
Contingency (10%)	\$14,400
Administration (30%)	<u>\$47,700</u>
Total Financial Assurance	\$206,600

Applicable General Requirements:

- 1. The RPBCWD Administrator and Engineer shall be notified at least three days prior to commencement of work.
- 2. Construction shall be consistent with the plans and specifications approved by the District as a part of the permitting process. The date of the approved plans and specifications is listed on the permit.
- 3. The applicant must require the installation of water reuse irrigation system with flow meter to record the usage for each lot as part of the performance monitoring requirement of the permit.
- 4. Return or allowed expiration of any remaining surety and permit close out is dependent on the permit holder providing proof that all required documents have been recorded and providing as-built drawings that show that the project was constructed as approved by the Managers and in conformance with the RPBCWD rules and regulations.

Findings

1. The proposed project includes the information necessary, plan sheets and erosion control plan for review.

2. The proposed project conforms to Rule C and will conform to Rules D and J if the Rule Specific Permit Conditions listed above are met.

Recommendation:

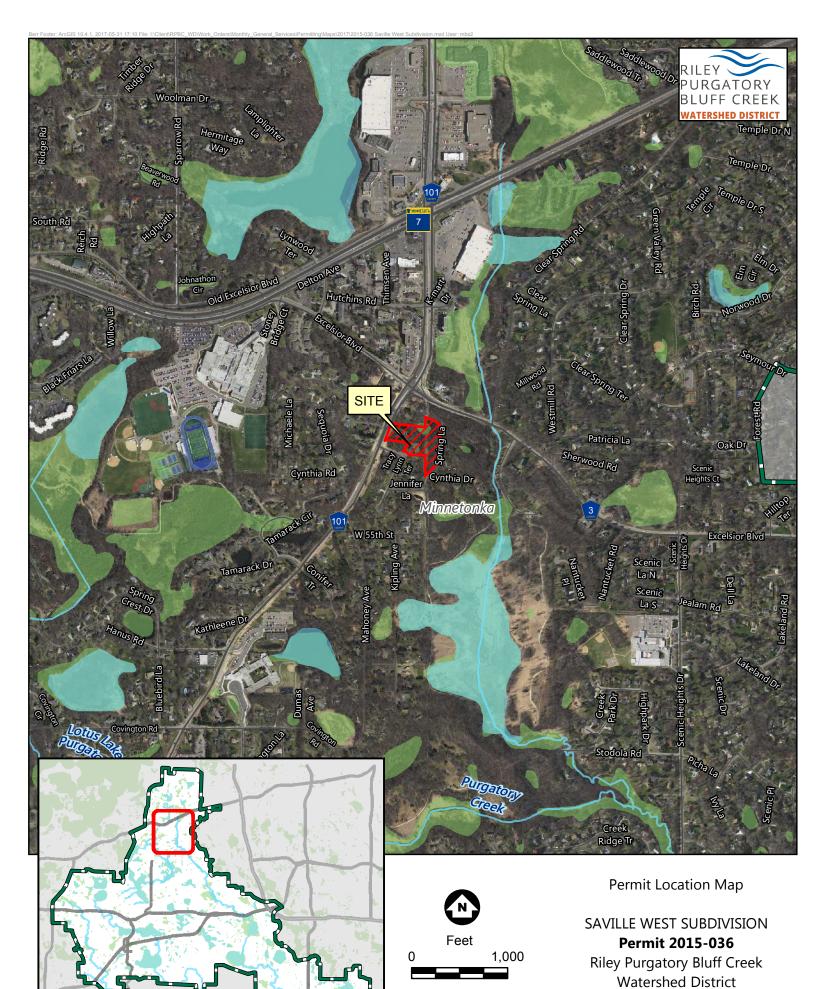
Approval of the permit issuance contingent upon:

- 1. Continued compliance with General Requirements.
- 2. Financial Assurance in the amount of \$206,600.
- 3. The applicant must submit authorization from Alan Au (or the owner of his property, if different) to apply for the permit modification.
- 4. The applicant must provide the name and contact information of the individual responsible for erosion control at the site. RPBCWD must be notified if the responsible individual changes during the permit term.
- 5. The applicant must submit documentation verifying the soils present, infiltration capacity of the soil and the groundwater elevation at the proposed rock trench #1 or #2. This can be accomplished by soil boring, permeability tests, infiltrometer test, potholing or other methods. If the soils, groundwater elevation is higher than anticipated or infiltration capacity is less than anticipated, design modifications to ensure compliance with RPBCWD requirements would need to be submitted (in the form an application for a permit modification or new permit).
- 6. Receipt in recordation a maintenance declaration for the stormwater management facilities and wetland buffer. The declaration must also include a stormwater-reuse monitoring and reporting plan, be recorded on the property owned by Alan Au (or the owner of his property, if different), and include dedication of rights to drain stormwater to and rely on treatment provided by the stormwater practice on the Au property. If Drafts of any and all documents to be recorded must be approved by the District prior to recordation.
- 7. Receipt of an additional permit fee of \$7,004 for excess cost recovery.

By accepting the permit, when issued, the applicant agrees to the following stipulations:

- 1. Per Rule J Subsection 4.5, upon completion of the site work, the permittee must submit as-built drawings demonstrating that at the time of final stabilization, stormwater facilities conform to design specifications as approved by the District.
- 2. Per Rule J Subsection 2.6, performance monitoring, the applicant must monitor the proposed irrigation systems to provide the volume abstraction as presented in the design. The recorded reuse volume must be submitted to the RPBCWD annually for five years; \$5,000 of the financial assurance required above will be retained to assure timely submittal of the first and second annual reports. If it is determined that the irrigation systems are not performing as designed, a revised design must be submitted to the District for approval to demonstrate that the volume abstraction and water quality standard is achieved.

3.	Single-family homes to be constructed on lots in the subdivision created under the terms of permit 2015-036, if issued, must have an impervious surface area and configuration materially consistent with the approved plans. Individual lot design that differs materially from the approved plans (e.g., in terms of total impervious area) will need to be the subject of a request for a permit modification or new permit, which will be subject to review for compliance with all applicable regulatory requirements.




MINNETONKA, MN

SAVILLE WEST 1ST ADDITION

MINNETONKA, MN

2222

3





PPROVED BY THE CITY ENGINEER



SHEETS ISSU	ED BY ISSUE / REVISION DATE	7.15	9115	91.6	0.16	7.17	4.18	12.18	6.18	138
SHEET NO.	DESCRIPTION	8	8	20	80	5	8	10	Ξ	=
C0.1	CIVIL & LANDSCAPE TITLE SHEET	X	X	X	Х	X	X	Х	х	х
C1.1	EXISTING CONDITIONS	X	Х	Х	Х	Х	Х	Х	Х	Х
C3.1	GRADING, DRAINAGE, PAVING & EROSION CONTROL	Х	Х	Х	Х		Х	Х	Х	Х
C3.2	STORMWATER DETAILS	Х	Х	Х	Х	Х	Х	Х	Х	Х
C7.1	CIVIL CONSTRUCTION DETAILS	X	Х	Х	Х	Х	Х	Х	Х	Х
C7.2	CIVIL CONSTRUCTION DETAILS	X	Х	Х	Х	Х	Х	Х	Х	Х
L1.1	TREE PRESERVATION PLAN									
L1.2	TREE PRESERVATION PLAN	X	Х	Х	Х		Х	Х	Х	Х
L1.3	TREE PRESERVATION TABLES	X	Х	Х	Х		Х	Х	Х	Х
L1.4	TREE PRESERVATION TABLES	X	Х	Х	Х	Х	Х	Х	Х	Х



LAKE WEST DEVELOPMENT CO., LLC.

minnetonka

PROJECT

SHEET INDEX

City of

stionas@enmetoria.com TEL: 952-939-8292 TEL: 952-939-8394

GAS CENTERPOINT ENERGY BOO LASALLE AVENUE P.O. BOX 59038 HINNEAPOLIS, MN 95459	ENGINEERING CITY OF MINETONKA 14600 MINETONKA BLVD MINETONKA, MN 55345
	LEE GUSTAFSON
TEL: 612-321-4939 FAX:	lgustofson@entmet.onba.com TEL: 952—939—8239 FAX:

XCEL ENEI 414 NICOLI MINNEAPOL		
er	-895-4999	

TELEPHONE CENTURY NO	
200 S. 5TH STREET	
THEOROGO, THE SONOZ	
TEL: 877-744-4416	
	CENTURYLINK 200 S. 5TH STREET HINNEAPOLIS, IN 55402

WATERSHED SUBMITTAL 11-21-2018

LAND

Suite 513

612-252-9077

TITLE SHEET

Lead For Comment. Use Load Comment. AD year floor Elevation Active Policy Services Policy Services Ser

PARCEL 7: LOT 2, BLOCK 2, TONKA COURT, HENNEPIN COUNTY, HINNETONKA. TORGENS PROPERTY TORGENS CERTIFICATE NO. 1125342 .5 BENCHMARK

TOP OF TOP NUT OF FIRE HYDRANT AT JENNIFER LANE AND SPRING LANE ELEVATION = 906,06 FEET

PARCEL S. THE SOUTHEAST QUARTER OF THE SOUTHEAST QUARTER OF SECTION 30, TOWNSHE IT, GAMES ZY, LINIG REVIEW THE LEST LIKE OF SAD SECTION 30 AND THE TOWNSHE IT, GAMES ZY, LINIG REVIEW THE LEST LIKE OF SAD SECTION 30 AND THE OFF STREET OF LINIC THAT THE THE PREPARCEL S. T. P. LINIC STREET, AND THE SECTION OF WAY OF THE PROPACAL S. T. P. LINIC STREET, AND THE SOUTHERST HAD SOUTHERS

PARESTS - GLOSTISSED LAND SERVEY NO. 747, HENERIC COUNTY, TRRESOTA.
THAT PER SCIENTISSED LAND SERVEY NO. 747, HENERIC COUNTY, TRRESOTA.
THAT PER OF TRACE C. RESOTISSED LAND SERVEY NO. 747, LYING MOSTHY OF A LIKE DRAWN
THAT OF THE PROPERTY OF THE PROPERTY OF THE PARESTS.
TORSIES OF PARESTS.
TORSIES CRITERIAN NO. 1374629.



LAKE WEST DEVELOPMENT CO., LLC.

City of minnetonka

PROJECT SAVILLE WEST

1ST ADDITION MINNETONKA, MN

TEER	TITLE
0.1	CIVIL TITLE SHEET
1.1	EXISTING CONDITIONS
3.1	GRADING AND EROSION CONTROL
3.2	STORMWATER DETAILS
7.1	CIVIL CONSTRUCTION DETAILS

.1	TREE PRESERVATION PLAN (NORTH)
.2	TREE PRESERVATION PLAN (SOUTH)
.3	TREE PRESERVATION TABLE
.4	TREE PRESERVATION TABLE
.5	TREE PRESERVATION TABLE

	CONTACT ENGINEER FOR ANY PRIOR HISTORY	
DATE	REVISION	R
26 MAR 2017 04 APR 2017 04 MAY 2017 10 MAY 2017 25 MAY 2017 07 AUG 2017	BT ADDITION CITY COMMENTS WATERSHED REVISIONS BT ADDITION CITY COMMENTS WATERSHED REVISION #2 WATERSHED REVISION #3 BT ADDITION CITY COMMENTS	
21 56P 2018 22 0CT 2018 16 NOV 2018 21 NOV 2018	WATERSHED SUMMITAL WATERSHED SUMMITAL WATERSHED SUMMITAL WATERSHED SUMMITAL	

WATERSHED SUBMITTAL

11-21-2018



105 South Fifth Avenue Suite 513

Tel: 612-252-9070 Fax: 612-252-9077



2.91 ACRES 2.65 ACRES .24 ACRES 0.49 ACRES

NOTES: L GARAGE LOCATION INDICATED BY DRIVEWAY.

PAD DETAIL

NO SCALE

	LEGEND	
SYMBOL	DESCRIPTION	ESTMATED QUANTITY
0	INLET PROTECTION	3 EACH
	:SILT FENCE	420 FEET
	:TREE FENCE	240 FEET
0000000	:VEHICLE TRACKING PA	D I EACH
	PAVEMENT SAWCUT	
	CONSTRUCTION LIMITS	
	:100-YR FLOODPLAIN	
	:SWALE	
	:6" PVC DRAINTILE	
	UNDERGROUND ROCK	NFILTRATION TRENCH
	METLAND INCODMA	

WETLAND - TYPE- MANAGE I

MN. WETLAND BUFFER = 25' AVG. WETLAND BUFFER AREA = 40' WETLAND BUFFER SETBACK = 10'

WETLAND PERPETER = 332 FEET
WETLAND BUFFER AREA = 13,327 SQ. FT
AVERAGE BUFFER PROVIDED = 13,327 / 332 = 40.1 FEET
WETLAND BUFFER SIGNS = 10

- AREA NOT INCLUDED IN WETLAND PERIMETER AND BUFFER CALCULATION DUE TO SPRING LANE ROAD RESTRICTIONS
- WETLAND BUFFER SIGN, SEE DETAIL C7.2/6

GRADING NOTES

- CONTACT UTILITY SERVICE PROVIDERS FOR FELD LOCATION OF SERVICES 72 HOURS PRIOR TO BEGINNING GRADING.
- REFER TO THE GEOTECHNICAL REPORT PREPARED BY NORTHERN TECHNOLOGIES INC., DATED 02/18/2015, FOR ADDITIONAL INFORMATION ON BACKFILL MATERIAL AND GOILINDWIRES CONDITIONS.
- REMOVE TOPSOL FROM GRADING AREAS AND STOCKPILE SUFFICIENT QUANTITY FOR REUSE, INSTERIALS MAY BE MINED FROM LANDSCAPE AREAS FOR USE ON SITE AND REPLACED WITH EXCESS ORGANIC MATERIAL WITH PRIDE OWNER APPROVAL
- REMOVE SURFACE AND GROUND WATER FROM EXCAVATIONS. PROVIDE INTIAL LIFTS OF STABLE FOUNDATION MATERIAL IF EXPOSED SOILS ARE WET AND UNSTABLE.
- 6. REFER TO STRUCTURAL SPECIFICATIONS FOR EARTHWORK REQUIREMENTS FOR BUILDING PADS.
- AN INDEPENDENT TESTING FIRM SHALL VERIFY THE REMOVAL OF ORGANIC AND UNSUITABLE SOILS, SOIL CORRECTION, AND COMPACTION AND PROVIDE PERIODIC REPORTS TO THE OWNER.
- PLACE AND COMPACT FILL USING LIFT THICKNESSES MATCHED TO SOL TYPE AND COMPACTION EQUIPMENT TO OBTAIN SPECIFIED COMPACTION THROUGHOUT THE LIFT.
- D F COMPACTION OCCURS WITHIN THE INFLITRATION BASIN OR ANY RAIN GARDENS DURING SITE PREPARATION AND CONSTRUCTION, DECOMPACTION MUST BE COMPLETED PRIOR TO FINIL GRADING OF THE SITE.
- II LOTS TO BE CUSTOM GRADED. SUBMIT GARDING PLAN AT THE TIME OF BUILDING PERMIT UNDERGROUND ROCK INFLITRATION TRENCH, SEE DETAIL C3.2/I, BUILDERS TO DIRECT OR CONNECT GUTTER DOWNSPOUTS TO UNDERGROUND ROCK TRENCH.

- 5 6" PVC DRAINTILE

EROSION PREVENTION AND SEDIMENT CONTROL NOTES

- LIMIT SOIL DISTURBANCE TO THE GRADING LIMITS SHOWN SCHEDULE OPERATIONS TO MINIMIZE LENGTH OF EXPOSURE OF DISTURBED AREAS.
- MANAGEMENT PRACTICES SHOWN ARE THE MINITUM REQUIREMENT. INSTALL AND MAINTAIN ADDITIONAL CONTROLS AS WORK PROCEEDS TO PREVENT EROSION AND CONTROL SEPTEMT CARRIED BY WARD OR WATER.
- EXCAVATE PONDS EARLY IN THE CONSTRUCTION SEQUENCE. REMOVE SEPTIENT FROM PONDS PERIODICALLY AND AFTER AREAS CONTRIBUTING RUNOFF ARE PERMANENTLY
- CONTRACTOR SHALL PREVENT SEDMENT LADEN WATER FROM ENTERING THE INFILTRATION SYSTEM UNTIL THE SITE IS COMPLETELY STABILIZED.
- 20. ALL EXPOSED SOL AREAS HUST BE STABLEZED WITHIN 72 HOURS OF COMPLETION OF WORK IN EACH AREA. (F WITHIN I THE OF PPARED WATER USE THE FOLLOWING NOT INSTRUM). ALL EXPOSED SOLS AREAS SHALL BE STABLEZED THEREITERLY TO LINT SOLEOGOM IN THAT FORTION OF THE SITE WHERE CONSTRUCTION HAS TEMPORARLY OR PERMANENTY CORRECT.

SPECIFICATION NUMBER MNDOT 3878 MNDOT 3876

MN TYPE 22-III @ 30.5 LB/AC - TEMPORARY EROSION CONTROL MN TYPE 25-I5I @ I20 LB/AC - PERMANENT TURF

(NDOT 1882 (NDOT TYPE I @ 2 TON/AC, DISC ANCHORED)

PERTILIZER INDOT 3881\MNDOT 2575

AT LEAST 9K NOWS OF TOPSOL OR ORGANIC MATTER MUST BE SPREAD AND NICORPORATED INTO THE UNDERLYING SOLL DURING PINAL SITE TREATHENT WHEREVER TOPSOLL HAS BEEN REMOVED.

THE CONTRACTOR THEST AT A THEFAIR NORFOT THANTON, AND DESIDE ALL DETIDES SEPACIS AND ALL RECORDS AND SECRETARY CONTRACT ACCUSES AND SEL RECORDS AND SECRETARY CONTRACT ACCUSES AND SEL STREAMS.

PERSONNEL SERVICE AND YOUR ON PROPOSED ON the SET HAND AT LEAST WEEKLY UNITED AND AT LEAST WEEKLY UNITED AND AT LEAST WEEKLY UNITED AT LEAST WEEKLY WEEKLY UNITED AT LEAST WEEKLY WEEKLY UNITED AT LEAST WEEKLY UNITED AT LEAST WEEKLY WEEKLY WEEKL

CONSTRUCTION SITE WASTE MUST BE PROPERLY HANAGED NICLIONG DISCARDING BUILDING MATERIALS, CONCRETE TRUCK WASHOUT, CHEMICALS, LITTER AND SANTARY WASTE AT THE CONSTRUCTION SITE.

ACTIVITIES MUST BE CONDUCTED SO AS TO MINIMIZE THE POTENTIAL TRANSFER OF AQUATIC INVASIVE SPECIES (ZEBRA MUSSELS, EURASION WATERMILLFOL. ETC.) TO THE EXTENT POSSIBLE

DEVELOPER

LAKE WEST DEVELOPMENT CO., LLC.

15400 HIGHWAY 7 MINNETONKA, MN 55345 TEL (952)920-3000

MUNICIPALITY

City of minnetonka

PROJECT SAVILLE WEST

1ST ADDITION MINNETONKA, MN

SHEET INDEX

CIVIL TITLE SHEET
EXISTING CONDITIONS
GRADING AND EROSION CONTRO
STORMMATER DETAILS
CIVIL CONSTRUCTION DETAILS
CIVIL CONSTRUCTION DETAILS
TREE PRESERVATION PLAN (NOW
TREE PRESERVATION TABLE
TREE PRESERVATION TABLE
TREE PRESERVATION TABLE
TREE PRESERVATION TABLE

REVISION HISTORY

28 MAR 2017 BT ADDITION CITY COPPINITS
OF ARR 2017 WATERSHED REVISIONS
10 MAY 2017 WATERSHED REVISION §2
25 MAY 2017 WATERSHED REVISION §3
07 AUG 2017 BT ADDITION CITY COTTENTS

CERTIFICATION

PLUL C MORR

WATERSHED SUBMITTAL

11-21-2018

LANDFORM

Fax: 612-252-9077 Web: landform.net

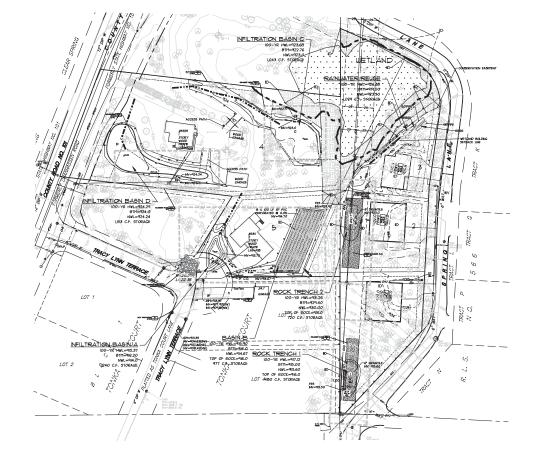
Suite 513

FILE NAME

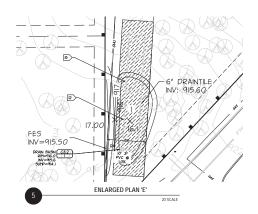
GRADING, DRAINAGE AND EROSION CONTROL C3.1

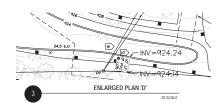
SHEET NO. 3/11

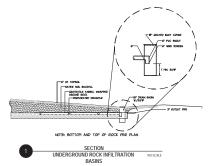
50

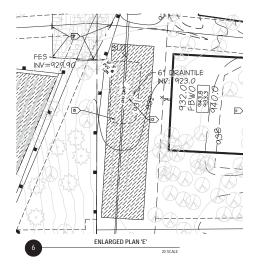


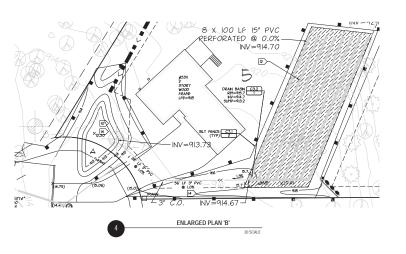
Know what's BelOW. Call before you dig.













DEVELOPER

LAKE WEST DEVELOPMENT CO., LLC. 15400 HIGHWAY 7 MINNETONKA, MN 55345 TEL (952)930-3000

City of minnetonka

PROJECT **SAVILLE WEST 1ST ADDITION** MINNETONKA, MN

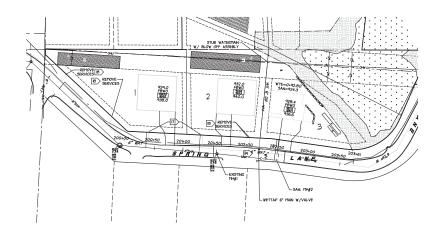
	SHEET INDEX	
HEET	TITLE	
0.1	CIVIL TITLE SHEET	
1.1	EXISTING CONDITIONS	
3.1	GRADING AND EROSION CONTROL PLAN	
3.2	STORMWATER DETAILS	
7.1	CIVIL CONSTRUCTION DETAILS	
7.2	CIVIL CONSTRUCTION DETAILS	
1.1	TREE PRESERVATION PLAN (NORTH)	
1.2	TREE PRESERVATION PLAN (SOUTH)	
1.3	TREE PRESERVATION TABLE	
1.4	TREE PRESERVATION TABLE	
1.5	TREE PRESERVATION TABLE	

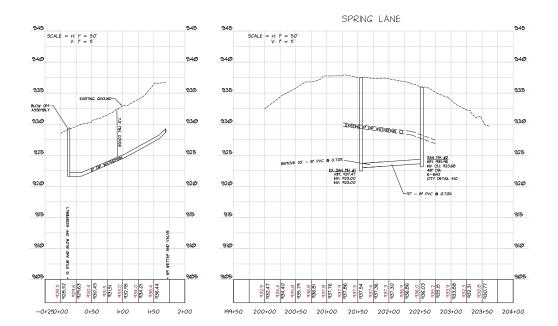
WATERSHED SUBMITTAL 11-21-2018

Tel: 612-252-9070 Fax: 612-252-9077 Web: landform.net 105 South Fifth Avenue Suite 513

FILE NAME

stormwater DETAIL C3.2





- CONTACT UTILITY SERVICE PROVIDERS FOR FIELD LOCATION OF SERVICES 72 HOURS PRIOR TO BEGINNING.
- COORDINATE WITH PRIVATE UTILITIES TO PROVIDE ELECTRIC, NATURAL GAS, AND COMMUNICATIONS SERVICES TO LOTS.
- PROVIDE HEARS AND MEASURES TO PROTECT ADJACENT PROPERTY FROM DAMAGE DURING UTILITY INSTALLATION.
- ADJUST STRUCTURES TO FINAL GRADE WHERE DISTURBED. COMPLY WITH REQUIREMENTS OF UTILITY. MEET REQUIREMENTS FOR TRAFFIC LOADING IN PAVED AREAS.
- 7. INSTALL TRACER WIRE WITH ALL NON-CONDUCTIVE UTILITIES.

- IO. MANTAIN 7.5 FEET OF COVER ON WATER.
- CONTACT CITY OF MINIETONIA PUBLIC WORKS AT 952-988-8400 FOR FLUSHING AND PRESSURE TEST INSPECTIONS.
- CATCH BASNS IN CURB AND GUTTER ARE SUMPED I INCH BELOW THE GUTTER GRADE. REFER TO DETAIL 4 ON SHEET C7.2.
- 4. CENTER POINT ENERGY WILL FURNISH AND INSTALL GAS SERVICE PPING FROM THE MANLANE TO THE METER AND THE METER. GAS SERVICE FROM THE METER SHALL BE INSTALLED BY THE MECHANICAL CONTRACTOR.
- 15. CONTRACTOR TO POTHOLE ALL UTLITY CROSSINGS PRIOR TO CONSTRUCTION OF NEW UTLITIES TO VERFY DEPTHS OF EXISTING LINES, CONTACT ENGINEER IMPEDIATELY IF ANY CONFLICTS ARE DISCOVERED.
- THE WATER DISTRIBUTION SYSTEM SHALL BE DISN'FECTED PER MINIESOTA RULES, PART 4715,2250.
- 7 FELD VERIFY SANTARY AND WATER SERVICES
- (B) REMOVE WATER SERVICE BACK TO THE MAIN TURN OFF CORP STOP, REMOVE SANTARY SERVICE BACK TO THE MAIN AND CUT OUT WYE AND SLEEVE
- THE DEVELOPER WILL DO A FULL WIDTH PATCH OF THE SPRING LANE AFTER UTILITY IMPROVEMENTS HAVE BEEN MADE

LAKE WEST DEVELOPMENT CO., LLC.

15400 HIGHWAY 7 MINNETONKA, MN 55345

MUNICIPALITY City of minnetonka

PROJECT **SAVILLE WEST**

1ST ADDITION MINNETONKA, MN

SHEET INDEX

REVISION HISTORY

CERTIFICATION

QUE CAROLA

IF THE SIGNATURE, SEAL OR FOUR LINES DIRECTLY ABOVE ARE NOT VISIBLE, THIS SHEET HAS BEEN REPRODUCED BEYOND INTENDED READMENTY AND IS NO LONGER A VALID DOCUMENT PLEASE CONTA

WATERSHED SUBMITTAL

11-21-2018

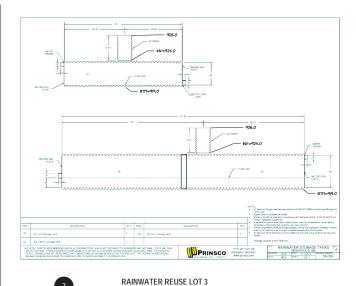
LANDFORM

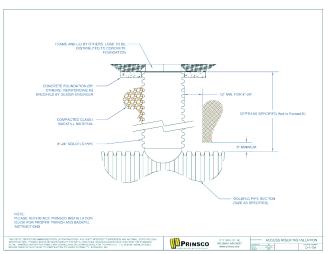
Suite 513

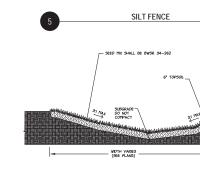
Tel: 612-252-9070 Fax: 612-252-9077 Web: landform.net

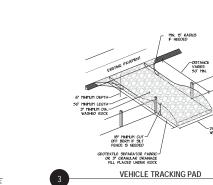
C401LWD001.DWG












2X3 HDPE FRAME INSERT - DESIGNED FOR NEENAH R-3067 OR R-3290 SERIES INFRASAFE — 2'x3' DEBRIS COLLECTION DEVICE AS INNUMENTAL SOSTIONS
ALTERNATIVE ALLOWED AS APPROVED BY PERITITING AUTHORITES

INLET PROTECTION 2'x3'



(1) 6.5" STEEL T-POST, 1.25 B/LF, POSITION AT DRIPLINE.

(2) ORANGE, POLYETHYLENE SAFETY NETTING. THREE TES PER

TREE PROTECTION

REVISION HISTORY

DEVELOPER LAKE WEST DEVELOPMENT CO., LLC. 15400 HIGHWAY 7 MINNETONKA, MN 55345 TEL (952)930-3000 MUNICIPALITY

minnetonka PROJECT **SAVILLE WEST 1ST ADDITION**

MINNETONKA, MN SHEET INDEX

City of

WATERSHED SUBMITTAL

11-21-2018

RAINWATER REUSE LOT 3

INFILTRATION BASINS (TYP.)

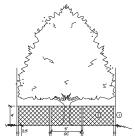
MODE FLI STEEN GEST, DES STEEN GEST, DESAMI STEEN GEST, DESAMI LOCATION OF SILT FONCE #T TOO OF READWAY EMBARRIES SHOW LINEAR SETTLES A THE TOPOSAP SCIDENT COMO.

NO SCALE

minnetonka MINIMUM STANDARD STREET SECTION STANDARD STREET SECTION

NO SCALE

NO SCALE

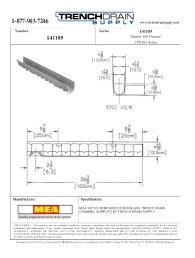


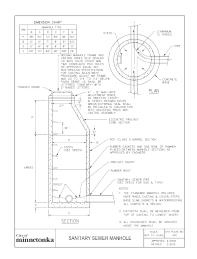
Tel: 612-252-9070 Fax: 612-252-9077 Suite 513

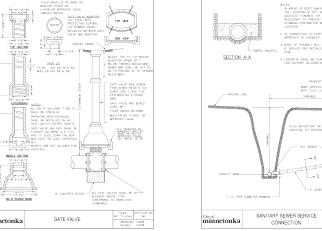
C701LWD001.DWG

NO SCALE

NO SCALE








SANITARY SEWER SERVICE CONNECTION


TRENCH DRAIN NO SCALE

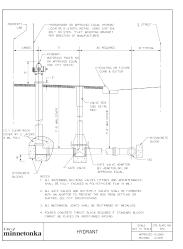
STANDARD SANITARY SEWER MANHOLE NO SCALE **GATE VALVE**


NO SCALE

NO SCALE

















REVISION HISTORY CERTIFICATION QUE CAROLA WATERSHED SUBMITTAL 11-21-2018 LANDFORM

DEVELOPER LAKE WEST DEVELOPMENT CO., LLC. 15400 HIGHWAY 7 MINNETONKA, MN 55345

MUNICIPALITY

minnetonka PROJECT SAVILLE WEST

1ST ADDITION

MINNETONKA, MN SHEET INDEX

Fax: 612-252-9077

C702LWD001.DWG

CONSTRUCTION DETAILS

Suite 513

FILE NAME

City of



ALL TREES TO BE REMOVED FALL WITHIN THE CITY OF MINIETONICA'S RASIC TOPE DEMOVAL ADEA

LOTS I-3 ARE TO BE CUSTOM GRADED.
DEMOLITION X'S SHOWN ARE FOR CALCULATION PURPOSES ONLY

LAKE WEST DEVELOPMENT CO., LLC.

15400 HIGHWAY 7 MINNETONKA, MN 55345 TEL (952/930-3000

City of minnetonka

PROJECT

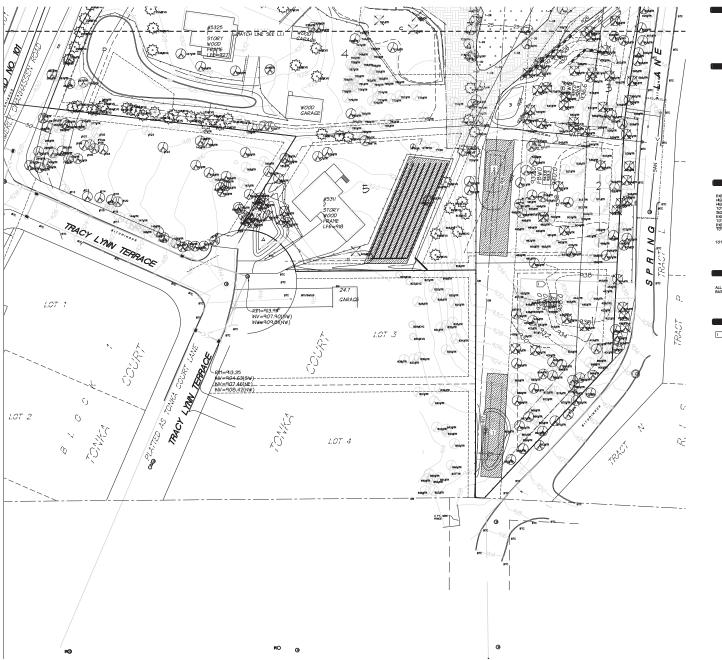
SAVILLE WEST **1ST ADDITION** MINNETONKA, MN

SHEET INDEX

WATERSHED SUBMITTAL

11-21-2018

TREE PRESERVATION PLAN



LAKE WEST DEVELOPMENT CO., LLC.

15400 HIGHWAY 7 MINNETONKA, MN 55345 TEL (952/930-3000

©tty of minnetonka PROJECT

SAVILLE WEST **1ST ADDITION** MINNETONKA, MN

SHEET INDEX

TOTAL HIGH PRIORITY TREES TO BE IMPACTED:

WATERSHED SUBMITTAL

11-21-2018

TREE PRESERVATION PLAN

Know what's BeloW. Call before you dig.



Minutes: Monday, November 19, 2018

RPBCWD Citizen's Advisory Committee Monthly Meeting Location: RPBCWD offices: 18681 Lake Street, Chanhassen

CAC Members

Jim Boettcher	Р	Curt Kobilarcsik	Resigned	Marilynn Torkelson	Р
Paul Bulger	Р	Matt Lindon	Р	Lori Tritz	Р
Anne Deuring	Р	Sharon McCotter	Р		
Peter Iverson	Р	Joan Palmquist	E		

Others

Michelle Jordan	RPBCWD staff	Р
Dick Ward	RPBCWD Board Member	P

I. Opening

- A. Call CAC meeting to Order: President Paul Bulger called the meeting to order at 6:04 p.m.
- **B.** Attendance: As noted above. Curt has resigned because his life is too busy. A subcommittee to organize an exit interview will be discussed at the December meeting.
- C. Matters of general public interest: None
- **D. Approval of Agenda:** Sharon moved and Lori seconded to approve the agenda. Motion carried.
- **E. Approval of October 15, 2018 CAC Meeting Minutes**: Lori moved and Sharon seconded to approve the minutes. Motion carried.
- II. Staff Report: Michelle Jordan reported CAC applications are due Dec. 20. Appointments will be made in January with an orientation also in January. Reapplicants may submit a previous year's application by just letting Michelle know. The application is now on the website. A volunteer appreciation gathering will be held on Dec 13 at Staring Lake Outdoor Center with bonfire and an owl. The web site has been getting some feedback. Continue to send feedback to Michelle. The Adopt-a-Drain is finally happening in the spring. An information session on zebra mussels is on Dec. 12 from 6:30 7:30 with the DNR, U of M, and various Cities represented.

III. Old Business

- **A.** Updates from subcommittees as available.
 - 1. Sharon provided excellent notes on the Chanhassen fall cleanup including tips for next year.
- Board Meeting of November 7, 2018: Paul reported the Board of Managers discussed CAC applications and decided to keep it at 12 members. The quorum requirement is actually not a requirement for the CAC however our bylaws have the language. If we don't want to have the quorum as a requirement, we would need to amend our bylaws.
- **C.** Jim mentioned the RPBCWD made the National Geographic, specifically the Lotus Lake Alum treatment. Jim also mentioned how dock service providers are notorious for spreading aquatic invasives, despite their professional training.

IV. New Business

- **A. Cost Share Program** Restructure and update guidelines. Michelle led a discussion based on materials that had been emailed to us ahead of time
 - 1. Proposed Timeline The hope is to open cost share applications in February. Realistically it may be March with deadlines in April and June. Discussion included: the sense that it was a very ambitious timeline given the scope of what we would like to do, but we don't want to hold up projects. We would like to encourage properties to implement phased projects: starting with simple projects and building to full site projects, but developing an application and supporting information would take more time.

We added some tasks to the timeline: a list of tools and resources to help with application process, i.e. site plan drawing app, plant lists, cost calculator, designers who specialize in water

resource projects, self-evaluation tool, tools families can do together. Michelle asked us to send her tools and resources that we like.

Board requested a workshop before January meeting.

2. Responses to "What is the need"

a. We felt Michelle accurately reflected our responses with the 4 themes 1) Demonstration projects, 2) Water quality/quantity improvement, 3) Change mindset/habits, and 4) Education/awareness. Discussion included: Shouldn't water quality be an even higher goal? Changing mindsets will result in water quality. Changing mindsets is hard; we need to engineer clean water. Paying for projects could be the carrot that gets the minds changed.

3. Responses to "Fullest potential"

Again, Michelle accurately categorized our responses into 4 themes: 1) a community of action, 2) behaviors are normalized, 3) easy/user friendly, 4) quantifiable results.
 Discussion included: Concerned about fair, equitable distribution of funds.

4. Responses to "Important projects"

a. Michelle found 6 themes in our responses: 1) maintenance, 2) turf related, 3) Infiltration practices, 4) Restoration, 5) Beyond individuals, 6) Re-use. Discussion included: hope that reuse doesn't get lost because it scored lower than the others. Often it is larger organizations than can implement reuse projects, but homeowners can install rain barrels. Overall objective: projects that merge education/awareness with cost share program. A good example is the Sustainable Eden Prairie program which educates and saves money. https://www.edenprairie.org/community/sustainable-eden-prairie. It is very important that when we are listing eligible projects that we leave space for innovation.

5. How does the existing cost share program synch up with the 10-year plan?

a. Quite well but it is missing chloride reduction projects (S12), habitat protection (S3), bioengineering shorelines (S7). And for some reason, at this point, we talked about encouraging young people becoming involved in projects: Challenge grants for scouts, Destination Imagination (We have ideas for real projects), and senior capstone projects. Michelle added that we are hoping to do communications better, i.e. a website map that pinpoints all projects and is interactive.

6. Existing program

- a. **What is getting in the way?** Calculating phosphorous is laborious; not knowing how to maintain projects; timing; slow, transparency; insufficient expert guidance
- b. **What do we want to know?** Gathering stories of the myriad approaches, e.g. Matt's Story, Sharon's Story, etc.
- c. **What is missing?** Cost share for maintenance; live chat? Add pictures of eligible projects; cost calculator
- d. We like online application as opposed to paper. There is an opportunity for clicking on definitions and resources. Give opportunity to print paper copy prior to filling in online.
- 7. **Draft survey questions**: Michelle will email us draft questions for survey.
- 8. **Cost Share Programs in Other Watershed Districts**: We will review on our own and send ideas to Michelle.
- 9. Send Michelle all thoughts on anything.

V. Upcoming Events

- A. RPBCWD Board of Managers meeting December 5 at 7:00 pm, 18681 Lake Drive East
- B. Zebra Mussel info meeting December 12 from 6:30 7:30
- C. Volunteer gathering Dec 13 at Staring Lake Outdoor Center 6:30-7:30
- D. RPBCWD CAC meeting December 17 at 6:00 pm, 18681 Lake Drive East

- E. District is closed on November 23, 2018
- F. Minnesota Association of Watershed District Annual Meeting, November 29 December 1, Alexandria, MN (Marilyn and Joanne representing the CAC)

VI. Topics for next month

- A. Exit interviews from past members
- B. MAWD recap
- C. Cost share (big chunk; Michelle will share her frustrations/aggravations with existing program so we can make sure to address in revised program)
- D. CAC topic calendar resurrection
- E. Lori mentioned the EP Conservation district is likely picking the theme of "water" for next year, would like to possibly do joint projects with RPBCWD.
- VII. Adjourn CAC meeting: Motion to adjourn by Sharon with second by Jim. Motion carried. Meeting adjourned at 8:33 pm.



November 27, 2018

Claire Bleser District Administrator Riley Purgatory Bluff Creek Watershed District 18681 Lake Drive E. Chanhassen, Minnesota 55317

Dear Claire:

Enclosed please find the checks and Treasurer's Report for Riley Purgatory Bluff Creek Watershed District for the one month and ten months ending October 31, 2018.

Please examine these statements and if you have any questions or need additional copies, please call me.

Sincerely,

REDPATH AND COMPANY, LTD.

West Als

Mark C. Gibbs, CPA

Enclosure



To The Board of Managers Riley Purgatory Bluff Creek Watershed District 18681 Lake Drive E. Chanhassen, Minnesota 55317

Accountant's Opinion

The Riley Purgatory Bluff Creek Watershed District is responsible for the accompanying October 31, 2018 Treasurer's Report in the prescribed form. We have performed a compilation engagement in accordance with the Statements on Standards for Accounting and Review promulgated by the Accounting and Review Services Committee of AICPA. We did not audit or review the Treasurer's Report nor were we required to perform any procedures to verify the accuracy or completeness of the information provided by the Riley Purgatory Bluff Creek Watershed District. Accordingly, we do not express an opinion, a conclusion, nor provide any form of assurance on the Treasurer's Report.

Reporting Process

The Treasurer's Report is presented in a prescribed form mandated by the Board of Managers and is not intended to be a presentation in accordance with accounting principles generally accepted in the United States of America. The reason the Board of Managers mandates a prescribed form instead of GAAP (Generally Accepted Accounting Principles) is this format gives the Board of Managers the financial information they need to make informed decisions as to the finances of the watershed.

GAAP basis reports would require certain reporting formats, adjustments to accrual basis and supplementary schedules to give the Board of Managers information they need, making GAAP reporting on a monthly basis extremely cost prohibitive. An independent auditing firm is retained each year to perform a full audit and issue an audited GAAP basis report. This annual report is submitted to the Minnesota State Auditor, as required by Statute, and to the Board of Water and Soil Resources.

The Treasurer's Report is presented on a modified accrual basis of accounting. Expenditures are accounted for when incurred. For example, payments listed on the Cash Disbursements report are included as expenses in the Treasurer's Report even though the actual payment is made subsequently. Revenues are accounted for on a cash basis and only reflected in the month received. and Company, LH.

REDPATH AND COMPANY, LTD.

St. Paul, Minnesota November 27, 2018

RILEY PURGATORY BLUFF CREEK WATERSHED DISTRICT

Treasurers Report

October 31, 2018

REPORT INDEX

Page #	Report Name	
1	Cash Disbursements	
2	Fund Performance Analysis – Table 1	
3	Multi-Year Project Performance Analysis – Table 2	
4	Balance Sheet	
5	Klein Bank VISA Activity	

RILEY PURGATORY BLUFF CREEK WATERSHED DISTRICT Cash Disbursements October 31, 2018

Accounts Payable:

Check #	Payee	Amount
4637	Barr Engineering	44,497.47
4638	CenterPoint Energy	194.50
4639	CenturyLink	122.63
4640	Coverall of the Twin Cities	267.37
4641	Jill S. Crafton	1,644.42
4642	CSM Financial, LLC	7,353.70
4643	EPR Properties	215,410.00
4644	HDR Engineering, Inc.	2,572.14
4645	HealthPartners	4,455.79
4646	Amy Herbert, LLC	1,416.00
4647	Iron Mountain	89.95
4648	Landbridge Ecological Services	5,926.50
4649	League of MN Cities Trust	797.00
4650	Limnotech	461.65
4651	Lincoln National Life Insurance	448.21
4652	Kelly Lindstrom	3,000.00
4653	Metro Sales, Inc.	476.22
4654	Peterson Companies	488,992.10
4655	Purchase Power	452.06
4656	Redpath & Company	1,524.00
4657	RMB Environmental Laboratories	1,443.00
4658	Smith Partners	12,859.14
4659	Southwest News Media	315.56
4660	SRF	1,929.18
4661	Three Rivers Park District	280.00
4662	Wenck, Inc.	1,892.50
		,
4663 4664	Xcel Energy	402.99 309.31
4004	David Ziegler	
	Total Accounts Payable:	\$799,533.39
Payroll Disbursements:		
	Payroll Processing Fee	177.57
	Employee Salaries	31,223.54
	Employer Payroll Taxes	2,893.77
	Employer Benefits (H.S.A. Match)	525.00
	Employee Benefit Deductions	(396.26)
	Staff Expense Reimbursements	148.64
	PERA Match	2,087.51
	Total Payroll Disbursements:	\$36,659.77
Check #4643	Escrow Refund	(215,410.00)
EFT	Klien Bank - VISA	6,111.87
TOTAL DISBURSEMENT	S:	\$626,895.03

Memos

The 2018 mileage rate is 54.5 per mile. The 2017 rate was .53.5. Klein Bank VISA will be paid on-line.

RILEY PURGATORY BLUFF CREEK WATERSHED DISTRICT Fund Performance Analysis - Table 1 October 31, 2018

	2018 Budget	Fund Transfers	Revised 2018 Budget	Current Month	Year-to-Date	Year-to Date Percent of Budget
REVENUES	2018 Buuget	Fullu Hallstels	2018 Buuget			
Plan Implementation Levy	\$3,420,000.00		\$3,420,000.00	22.31	1,900,951.11	55.58%
Permit	20,000.00		20,000.00	3,260.00	52,061.50	260.31%
Grant Income	373,175.00		373,175.00	-	10,488.27	2.81%
Data Collection Income	-		-	-	171.78	
Other Income	-		-	800.00	20,833.05	
Investment Income	-		-	1,492.91	25,646.39	
Past Levies	1,736,968.00		1,736,968.00	-	-	0.00%
Partner Funds	445,000.00		445,000.00			0.00%
TOTAL REVENUE	\$5,995,143.00	\$0.00	\$5,995,143.00	\$5,575.22	\$2,010,152.10	33.53%
EXPENDITURES						
Administration						
Accounting and Audit	40,000.00		40,000.00	1,701.57	34,553.30	86.38%
Advisory Committees	4,000.00		4,000.00	-	1,311.46	32.79%
Insurance and bonds	12,000.00		12,000.00	797.00	20,862.00	173.85%
Engineering Services	103,000.00		103,000.00	8,338.50	79,051.92	76.75%
Legal Services	75,000.00		75,000.00	3,843.77	44,603.94	59.47%
Manager Per Diem/Expense	19,000.00		19,000.00	2,388.90	6,366.19	33.51%
Dues and Publications	8,000.00		8,000.00	-	8,439.00	105.49%
Office Cost	100,000.00		100,000.00	10,175.81	107,629.94	107.63%
Permit Review and Inspection	90,000.00		90,000.00	9,113.94	139,137.62	154.60%
Recording Services	15,000.00		15,000.00	1,416.00	6,179.25	41.20%
Staff Cost	434,000.00		434,000.00	17,193.31	360,234.59	83.00%
Subtotal	\$900,000.00	\$0.00	\$900,000.00	\$54,968.80	\$808,369.21	89.82%
Programs and Projects						
District Wide	0.552.00		0.662.00		24 204 04	255 020/
10-year Management Plan	9,662.00		9,662.00	476.00	34,301.91	355.02%
AIS Inspection and early response	75,000.00		75,000.00	476.93	29,821.55	39.76%
Cost-share	200,000.00		200,000.00	-	25,507.05	12.75%
Creek Restoration Action Strategies Phase	20,000.00		20,000.00	-	-	0.00%
Data Collection and Monitoring	180,000.00		180,000.00	23,408.67	145,664.05	80.92%
District Wide Floodplain Evaluation - Atlas 14/SMM model	30,000.00		30,000.00			0.00%
Education and Outreach	115,000.00		115,000.00	14,490.37	90,922.95	79.06%
Plant Restoration - U of M	40,000.00		40,000.00	-	15,457.77	38.64%
Repair and Maintenance Fund *	177,005.00	(177,005.00	-	-	0.00%
Survey and Analysis Fund *	13,464.00	(13,464.00)	-		-	
Wetland Management*	150,000.00		150,000.00	3,123.77	28,657.73	19.11%
District Groundwater Assessment	-		-	-	166.38	
Groundwater Conservation*	130,000.00		130,000.00	-	-	0.00%
Lake Vegetation Implementation	75,000.00		75,000.00	-	17,368.26	23.16%
Opportunity Project*	100,000.00		100,000.00	-	-	0.00%
TMDL - MPCA	10,000.00	22 002 00	10,000.00	-	-	0.00%
Stormwater Ponds - U of M Subtotal	\$1,325,131.00	\$8,628.00	22,092.00 \$1,333,759.00	\$41,499.74	\$387,867.65	0.00% 29.08%
Bluff Creek	\$1,323,131.00	38,028.00	\$1,333,735.00	341,433.74	3387,807.03	29.00%
Bluff Creek Tributary*	236,741.00		236,741.00	4,927.46	35,608.90	15.04%
Chanhassen High School *	282,478.00		282,478.00	243,798.19	338,617.29	119.87%
Subtotal	\$519,219.00	\$0.00	\$519,219.00	\$248,725.65	\$374,226.19	72.07%
Riley Creek						
Lake Riley - Alum Treatment*	22,424.00		22,424.00	-	17,423.96	77.70%
Lake Susan Improvement Phase 1 *	7,106.00		7,106.00	-	-	0.00%
Lake Susan Water Quality Improvement Phase 2 *	353,365.00	100,000.00	453,365.00	260,908.28	536,343.21	118.30%
Rice Marsh Lake in-lake phosphorus load	150,000.00		150,000.00	946.25	75,552.84	50.37%
Riley Creek Restoration (Reach E and D3) *	1,427,987.00		1,427,987.00	6,489.38	116,983.45	8.19%
Subtotal	\$1,960,882.00	\$100,000.00	\$2,060,882.00	\$268,343.91	\$746,303.46	36.21%
Purgatory Creek Fire Station 2 (Eden Prairie)	100,262.00		100,262.00	1,929.18	101,216.18	100.95%
Purgatory Creek Rec Area- Berm/retention area - feasibility/design	50,000.00		50,000.00	1,323.18	101,210.18	0.00%
Lotus Lake in-lake phosphorus load control	345,000.00		345,000.00	946.25	238,761.94	69.21%
Lotus Lake in-lake phosphorus load control Lotus Lake - Feasability Phase 1	18,802.00		18,802.00	340.23	230,701.94	0.00%
Purgatory Creek at 101*	246,259.00	(100,000.00)	146,259.00	-	24 240 20	16.58%
Silver Lake Restoration - Feasibility Phase 1	11,003.00	(100,000.00)	11,003.00	1,932.00	24,249.38 9,944.50	90.38%
Scenic Heights	208,957.00		208,957.00	6,504.00	97,258.32	90.38% 46.54%
Hyland Lake in-lake phosphorus load control	20,000.00		20,000.00	0,304.00	J1,230.32 -	0.00%
				2 045 50	2 0/15 50	
Duck Lake watershed load Subtotal	\$1,220,283.00	(\$100,000.00)	\$1,120,283.00	2,045.50 \$13,356.93	2,045.50 \$473,475.82	0.93% 42.26%
Reserve	\$99,628.00	(\$8,628.00)	91,000.00			0.00%
TOTAL EXPENDITURE	\$6,025,143.00	\$0.00	\$6,025,143.00	\$626,895.03	\$2,790,242.33	46.31%
EXCESS REVENUES OVER (UNDER) EXPENDITURES	(\$30,000.00)	\$0.00	(\$30,000.00)	(\$621,319.81)	(\$780,090.23)	
	,		,	. ,	,,	

^{*}Denotes Multi-Year Project - See Table 2 for details

RILEY PURGATORY BLUFF CREEK WATERSHED DISTRICT Muti-Year Project Performance Analysis - Table 2 October 31, 2018

Programs and Projects District Wide 10-year Management Plan District Wide Floodplain Evaluation - Atlas 14/SMM model	\$187,000.00 30,000.00 202,005.00	District funds \$187,000.00	Partner Fund	Grants	10/31/18	To-Date	Costs	Remaining
District Wide 10-year Management Plan District Wide Floodplain Evaluation - Atlas 14/SMM model	30,000.00							
10-year Management Plan District Wide Floodplain Evaluation - Atlas 14/SMM model	30,000.00							
District Wide Floodplain Evaluation - Atlas 14/SMM model	30,000.00							
,	•		-	-	-	34,301.91	\$211,640.00	(\$24,640.00)
	202 005 00	30,000.00	-	-	-	-	-	30,000.00
Repair and Maintenance Fund	202,003.00	177,005.00	-	-	-	-	25,000.00	177,005.00
Survey and Analysis Fund	23,792.00	23,792.00	-	-	-	-	23,792.00	-
Wetland Management	150,000.00	150,000.00	-	-	3,123.77	28,657.73	28,657.73	121,342.27
Groundwater Conservation	130,000.00	130,000.00	-	-	-	-	-	130,000.00
Opportunity Project*	100,000.00	100,000.00	-	-	-	-	-	100,000.00
Stormwater Ponds - U of M	64,092.00	22,092.00	42,000.00			-		64,092.00
Subtotal	\$886,889.00	\$819,889.00	\$42,000.00	\$0.00	\$3,123.77	\$62,959.64	\$289,089.73	597,799.27
Bluff Creek								
Bluff Creek Tributary*	292,362.00	242,362.00	50,000.00	-	4,927.46	35,608.90	90,230.36	202,131.64
Chanhassen High School *	368,000.00	118,000.00	50,000.00	200,000.00	243,798.19	338,617.29	449,139.16	(81,139.16)
Subtotal	\$660,362.00	\$360,362.00	\$100,000.00	\$200,000.00	\$248,725.65	\$374,226.19	\$539,369.52	\$120,992.48
Riley Creek						,		
Lake Riley - Alum Treatment 1st dose *	260,000.00	260,000.00	-	-	-	17,423.96	254,999.83	5,000.17
Lake Susan Improvement Phase 1 *	275,000.00	275,000.00	-	-	-	-	267,894.28	7,105.72
Lake Susan Water Quality Improvement Phase 2 *	662,491.00	330,000.00	99,091.00	233,400.00	260,908.28	536,343.21	646,377.63	16,113.37
Rice Marsh Lake in-lake phosphorus load	150,000.00	150,000.00	-	-	946.25	75,552.84	75,552.84	74,447.16
Riley Creek Restoration (Reach E and D3) *	1,565,000.00	1,265,000.00	300,000.00		6,489.38	116,983.45	178,209.05	1,386,790.95
Subtotal	\$2,912,491.00	\$2,280,000.00	\$399,091.00	\$233,400.00	\$268,343.91	\$746,303.46	\$1,423,033.63	\$1,489,457.37
Purgatory Creek								
Fire Station 2 (Eden Prairie)	139,287.00	20,000.00	20,000.00	99,287.00	1,929.18	101,216.18	120,241.54	19,045.46
Purgatory Creek Rec Area- Berm/retention area - feasibility/design	50,000.00	50,000.00	-	-	-	-	-	50,000.00
Lotus Lake in-lake phosphorus load control	345,000.00	345,000.00	-	-	946.25	238,761.94	238,761.94	106,238.06
Purgatory Creek at 101*	561,094.00	561,094.00	-	-	-	24,249.38	439,084.98	122,009.02
Scenic Heights	260,000.00	165,000.00	45,000.00	50,000.00	8,549.50	99,303.82	150,346.76	109,653.24
Duck Lake watershed load	220,000.00	220,000.00					-	220,000.00
Subtotal	\$1,575,381.00	\$1,361,094.00	\$65,000.00	\$149,287.00	\$11,424.93	\$463,531.32	\$948,435.22	\$626,945.78
Total Multi-Year Project Costs	\$6,035,123.00	\$4,821,345.00	\$606,091.00	\$582,687.00	\$531,618.26	\$1,647,020.61	\$3,199,928.10	\$2,835,194.90

Riley Purgatory Bluff Creek Watershed District Balance Sheet As of October 31, 2018

ASSETS

Current Assets

General Checking-Klein	\$994,195.36
Checking-Klein/BMW	1,307,940.90
Investments-FMV	2,580.73
Investments-Standing Cash	1,069.66
Investments-Wells Fargo	3,161,548.17
Accrued Investment Interest	8,670.64
Due From Other Governments	135,536.00
Taxes Receivable-Delinquent	20,556.16
Pre-Paid Expense	49,450.82
Security Deposits	7,244.00

Total Current Assets: \$5,688,792.44

LIABILITIES AND CAPITAL

Current Liabilities

Accounts Payable	\$1,423,975.25
Retainage Payable	13,469.38
Salaries Payable	15,714.02
Permits & Sureties Payable	805,316.00
Deferred Revenue	20,556.16
Unavailable Revenue	6,666.16

Total Current Liabilities: \$2,285,696.97

Capital

Fund Balance-General	\$4,183,185.70
Net Income	(780,090.23)

Total Capital \$3,403,095.47

Total Liabilities & Capital \$5,688,792.44

RILEY PURGTORY BLUFF CREEK WATERSHED DISTRICT Klein Bank VISA Activity October 31, 2018

DATE	PURCHASED FROM	AMOUNT	DESCRIPTION	ACCOUNT #	RECEIPT
10/21/18	Verizon		Phone Service	10-00-4240	Y
10/25/18	MAWD		MAWD Conference	10-00-4800	Y
10/25/18	MAWD	,	MAWD Conference	10-00-4010	Y
10/25/18	MAWD		MAWD Conference	10-00-4265	Y
10/25/18	MAWD		MAWD Conference	10-00-4265	Y
11/07/18	Mariott Inner Harbor	845.26	Training & Education	10-00-4265	Y
		\$4,104.56	General Administration Total		
10/13/18	Crumb	140.97	MWS Tour	20-08-4260	N
10/18/18	Amazon	234.22	Outreach Supplies	20-08-4205	Y
10/26/18	Office Depot	390.82	Outreach Supplies	20-08-4205	Y
10/26/18	Office Depot	109.02	Software Purchase	20-05-4203	Y
10/29/18	Speedway	17.89	Gas for Vehicle	20-05-4322	Y
10/29/18	Best Buy	1,469.99	Offiice Supplies	20-05-4200	Y
10/30/18	Office Depot	638.76	Outreach Supplies	20-08-4205	Y
10/31/18	Hologram	50.00	Refill Account Balance	20-05-4201	Y
11/01/18	Speedway	31.67	Gas for Vehicle	20-05-4322	Y
11/02/18	Office Depot	10.68	Education Supplies	20-08-4205	Y
11/02/18	Amazon		Training & Education	20-13-4275	Y
11/02/18	Amazon		Field Supplies	20-05-4201	Y
11/03/18	Boris Chernin	38.41	Taxi Ride to Conference	20-08-4205	Y
11/03/18	GoPro	1,236.39	Outreach Supplies	20-08-4201	Y
11/04/18	Mariott Inner Harbor	22.32	Training & Education	20-08-4265	Y
11/04/18	Adobe	16.10	Computer Software	20-08-4203	Y
11/04/18	Mariott Baltimore F + B	5.00	Training & Education	20-08-4265	N
11/07/18	Delta		Baggage Fee	20-08-4265	Y
11/07/18	Yellow Cab of Balitmore	38.80	Training & Education	20-08-4265	N
11/09/18	National Camera Exchange		Outreach Supplies	20-08-4201	Y
					Y
		07.072.01	District Will To a l		
		\$6,052.81	District-Wide Total	1	
		\$10,157.37	GRAND TOTAL		



June 20, 2018

Claire Bleser Riley Purgatory Bluff Creek Watershed District 18681 Lake Drive East Chanhassen, MN 55317

Enclosed are two copies of our engagement letter for auditing services for the year ending December 31, 2018 for the Riley Purgatory Bluff Creek Watershed District.

Services

The scope of services are the same as for 2017 and are summarized as follows:

- Audit the basic financial statements of the Riley Purgatory Bluff Creek Watershed District as of and for the year ending December 31, 2018.
- Preparation, copying and binding of the Annual Financial Report.
- State Legal Compliance Audit.

Fees

We are proposing to complete the services described above for an estimated basic audit fee of \$14,250 and assisting with the GASB 68 (Pensions) workpaper preparation for an additional fee of \$550. This fee is based on anticipated cooperation from District personnel, their completion of the workpapers per the client to prepare list and the assumption that unexpected circumstances will not be encountered. If significant additional time is necessary, we will discuss it with you and arrive at a new estimate.

Upon the approval of this agreement by your Board and execution, please return one copy to our office and retain the other copy for your files. If you have any questions, please don't hesitate to call.

Sincerely,

REDPATH AND COMPANY, LTD.

Peggy A. Moeller, CPA

Regy Moeller



June 20, 2018

Claire Bleser Riley Purgatory Bluff Creek Watershed District 18681 Lake Drive East Chanhassen, MN 55317

We are pleased to confirm our understanding of the services we are to provide the Riley Purgatory Bluff Creek Watershed District for the year ended December 31, 2018. The scope of services includes the following:

- We will audit the financial statements of the governmental activities and each major fund, including the related notes to the financial statements, which collectively comprise the basic financial statements of Riley Purgatory Bluff Creek Watershed District as of and for the year ended December 31, 2018. Accounting standards generally accepted in the United States of America provide for certain required supplementary information (RSI), such as budgetary comparison schedules, to supplement the Riley Purgatory Bluff Creek Watershed District's basic financial statements. Such information, although not a part of the basic financial statements, is required by the Governmental Accounting Standards Board who considers it to be an essential part of financial reporting for placing the basic financial statements in an appropriate operational, economic, or historical context. As part of our engagement, we will apply certain limited procedures to the Riley Purgatory Bluff Creek Watershed District's RSI in accordance with auditing standards generally accepted in the United States of America. These limited procedures will consist of inquiries of management regarding the methods of preparing the information and comparing the information for consistency with management's responses to our inquiries, the basic financial statements, and other knowledge we obtained during our audit of the basic financial statements. We will not express an opinion or provide any assurance on the information because the limited procedures do not provide us with sufficient evidence to express an opinion or provide any assurance. The following RSI is required by U.S. generally accepted accounting principles and will be subjected to certain limited procedures, but will not be audited:
 - o Budgetary Comparison Schedule
 - o Schedule of Proportionate Share of Net Pension Liability
 - Schedule of Pension Contributions

The following other information accompanying the financial statements will not be subjected to the auditing procedures applied in our audit of the financial statements, and our auditor's report will not provide an opinion or any assurance on that other information:

- o Introductory section
- Other information section
- State Legal Compliance Audit
- Presentation of audit results at Board meeting (if requested)

Other Services

As part of this engagement we will also provide the following nonaudit services:

- Preparation, copying and binding of the Annual Financial Report.
- Assistance with GASB 68 workpaper preparation (Accounting and Financial Reporting for Pensions)

Audit Objectives

The objective of our audit is the expression of opinions as to whether your financial statements are fairly presented, in all material respects, in conformity with generally accepted accounting principles. Our audit will be conducted in accordance with auditing standards generally accepted in the United States of America and the minimum procedures for auditors as prescribed by M.S. 6.65, and will include tests of the accounting records and other procedures we consider necessary to enable us to express such opinions. We will issue a written report upon completion of our audit of Riley Purgatory Bluff Creek Watershed District's financial statements. Our report will be addressed to the Honorable Managers of the Riley Purgatory Bluff Creek Watershed District. We cannot provide assurance that unmodified opinions will be expressed. Circumstances may arise in which it is necessary for us to modify our opinions or add emphasis-of-matter or other-matter paragraphs. If our opinions are other than unmodified, we will discuss the reasons with you in advance. If, for any reason, we are unable to complete the audit, or are unable to form or have not formed opinions, we may decline to express opinions or may withdraw from this engagement.

<u>Audit Procedures – General</u>

An audit includes examining, on a test basis, evidence supporting the amounts and disclosures in the financial statements; therefore, our audit will involve judgment about the number of transactions to be examined and the areas to be tested. An audit also includes evaluating the appropriateness of accounting policies used and the reasonableness of significant accounting estimates made by management, as well as evaluating the overall presentation of the financial statements. We will plan and perform the audit to obtain reasonable assurance about

whether the financial statements are free of material misstatement, whether from (1) errors, (2) fraudulent financial reporting, (3) misappropriation of assets, or (4) violations of laws or governmental regulations that are attributable to the entity or to acts by management or employees acting on behalf of the entity.

Because of the inherent limitations of an audit, combined with the inherent limitations of internal control, and because we will not perform a detailed examination of all transactions, there is a risk that material misstatements may exist and not be detected by us, even though the audit is properly planned and performed in accordance with U.S. generally accepted auditing standards. In addition, an audit is not designed to detect immaterial misstatements, or violations of laws or governmental regulations that do not have a direct and material effect on the financial statements. However, we will inform the appropriate level of management of any material errors, fraudulent financial reporting, or misappropriation of assets that come to our attention. We will also inform the appropriate level of management of any violations of laws or governmental regulations that come to our attention, unless clearly inconsequential. Our responsibility as auditors is limited to the period covered by our audit and does not extend to any later periods for which we are not engaged as auditors.

Our procedures will include tests of documentary evidence supporting the transactions recorded in the accounts, and may include direct confirmation of receivables and certain other assets and liabilities by correspondence with selected individuals, funding sources, creditors, and financial institutions. We may request written representations from your attorneys as part of the engagement, and they may bill you for responding to this inquiry. At the conclusion of our audit, we will require certain written representations from you about the financial statements and related matters.

Audit Procedures – Internal Controls

Our audit will include obtaining an understanding of the entity and its environment, including internal control, sufficient to assess the risks of material misstatement of the financial statements and to design the nature, timing, and extent of further audit procedures. An audit is not designed to provide assurance on internal control or to identify deficiencies in internal control. Accordingly, we will express no such opinion. However, during the audit, we will communicate to management and those charged with governance internal control related matters that are required to be communicated under AICPA professional standards.

Audit Procedures – Compliance

As part of obtaining reasonable assurance about whether the financial statements are free of material misstatement, we will perform tests of the Riley Purgatory Bluff Creek Watershed District's compliance with the provisions of applicable laws, regulations, contracts, and agreements. However, the objective of our audit will not be to provide an opinion on overall compliance and we will not express such an opinion.

The Minnesota Legal Compliance Audit Guide for Political Subdivisions requires that we test whether the auditee has complied with certain provisions of Minnesota Statutes. Our audit will include such test of the accounting records and other procedures as we consider necessary in the circumstances.

Other Services

We will also assist in preparing the financial statements of Riley Purgatory Bluff Creek Watershed District in conformity with U.S. generally accepted accounting principles and assist with the preparation of workpapers relating to GASB 68 (pensions) based on information provided by you and provided by PERA. We will perform the services in accordance with applicable professional standards. The other services are limited to the financial statement services and GASB 68 workpaper assistance previously defined. We, in our sole professional judgement, reserve the right to refuse to perform any procedure or take any action that could be construed as assuming management responsibilities.

Management Responsibilities

Management is responsible for designing, implementing, and maintaining effective internal controls, relevant to the preparation and fair presentation of financial statements, that are free from material misstatements, whether due to fraud or error, including monitoring ongoing activities; for the selection and application of accounting principles; and for the preparation and fair presentation of the financial statements in conformity with U.S. generally accepted accounting principles.

Management is also responsible for making all financial records and related information available to us and for the accuracy and completeness of that information. You are also responsible for providing us with (1) access to all information of which you are aware that is relevant to the preparation and fair presentation of the financial statements, (2) additional information that we may request for the purpose of the audit, and (3) unrestricted access to persons within the government from whom we determine it necessary to obtain audit evidence.

Your responsibilities include adjusting the financial statements to correct material misstatements and confirming to us in the management representation letter that the effects of any uncorrected misstatements aggregated by us during the current engagement and pertaining to the latest period presented are immaterial, both individually and in the aggregate, to the financial statements taken as a whole.

You are responsible for the design and implementation of programs and controls to prevent and detect fraud, and for informing us about all known or suspected fraud affecting the government involving (1) management, (2) employees who have significant roles in internal control, and (3) others where the fraud could have a material effect on the financial statements. Your responsibilities include informing us of your knowledge of any allegations of fraud or

suspected fraud affecting the government received in communications from employees, former employees, regulators, or others. In addition, you are responsible for identifying and ensuring that the entity complies with applicable laws and regulations.

You agree to assume all management responsibilities for financial statement preparation services and any other nonattest services we provide; oversee the services by designating an individual, preferably from senior management, with suitable skill, knowledge, or experience; evaluate the adequacy and results of the services; and accept responsibility for them.

With regard to the electronic dissemination of audited financial statements, including financial statements published electronically on your website, you understand that electronic sites are a means to distribute information and, therefore, we are not required to read the information contained in these sites or to consider the consistency of other information in the electronic site with the original document.

Audit Administration, Fees and Other

We may from time to time, and depending on the circumstances, use third-party service providers in serving your account. We may share confidential information about you with these service providers, but remain committed to maintaining the confidentiality and security of your information. Accordingly, we maintain internal policies, procedures, and safeguards to protect the confidentiality of your personal information. In addition, we will secure confidentiality agreements with all service providers to maintain the confidentiality of your information and we will take reasonable precautions to determine that they have appropriate procedures in place to prevent the unauthorized release of your confidential information to others. In the event that we are unable to secure an appropriate confidentiality agreement, you will be asked to provide your consent prior to the sharing of your confidential information with the third-party service provider. Furthermore, we will remain responsible for the work provided by any such third-party service providers.

We understand that your employees will prepare all cash or other confirmations we request, and will locate any documents selected by us for testing.

Unless additional work is requested, or circumstances require additional work, we agree that our estimated basic audit fee for these services, including expenses (such as report reproduction, postage, etc.), will be \$14,250. We also agree that the basic fee for assistance with GASB 68 workpaper preparation will be \$550. Courier and confirmation fees are not included in the basic audit fee. Our invoices for these fees will be rendered each month as work progresses and are payable on presentation. In accordance with our firm policies, work may be suspended if your account becomes 120 days or more overdue and may not resumed until your account is paid in full. If we elect to terminate our services for nonpayment, our engagement will be deemed to have been completed upon written notification of termination, even if we have not completed our

Riley Purgatory Bluff Creek Watershed District Contract for Auditing Services Page 6

reports. You are obligated to compensate us for all time expended and to reimburse us for all out-of-pocket costs through the date of termination. The above fee is based on anticipated cooperation from your personnel, completion of workpapers per the client to prepare list by your personnel, and the assumption that unexpected circumstances will not be encountered during the audit. If significant additional time is necessary due to a change in scope of services or delays in receiving audit information requests, we will discuss it with you and arrive at a new fee estimate. Examples of an increase in the scope of service include additional audit procedures resulting from certain accounting issues or events, new contractual agreements, new accounting and auditing standards, legal requirements for new bond issues, if there is an indication of misappropriation or misuse of public funds, or difficulties encountered due to lack of accounting records, incomplete records, inaccurate records or turnover in Riley Purgatory Bluff Creek Watershed District's staff.

We appreciate the opportunity to be of service to the Riley Purgatory Bluff Creek Watershed District and believe this letter accurately summarizes the significant terms of our engagement. If you have any questions, please let us know. If you agree with the terms of our engagement as described in this letter, please sign the enclosed copy and return it to us.

Sincerely,

Pegyy Moeller

REDPATH AND COMPANY, LTD.

Peggy A. Moeller, CPA

PAM/aif

Response

This letter correctly sets forth the understanding of the Riley Purgatory Bluff Creek Watershed District:

Management signature:	Governance (Board) signature:		
Ву:	Ву:		
Title:	Title:		
Date:	Date:		

Riley Purgatory Bluff Creek Watershed District Contract for Auditing Services Page 7

Nonadalt Oct vices
The employee(s) assigned to oversee the nonaudit services is Claire Bleser unless indicated
below:
Employee (name and title):



18681 Lake Drive East Chanhassen, MN 55317 952-607-6512 www.rpbcwd.org

To: Board of Managers - Riley-Purgatory-Bluff Creek Watershed District

From: Claire Bleser, Administrator

Subject: Draft Minnetonka Water Resources management Plan

Date: Thursday, November 29, 2018

Background

In accordance with Minnesota Statutes section 103B.235, subdivision 3, Riley-Purgatory-Bluff Creek Watershed District (RPBCWD) staff have reviewed the City of Minnetonka's draft Water Resources Management Plan (WRMP) for conformity with RPBCWD's watershed management plan, *Planning for the Next Ten Years* (RPBCWD Plan), which was adopted in 2018. The WRMP is a substantial work, and reflects Minnetonka's longstanding commitment to understanding and addressing water-quality and flooding issues in the city. This memo presents staff's findings on the WRMP, and has been prepared in consultation with RPBCWD's engineering and legal advisers.

Notes pertaining to the WRMP in general and to issues of particular significance are provided first, followed by comments and notes on specific text, tables or figures in the WRMP. The memo identifies changes to the WRMP that must be made to conform to the RPBCWD Plan, which are <u>underlined</u>, and issues and observations the city should consider in finalizing the WRMP.

RPBCWD received the Metropolitan Council's October 26, 2018, comments on the WRMP and considered them in its review of the WRMP.

General Notes

- Compliance with state rule. The WRMP includes the provisions required by Minnesota Rules 8410.0160, though as noted this memo describes both required and suggested revisions and clarifications needed to hone the WRMP's compliance with state rule and statute, and conform to the RPBCWD Plan. Overall, the WRMP does a good job of providing a water management tool for the city to follow and implement over the next 10 years. It meets the requirements of Minnesota Rule 8410.0160 by including an executive summary, identifying water resource management objectives, identifying existing and proposed physical environment and land-use, providing a very good summary of the drainage characteristics for the major drainage areas within the city including drainage areas, runoff volumes, flow rates, identifying problem areas where the design standards are currently not being met, flood elevations, water quality modeling and recommendations for improvements to comply with current requirements.
- Baseline data update needed. Stormwater management, quantity and quality,
 presented in the WRMP is based on modeling completed for past city management

2

plans using the U.S. Weather Bureau's Technical Paper 40 precipitation data. RPBCWD has adopted the revised National Oceanic and Atmospheric Administration precipitation frequency estimates referred to as Atlas 14 for purposes of stormwater management. Table 6-2 identifies a task for updating the hydrology and hydraulic modeling of the city's existing and future stormwater infrastructure using Atlas 14 in 2018-2020. Further specification of the start and completion dates for this task must be provided. RPBCWD underscores the importance of current stormwater and flood modeling, and appreciates Minnetonka's commitment to completing the modeling update as soon as possible.

- **Funding**. In several places¹ the WRMP conditions the city's ability to achieve water-resource protection and improvement on the availability of the necessary resources. RPBCWD fully understands that raising and allocating funds to projects and programs is always a challenge for governmental entities, but the WRMP should make an unconditional commitment to implementation, which is required by state law Minnesota Statutes section 103B.235, subdivision 4.
- Regulatory Authority. The WRMP discusses allocation of regulatory authority in several different places² without articulating a clear and unambiguous determination as to whether the city or RPBCWD will exercise regulatory authority in the portion of the city within the Purgatory Creek watershed. The Executive Summary states that the city intends to "[a]quire and retain full permitting authority city-wide," but Table 6-2 states that the city will not update its ordinances (official controls) to provide protection of water resources and flood-risk mitigation equal to or more effective than RPBCWD's rules until 2020. But Appendix A (referenced as providing the framework for the city's regulatory program) does not include the detailed set of ordinance amendments that would be needed for RPBCWD to approve a plan under which the city would assume exercise of sole regulatory authority. The WRMP must be revised to provide a clear statement of the city's intent with regard to exercise of regulatory authority; the city must include such further provisions in the WRMP as are needed to clearly provide for implementation of its decision. (See also, please, Minnesota Rules 8410.0160, subpart 3(4), and the RPBCWD Plan, subsection 6.2.1, noting that local water management plans must include a definitive statement of a plan and structure for implementation of official controls to protect water resources and prevent flooding.)

It is not for RPBCWD to direct the city as to what its decision on this point should be. But the WRMP must be clear and complete, and RPBCWD recommends strongly that the city revise the WRMP for present purposes to state that RPBCWD will continue to exercise regulatory authority in accordance with Minnesota Statutes section 103B.211, subd. 1(a)(3)(ii) until such time as the city may decide to amend its plan to provide for exercise of sole regulatory authority. Further, the city is urged in making revisions to consider

In addition to the specific WRMP provisions discussed in this memo: Executive Summary, pp. vii, viii; policies 2.1.1, 2.1.5, 2.1.6, 2.1.10, 2.1.13, 2.1.16 and 2.1.17; subsection 4.2.3; Table 6-2; section 6.7; *Appendix A*, section 4.1 and subsection 4.2.3.

See, e.g., introduction to section 2.2; policy 2.1.9.

subsection 6.2.1 of the RPBCWD Plan, which provides a very specific framework to ensure that RPBCWD and the city maintain a cohesive and protective regulatory program, as well as specifics on local-water-plan elements needed for RPBCWD approval if the city later decides to exercise sole regulatory authority. The WRMP must not only commit to submitting ordinances for a determination by RPBCWD that they are at least as protective as RPBCWD rules, but also that they will be amended within six months of notice of amendment of the RPBCWD rules. The WRMP would also need to note that the plan and ordinances would have to provide that variances from standards adopted to achieve consistency with watershed organization rules will be provided to RPBCWD for review (when applicable to land within RPBCWD's jurisdiction).

Section 1.0 Introduction

1. Section 1.6 should recognize that the city has entered into a cooperative agreement with RPBCWD providing for property use, construction and maintenance for each of the Purgatory Creek restoration and Scenic Heights restoration projects.

Section 2.0 Goals and Polices

- Under policy 2.1.4 the WRMP states that the city will require development to comply with
 the conditions and policies of the National Pollutant Discharge Elimination System
 Municipal Separate Storm Sewer System permit surface water pollution prevention plan
 and the WRMP. Setting aside the uncertainty as to whether redevelopment (much more
 prevalent in the already fully developed city) would also be required to comply, the MS4
 SWPPP pertains to city operations and neither document can be enforced on landowners
 unless codified by the city.
- 2. Policy 2.1.28: If the city intends to exercise sole regulatory authority, it will need to amend its ordinances to require permanent recorded maintenance obligations on private properties hosting stormwater best management practices and wetland buffers.
- 3. Policy 2.3.13 includes a commitment to inspect Preserve-classified wetlands in the Bassett Creek watershed and attempt to control invasive species, but is silent on wetlands in the Purgatory Creek watershed. Please clarify why Preserve wetlands in RPBCWD's jurisdiction are not of equal importance for protection.
- 4. Policy 2.6.5 et seq.: Reference here and throughout in the plan to the Minnesota Pollution Control Agency's 2013 Construction Storm Water permit should be updated to reflect the MPCA's adoption of the updated permit in August 2018.
- 5. Policy 2.7.4 states that the city will continue to regulate to ensure erosion and sediment control, but commits only to ensuring consistency with state guidance, not RPBCWD standards.

Section 3.0 Physical Environment Inventory

1. Section 3.10.1.2 Wetland Classification – RPBCWD's wetland buffer rule is not referenced. A comparison of the city's Preserve and Manage 1-3 wetland classifications should be made here to RPBCWD's low, medium, high and exceptional classification system or completion of such comparison should be identified as a task in Table 6-2.

- 2. Table 3-22 includes a footnote reference to RPBCWD's updated hydrologic and hydraulic model, but the reference is not shown in the table. Please update the table to reflect the RPBCWD PCSWMM modeling completed in 2015 and/or the more recent modeling effort to address the Atlas 14 uncertainty in 2016. In addition, RPBCWD completed some coarse P8 modeling in Minnetonka as part of the 2016 Lotus, Silver, Duck, Round, Mitchell, Red Rock Use Attainability Analysis Update; Lake Idlewild and Staring Lake Use Attainability Analysis; and Lower Purgatory Creek Stabilization Study.
- 3. Figure 3-23 and impairment references reflect the 2016 impaired waters list. The figure and associated impairment should be updated to reflect the MPCA's 2018 impaired waters list.

Section 5.0 Assessment of Issues

- Section 5.2.5 suggests Purgatory Creek is not impaired. While this is true for the portion
 of the creek within Minnetonka, consider revising this section to acknowledge that the
 draft 2018 impaired waters (303(d)) list includes new impairments in Purgatory Creek
 downstream, below Staring Lake, for aquatic macroinvertebrate bioassessments and
 Escherichia coli. Please update the WRMP to reflect these new impairments.
- Section 5.3.4 must be updated to reference the recent PCSWMM modeling and floodplain mapping based on Atlas 14 precipitation amounts and associated uncertainties.
- 3. <u>Section 5.4.5 must be updated to remove "high-quality" as an issue for RPBCWD</u> because RPBCWD intends to protect all wetlands within the subject watersheds.
- 4. Section 5.5.4 should acknowledge RPBCWD's desire to improve the understanding of creek baseflow.
- 5. Section 5.8.4 should be undated to include groundwater-surface water impacts on wetlands.

Section 6.0 Implementation Program

 Section 6.2 states the city's dedication to addressing chloride contamination through attention to road-salt application rates and systems. This language could be expanded to include awareness of RPBCWD's chloride-management education and training efforts, as well as the chloride-use management requirement added to RPBCWD's rules in 2018.

2. Table 6-2

- a. RPBCWD includes projects to implement improvements to Purgatory Creek in the capital improvements program in the RPBCWD Plan. The city should consider clarifying, in Table 6-2, whether and how it wishes and anticipates working with RPBCWD to implement improvements to the creek.
- A line item should be added to Table 6-2, Implementation Program of the WRMP, for developing a model for the remaining areas within the Riley-Purgatory-Bluff Creek Watershed District that do not have P8 models developed.
- c. Table 6-2 states (as does policy 2.3.1) that the city will continue to serve as the Wetland Conservation Act Local Government Unit. At a minimum, the WRMP must address how the provisions of RPBCWD's Wetland and Creek Buffers Rule will be implemented when Minnetonka is rendering a WCA

determination. In particular, notwithstanding the difference between the wetland classifications used by the city³ and RPBCWD,⁴ RPBCWD's wetlands-buffer requirements⁵ are more protective than the city's ordinance,⁶ and the city does not presently require creek buffers, as RPBCWD does. (Reference also, please, policies 2.1.17 and 2.3.2.) Stormwater management, quantity and quality, presented in the Plan is based on modeling completed for past City management plans using U.S. Weather Bureau's Technical Paper (T.P. 40) precipitation data. The District has adopted the management of stormwater using revised National Oceanic and Atmospheric Administration precipitation frequency estimates referred to as Atlas 14.

- d. Discussion of groundwater conservation should also reflect the coordination with RPBCWD on groundwater conservation and establishment of groundwater thresholds as outlined in section 9.12 of the RPBCWD Plan.
- e. While the city pursues regular updates to the city's stormwater quantity and quality models to reflect ongoing development and newly implemented projects, as well as flood mitigation-prioritization strategies, RPBCWD encourages the city to look beyond Atlas 14 in an effort to develop a more resilient community for the changing climate. This may represent another area for partnership with RPBCWD and other cities in the watersheds for a regional effort.
- f. Projects 879, 885, 901, 805 and 853/859 are listed as unfunded and are not prioritized; no indication of an implementation timeline is given. Please clarify funding and potential timeline for these projects.
- g. Project 853/859 is listed as being funded by RPBCWD. Does the city plan on being a partner on this project and/or contribute financially? In addition, the description should be updated to StL_21 with a budget of \$450,000 and an implementation year of 2021 to align with RPBCWD's plan.
- 3. Section 6.7 describes the official controls that comprise a critical element in the city's implementation plan. (See Minn. R. 8410.0160.0105, subp. 6; 0160, subp. 3E(4).) The list of controls here includes the WRMP and city design standards, neither of which constitutes an official control (i.e., neither may be applied as a requirement to property owners other than the city).
- 4. Section 6.9 includes a bullet that states minor revisions will not require watershed organization approval and can be made by city staff, but will be supplied to watershed organizations for their information. Examples of minor changes include, "[r]evisions to

4 DDDCMD M. (1 1

³ Subsection 3.1.10.2.

⁴ RPBCWD Wetland and Creek Buffers Rule, Appendix D1.

Id., subsection 3.4.1, requiring buffers averaging 60 feet in width on high-value wetlands, 40 feet on medium-value wetlands and 20 feet on low-value wetlands.

Minnetonka Code of Ordinances, section 300.23(5), requiring buffers 50 feet in width on Preserve wetlands, 25 feet on Manage 1 wetlands, 16.5 feet on Manage 2 wetlands, and no buffer on Manage 3 wetlands. Further, the city ordinance requires no buffer around type 1 wetlands.

- the city's design guidelines and standards (Appendix A) to reflect any WMO rules changes or changes to the city's NPDES MS4 permit, as appropriate." Such amendments would not be administrative and cannot be approved without following the process provided in Minnesota Statutes section 103B.235, subdivision 5, and need to conform to the review process defined in subsection 6.2.1 of the RPBCWD Plan.
- 5. Subsection 6.10.2.3 states Minnetonka "does not have permitting authority within the RPBCWD watershed," which is not, strictly speaking, accurate; rather the WRMP should state here that Minnetonka does not presently exercise regulatory authority where RPBCWD rules apply. (Section 4.2.4. of Appendix A contains a similar statement that should be corrected.)
- 6. RPBCWD's regulatory program does not include lake buffers. <u>Please revise subsection</u> 6.10.2.4 accordingly.

Recommendations for RPBCWD staff salary adjustments

The Human Resources Committee undertook a review of staff compensation this spring, and determined our base salaries had not been analyzed since 2015. With unemployment rates at an all-time low, and with the changes RPBCWD has seen since then, we determined it necessary to undertake a compensation survey. The compensation survey completed in July 2018 by Noah and Associates, and included comp info from League of Minnesota Cities, surveys conducted for professional, administrative, and technical non-profit positions in the Twin Cities and North Central regions, as well as survey info from the State of Minnesota, and MAWD. Our positions are ranked into grade levels with a suggested minimum, midpoint, and maximum. The survey looked at the current salary ranges of our staff, and recommended five adjustments to keep us competitive in the marketplace, as retention is critical. Please note: adjustments are NOT based on individuals and their performance, only on job responsibilities in comparison to similar positions in the marketplace. As a result of recommendations from Noah and Assoc. and input from the District Administrator, we are recommending the following effective December 1, 2018:

Grade 9	District Administrator	~2% adjustment (+\$1,989/yr)
Grade 8	Program/Project Mgr III	~4% adjustment (+\$3,200/yr)
Grade 7	Program/Project Mgr II	
	Technical Specialist III	~26% adjustment (+14,375/yr)
Grade 5	Education/Outreach Coor II	~7% adjustment (+\$4,000/yr)
Grade 4	Tech Specialist II	~10% adjustment (+\$4,000/yr)

Total cost of these adjustments to the bottom line is: \$27,564. These increases would bring us more in line with the 2018-19 salary survey data. Smaller adjustments might be necessary next year, depending on data from that time.

In addition, our current Merit Increase Guideline chart uses Zones with a recommended amount of service per zone (see attached chart). Although it does propose increases based on job performance, we find the use of time in service to keep those individuals of average performance employed by the District. Therefore, we would recommend the elimination of the "years of service" from the chart to reward job performance more fully. The Salary Range on the Merit Increase Guideline chart is defined as follows:

- 1. Minimum Salary The Salary normally paid an individual hired for or promoted to a given position.
- 2. Zone 1: The pay zone for individuals new in a position and/or who are acquiring the experience needed to perform effectively in all areas for which accountable.
- 3. Zone 2: The Pay zone for individuals who are fully qualified for the position and have proven ability to perform effectively in all areas for which accountable.
- 4. Zone 3: The pay zone reserved for individuals who perform assigned accountabilities and responsibilities in a consistently "outstanding" manner over a significant period of time.
- 5. Maximum Salary: the highest salary which can be justified under normal circumstances, for a position within a given grade level.

MEMORANDUM

DATE: November 27, 2018

TO: Managers and Administrator

Riley Purgatory Bluff Creek Watershed District (RPBCWD)

FROM: Larry A. Koch, manager RPBCWD

RE: Engagement of Human Resources Consultant

As managers of the RPBCWD it is our responsibility to supervise the operations of the district and ensure that the district's operations comply with the law and best management practices.

It is not possible for us to know all of the details of the operations of the district such as ours and is not possible for us to know every law and best management practices in each case. It is possible, however, for the managers to engage qualified third parties to perform reviews of the district's operations from time to time for the purpose of determining whether the district's operations comply with the law and whether the district's operations comport with best management practices. It is in the interest of the managers, staff and the public that such a review be conducted.

I believe that the district's most valuable "partners" are its employees. I believe it is extremely important that we retain our valued "partners" and treat them fairly and consistently with the best management practices. I believe it is time and it is appropriate for the district to engage a human resources consultant for the purpose of reviewing our practices regarding our valued "partners" with a view toward recommending changes in our practices so that our district utilizes best management practices with respect to its valued partners.

I have attached an email from human resources consultant Larry Morgan, who was recommended to me by a business consultant with over 50 years of experience in owning and operating businesses.

As you can see, Mr. Morgan estimates that a review of the districts HR practices could be performed for approximately \$2,500. As you can also see, he provided information on various HR and management courses that are available and relatively inexpensive.

Based on my review of the anticipated revenue and expenditures for 2018 compared to our budget for general legal services, there should be more than \$10,000 of the budget for general legal services for 2018 that will be unspent.

Therefor, I moved the adoption of the following resolutions:

1. That the Riley Purgatory Bluff Creek Watershed District's (the "District") engage a human resources consultant (HRC) to (a) review the District's human resources practices, (b) prepare and present a report of results of its review to the managers which report shall at a minimum set forth, (i) all instances of failures to follow applicable laws, rules, etc., (ii)

recommendations as to how to remedy any such violations and to avoid a repeat of such violations, (iii) all instances where the HRC believes that the District's human resources operations are not consistent with best management practices, (iv) recommended changes to the District's human resources practices such that the District's human resources practices will conform with best management practices, and (v) such other observations and recommendations as they seem necessary or appropriate such that the managers and the District can comply with all applicable laws and best management practices, including but not limited to, recommendations regarding training, evaluations, and reviews.

- 2. That the district's administrator solicit proposals from not less than three notable and recognized HRCs for a presentation to the managers for their selection of an HRC.
- 3. That such review and report be completed within 60 days of the engagement of the HRC and presented to the managers within 30 days of its completion for consideration at the meeting of the managers next following its presentation to the managers.
- 4. That the fee for such engagement not exceed \$2,500.
- 5. That the 2019 budget, be amended to include a separate line item in the amount of \$5000 for expenses to be incurred in connection with such engagement and any training recommended by the HRC.

From: <u>Larry</u>

To: Larry A. Koch, JD, LLM

Subject: HR Needs

Date: Tuesday, August 21, 2018 1:56:41 PM

Attachments: <u>HRAssessment.docx</u>

larry morgan bio 2018.doc

Hi Larry, a pleasure speaking with you this afternoon.

Here is some material on my background and the HR assessment project.

Here is also a link to the U of M HR programs. Persons can enroll in courses individually. I teach the Intro to HR Practices and the Compensation Courses in addition to the SHRM Professional Certification program. https://ccaps.umn.edu/human-resource-generalist-certificate

Larry Morgan, MAIR, SPHR, SHRM-SCP, GPHR Orion HR Group, LLC www.orionhr.com larry.morgan@orionhr.com 952-210-0742



Orion HR Group HR Assessment

Many organizations struggle with complex and rapidly changing employment compliance regulations and diverse Human Resource needs. In short, organizations ask themselves "Are we doing things right" AND "Are we doing the right things"?

An outside review of your HR practices will result in recommendations for a more efficient HR function which aligns with strategic goals and reviews compliance with federal and state regulations. The net impact is improved operational effectiveness and compliance resulting in hard and soft cost savings, avoidance of costly legal settlements, fines and negative publicity.

The HR Assessment is a diagnostic tool which will provide management with critical insight into your organizations human resource issues and operations. The assessment process includes a questionnaire for management, interviews with senior executives, management and staff, as well as a review of existing data, the organizations employee handbook, facilities tour and practice review.

Benefits. The assessment assists the organization by insuring that it's human resource practices further organization goals and strategies while remaining compliant with state and federal requirements. More critically, the assessment will help you compare your programs against benchmark standards in the industry.

Examples of areas covered in the assessment include:

- A review of how your HR programs align with key business goals and strategies,
- A review of compensation and benefit programs against the competitive marketplace
- A review of training and development programs for employees and management staff
- A review of employee data collection including employee files, employment application, required filings, required postings
- Review of employee handbook and supervisor manuals with suggested edits
- Review of performance appraisal and disciplinary procedures
- Compliance with Department of Labor regulations, state wage/hour programs, benefit program compliance
- Compliance with FLSA, ADAAA, FMLA, HIPAA, OSHA, EEOC, ERISA and COBRA regulations
- Review of current recruitment, selection process, employee retention programs
- Review of employee payroll and tax withholding programs
- Review of turnover information
- Review of severance programs
- Review of current HR processes

What you receive:

A document of approximately 20 pages in length, which details findings, observations and recommendations and an in-person discussion to review the findings and clarify any of the recommendations. The assessment also provides guidance regarding prioritization of the recommendations. Many of the recommendations will be easy to correct and may be implemented by existing staff. An example might include the placement of a required employment law poster in the company lunchroom, performing required discrimination testing of Section 125 pre-tax benefit programs, suggestions for effective employee engagement and retention.

Other recommendations may be addressed as part of a longer-range strategic plan or require a separate project plan. Examples of these longer term recommendations might include revisions to your compensation and benefits package, performance appraisal and evaluation process changes, combining your employee initiatives (service awards, recognition, profit sharing, etc.), standardizing selection/hiring processes, use of social media to recruit and communicate with employees or creating a central salary administration process.

Staffing:

The assessment will be conducted by Larry Morgan, MAIR, SHRM-SCP, SPHR and GPHR who has over 35 years of human resource experience working with a wide range of industries.

Cost:

The cost of the assessment is \$2500, payable at the completion of the assessment.

The HR Assessment will help you maximize your investment in human capital.



Larry Morgan, Orion HR Group, LLC Biography

Larry Morgan has a BA from Augsburg College in Communications and Political Science with a minor in Psychology and an M.A. in Industrial Relations from the University of Minnesota. He holds the Senior Professional and Global Professional in Human Resources (SPHR and GPHR) and the SHRM – SCP (Senior Certified Professional) designations and has over 35 years of HR experience with a broad range of industries including consulting, professional services, retail, engineering, high tech, medical device, health care, manufacturing, transportation, insurance, financial services, public sector and not for profit organizations.

Larry is the owner of Orion HR Group, LLC, an independent consulting organization specializing in the alignment of compensation and benefit programs with business strategies. This work includes advising organizations on leadership development, staff assessment, organization structure, performance management and staff accountabilities.

Larry has worked for a variety of organizations in lead Compensation roles including Best Buy, Lawson Software, HB Fuller, JD Edwards, Grant Thornton public accounting where he served as national practice leader for Compensation Consulting, CUNA Mutual Group Insurance and National Car Rental where he served as HR generalist for employees in the eastern half of the United States.

Larry teaches a variety of courses for the University of Minnesota including the SHRM PHR/CP, SPHR/SCP and GPHR exam preparation, Introduction to HR Practices, Intro to Compensation, total rewards strategy, employee benefits, job descriptions / analysis and HR Technology. He is also a community faculty member with Metropolitan State University and St. Mary's University where he teaches HR Management, International Human Resources and employee compensation and benefits curriculum. He also teaches for the International Foundation of Employee Benefits organization in compensation and executive compensation courses. Larry also teaches for the Minnesota Society of CPA's and the Twin Cities SHRM Association on a variety of HR issues.

He has served on the Board of the Twin Cities Compensation Network (TCCN), the Twin Cities Human Resources Association and the Board of the Human Resources Executive Forum. He currently serves on the Board of the Center for Human Resources and Labor Studies.

Larry regularly presents at local, regional and national HR conferences including World at Work, TCCN, HRP of Minnesota, State/National SHRM and other conferences.

He has been quoted in *HR Magazine, World at Work, Upsize Magazine, WCCO TV, Minneapolis Star and Tribune, St. Paul Pioneer Press, Employee Benefits Planner Magazine, Minnesota Society of CPA's Magazine, Twin Cities Public Television and Business Week magazine.* Larry was presented with the Lifetime Recognition Award by the Twin Cities Compensation Network in 2017 for his work in compensation and human resources.

MEMORANDUM

DATE: November 27, 2018

TO: Managers and Administrator

Riley Purgatory Bluff Creek Watershed District (RPBCWD)

FROM: Larry A. Koch, manager RPBCWD

RE: legal review of operations of our RPBCWD

As managers of the RPBCWD it is our responsibility to supervise the operations of the district and ensure that the district's operations comply with the law and best management practices.

It is not possible for us to know all of the details of the operations of the district such as ours. It is possible, however, for the managers to engage qualified third parties to perform reviews of the district's operations from time to time for the purpose of determining whether the district's operations comply with the law and whether the district's operations comport with best management practices. It is in the interest of the managers, staff, and the public that such a review be conducted.

I have discussed a legal review with Louis Smith. He estimates that his firm could perform a legal review of the district's operations for approximately \$2,500. Based on my review of the anticipated revenue and expenditures for 2018 compared to our budget for general legal services, there should be more than \$10,000 of the budget for general legal services for 2018 that will be unspent.

Therefore, at our next meeting of the managers, I currently intend to moved the adoption of the following resolutions:

- 1. That the firm of Smith Partners be engaged to conduct a thorough legal review of the Riley Purgatory Bluff Creek Watershed District's (the "District") operations and documentation.
- 2. That such review be completed during the first quarter of 2019.
- 3. That the fee for such engagement not exceed \$2,500.
- 4. That such engagement require Smith Partners to prepare and present a written report of results of its review to the managers which report shall at a minimum set forth, (a) all instances of failures to follow applicable laws, rules, etc., (b) recommendations as to how to remedy any such violations and to avoid a repeat of such violations, (c) all instances where Smith Partners believes that the District's operations are not consistent with best management practices, (d) recommended changes to the District's practices such that the District's practices will comfort with best management practices, and (e) such other observations and recommendations as they

Managers and Administrator November 28, 2018 Page 2

seem necessary or appropriate such that the managers and the District can comply with all applicable laws and best management practices.

- 5. That such review and report be completed and presented to the managers and District administrator not later April 1, 2019.
- 6. That such report be put on the agenda for the March 2019 meeting of the managers.
- 7. That the 2019 budget be amended to include a separate line item in the amount of \$5000 for expenses to be incurred in connection with such review.

RILEY PURGATORY BLUFF CREEK WATERSHED DISTRICT

SURVEY SOURCE LISTING July 2018

Survey Code	Survey -
1	2018 League of Minnesota Cities Salary Survey which includes data from Twin Cities counties, municipalities and city governments. Data effective July 2018. Data updated 1.5% to January 2019.
	Breakout(s) provided:
	Population Size: Metro-Wide Cities Combined Suburbs <100,000 Suburbs <50,000 Suburbs <25,000
20 MHz.	
2	2017 Professional Technical and Operations Report conducted by Willis Towers Watson. Report includes data from over 600 for-profit and non-profit organizations nationwide. Data effective February 2017. Data updated 5.7% to January 2019.
	Breakout(s) provided:
	Industry: All Non-Profit Organizations All For-Profit Organizations
	Location: Twin Cities; North Central Region; National
3	2016 Management Compensation Report for Not-For-Profit Organizations conducted by PRM. Report includes data from over 300 non-profit organizations nationwide. Data effective July 2016. Data updated 7.5% to January 2019.
	Breakout(s) provided:
	Budget Size: \$4.0 - \$7.9 million
	Location: National, Midwest
	Industry: Non-Profit Organizations

4

2017 Professional Administrative and Sales Report conducted by Willis Towers Watson. Report includes data from over 600 for-profit and non-profit organizations nationwide. Data effective February 2017. Data updated 5.7% to January 2019.

Breakout(s) provided:

Industry:

All Non-Profit Organizations

All For-Profit Organizations

Location:

Twin Cities; North Central Region; National

5

2017 Technical Support and Production Report conducted by Willis Towers Watson. Data effective February 2017. Data updated 5.7% to January 2019.

Breakout(s) provided:

Industry:

All Non-Profit Organizations

All For-Profit Organizations

Location:

Twin Cities; North Central Region; National

6

2017 Confidential Salary Survey of Nonexempt positions. Survey includes data from over 100 larger companies in the Twin Cities. Data effective May 2017. Data updated 5.0% to January 2019.

Breakout(s) provided:

Industry:

All For-Profit Companies Combined

Location:

Twin Cities

7

2017 Confidential Salary Survey of Exempt positions. Survey includes data from over 100 larger companies in the Twin Cities. Data effective May 2017. Data updated 5.0% to January 2019.

Breakout(s) provided:

Industry:

All For-Profit Companies Combined

Location:

Twin Cities

8

2018 Salary Plans for the State of Minnesota. Numbers reported under the survey mean and median represent the maximum of the salary range for a position. Salary figures are effective through July 2019 and are not updated to January 2019.

9

2017 Office and Business Support Report conducted by Willis Towers Watson. Report includes data from over 600 for-profit and non-profit organizations nationwide. Data effective February 2017. Data updated 5.7% to January 2019.

Breakout(s) provided:

Industry:

All Non-Profit Organizations

All For-Profit Organizations

Location:

Twin Cities; North Central Region; National

10

2017 Supervisory and Middle Management Report conducted by Willis Towers Watson. Report includes data from over 600 for-profit and non-profit organizations nationwide. Data effective February 2017. Data updated 5.7% to January 2019.

Breakout(s) provided:

Industry:

All Non-Profit Organizations

All For-Profit Organizations

Location:

Twin Cities; North Central Region; National

11

2015 Minnesota Association of Watershed Districts Salary Survey of watershed positions conducted by Noah & Associates, Inc. Report includes data from 32 watershed districts across the state of Minnesota. Data effective March 2015. Data updated 11.5% to January 2019.

Breakout(s) provided:

Budget:

Budget > \$5.0 million

Location:

Twin Cities; Minnesota

RILEY PRGATORY BLUFF CREEK WATERSHED DISTRICT

2018/2019 Salary Structure

Grade <u>Level</u>	Zone 1	Zone 2 (Midpoint)	Zone 3	% Spread Minimum To Maximum
9	\$92,000-\$103,500	\$103,501-\$126,500 (\$115,000)	\$126,501-\$138,000	50%
8	66,400-74,700	74,701-91,300 (83,000)	91,301-99,600	50
7	57,600-64,800	64,801-79,200 (72,000)	79,201-86,400	50
6	52,000-58,500	58,501-71,500 (65,000)	71,501-78,000	50
5	47,200-53,100	53,101-64,900 (59,000)	64,901-70,800	50
4	36,000-40,500	40,501-49,500 (45,000)	49,501-54,000	50

RILEY PURGATORY BLUFF CREEK WATERSHED DISTRICT Salary Action Guideline Chart Effective July 2018

ZONE 3	4-5%	3-4%	1-2%	%0	%0
ZONE 2	5-6%	3-5%	2-3.5%	%0	%0
ZONE 1	5-7%	4-6%	3-4%	0-2%	%0
Performance Category	$rac{ m V}{ m Outstanding}$	IV Exceeds Requirements	III Meets Requirements	II Needs Improvement	I Unacceptable

Represents approximately 4.0% overall salary action budget.

SALARY STRUCTURES AND PRINCIPLES OF APPLICATION

A. Salary Structures

- 1. To facilitate effective administration, a salary structure covering all positions has been established.
- 2. The salary structure consists of base salary ranges, which progress in an orderly arrangement from lowest to highest.

Sufficient grade levels have been established to recognize important relative differences in position responsibilities and requirements.

B. Salary Ranges

All salary ranges are divided into three Zones: Zone One is 25%, Zone Two is 50% and Zone Three equal to 25% of the range dollars.

- C. Each part of any Salary Range is defined as follows:
 - 1. <u>Minimum Salary</u> The salary normally paid an individual hired for or promoted to a given position.
 - 2. Zone 1 The pay zone for individuals new in a position and/or who are acquiring the experience needed to perform effectively in all areas for which accountable.
 - 3. Zone 2 The pay zone for individuals who are <u>fully qualified</u> for the position and have <u>proven ability to perform effectively in all areas</u> for which accountable.
 - 4. <u>Zone 3</u> The pay zone reserved for individuals who perform assigned accountabilities and responsibilities in a <u>consistently</u> "outstanding" manner over a significant period of time.
 - 5. <u>Maximum Salary</u> The highest salary which can be justified under normal circumstances, for a position within a given grade level.
- D. The salary structure will be reviewed periodically and adjustments made, when justified, to ensure competitiveness on an ongoing basis.

Riley Purgatory Bluff Creek Watershed District

Summary Compensation Analysis July 2018

4	Сī	o	7	œ	ဖ	Grade
Educ/Outreach Coord I Technical Specialist I	Technical Specialist II Educ/Outreach Coord II	Program/Project Mgr I Educ/Outreach Coord III	Program/Project Mgr II Technical Specialist III	Program/Project Mgr III	Administrator	Classification
45,463 44,452 44,958	58,256 59,364 58,810	65,570 65,090 65,330	73,881 70,912 72,397	83,164	\$114,830	Survey Mean Avg.
44,928 44,227 44,578	58,580 58,844 58,712	64,541 65,134 64,838	73,161 71,691 72,426	83,520	\$114,975	Survey Median Avg.
37,500 38,850	51,975	1	- 55,125	79,800	\$97,500	2018 Salary
	•	1	ı	ţ.	i	2017 Midpoint
36,000	47,200	52,000	57,600	66,400	\$92,000	Minimum
45,000	59,000	65,000	72,000	83,000	\$115,000	Proposed 2018-2019 Midpoint
54,000	70,800	78,000	86,400	99,600	\$138,000	Maximum
0.83 0.86	0.00 0.88	0.00 0.00	0.00 0.77	0.96	0.85	Compa- Ratio

	Ą	Ą	Ą	Ą	Ą	Ą	Ą	Ą	Ą	Ą	Ą	Ą	9 A	Grade Title	Prop. CI	
	Administrator	Administrator	Administrator	Administrator	Administrator	Administrator	Administrator	Administrator	Administrator	Administrator	Administrator	Administrator	Administrator	tle	Prop. Classification	
	11002	11-001	8003	8002	8001	1-010	1-009	1008	1-007	1006	1-003	1-002	1-001	Code	Survey	
	District Administrator	District Administrator	NR Section Mgr	NR Regional Mgr-Waters	NR Program Mgr	Community Devel. Dir.	Community Devel. Dir.	Community Devel. Dir.	Dir. of Planning	Dir. of Planning	City Mgr/Admin/Cty Admin.	City Mgr/Admin/Cty Admin.	City Mgr/Admin/Cty Admin.	Survey Job Title		
379	თ	10	n/a	n/a	n/a	14	35	47	ര	<u>-1</u>	70	85	95	Rates	No.	
	Budget>\$5.0 mil	Metro WDs	State Gov't	State Gov't	State Gov't	Cities<25,000	Cities<50,000	Cities <100,000	Cities<50,000	Cities <100,000	Cities<25,000	Cities <50,000	Cities <100,000	Scope and Measure		
	MN WDs	Twin Cities	Minnesota	Minnesota	Minnesota	Twin Cities	Twin Cities	Twin Cities	Twin Cities	Twin Cities	Twin Cities	Twin Cities	Twin Cities	Comments		
114,830	112,179	116,449	111,249	103,607	115,258	106,619	116,790	123,149	103,092	110,189	118,335	124,423	131,451	1/19	Sur Mean	
114,975	112,179	113,043	111,249	103,607	115,258	101,160	116,592	124,091	103,092	110,189	119,112	128,688	136,414	1/19	Sur Mean Sur Median Current	
,	-												97,500	Base	Current	10.7

District Administrator

	Program/Project Mgr III	8 Program/Project Mgr III	Grade Title	Prop. Classification										
	oject Mgr III		5											
	11-002	11-001	8005	8004	8003	8-002	8-001	7412	1005	1004	1003	Code	Survey	
	Program Mgr-Exp	Program Mgr-Exp	Environm Res Scientist	Project Team Leader	NR Program Consultant	Project Consultant-Sr	NR Prog Coord	Project Mgr	GIS Coordinator	Natural Resource Mgr	Planner-Experienced	Code Survey Job Title		
126	9	7	n/a	n/a	n/a	n/a	n/a	25	18	ω	64	Rates	No.	
	Metro WDs	Budget >\$5.0 mil	State Gov't	All For-Profits Comb	Metrowide Cities	Metrowide Cities	Metrowide Cities	Rates Scope and Measure						
	Twin Cities	MN WD's	Minnesota	Minnesota	Minnesota	Minnesota	Minnesota	Twin Cities	Twin Cities	Twin Cities	Twin Cities	Comments		
83,164	76,340	77,093	86,112	83,100	89,251	81,083	81,082	83,187	86,275	85,159	86,124	1/19	Sur Mean	
83,520	76,340	77,093	86,112	83,100	89,251	81,083	81,082	84,825	86,275	85,159	88,400	1/19	Sur Mean Sur Median	
	-										79,800	Base	Current	2018

Includes:

Permitting & NR Proj Mgr

N

	Program/Project Mgr II	Program/Project Mgr II	Program/Project Mgr II	Program/Project Mgr II	Program/Project Mgr II	Program/Project Mgr II	Program/Project Mgr II	Program/Project Mgr II	Program/Project Mgr II	7 Program/Project Mgr II	Grade Title	Prop. Classification	
	11002	11-001	8004	8-003	8002	8001	3108	1-005	1-002	1-003	Code	Survey	
	Program Mgr-Exp	Program Mgr-Exp	Environm SpecIst-L4	Environmental Anlyst-L3	Project Consultant	NR Prog Coord	Program Mgr	Environ/NR SpecIst	Planner-Genl	Planner-Experienced	Code Survey Job Title		
207	9	7	n/a	n/a	n/a	n/a	20	48	59	64	Rates	N _o .	
i	Metro WDs	Budget >\$5.0 mil	State Gov't	State Gov't	State Gov't	State Gov't	All Non-Profits Comb	Metrowide Cities	Metrowide Cities	Metrowide Cities	Rates Scope and Measure		
	Twin Cities	MN WD's	Minnesota	Minnesota	Minnesota	Minnesota	Midwest	Twin Cities	Twin Cities	Twin Cities	Comments		
73,881	76,340	77,093	79,917	69,367	71,874	81,082	68,370	67,298	61,342	86,124	1/19	Sur Mean	
73,161	76,340	3 77,093	7 79,917	7 69,367	4 71,874	2 81,082		3 62,178	2 63,014	\$ 88,400	1/19	Sur Mean Sur Median Curren	
	•												

No Assigned Staff

ω

,	Technical Specist III	Technical SpecIst III	Technical SpecIst III	Technical SpecIst III	Technical SpecIst III	Technical SpecIst III	Technical SpecIst III	Technical Specist III	Technical SpecIst III	Technical SpecIst III	Technical SpecIst III	Technical Specist III	7 Technical Specist III	Prop. Classification Grade Title
	11-002	11-001	8004	8003	8002	8001	6-192	5-562	2782	2777	1003	1002	1001	Survey Code
	Technical Specialist-Adv	Technical Specialist-Adv	NR SpecIst Sr-Fisheries	Environm SpecIst-L4	Environm Analyst-L3	NR Specist-Sr	Technician-Sr.	Inspector-L4	Environmental Engr-L2	Environmental Engr-L2	Stormwater SpecIst	GIS Tech-Experienced	Engineering Tech-Experienced	Survey Job Title
912	ი	8	n/a	n/a	n/a	n/a	520	72	49	59	10	30	158	No.
	Budget >\$5.0 mil	Metro WDs	State Gov't	State Gov't	State Gov't	State Gov't	All For-Profits Comb	All For-Profit Cos Comb	All Non-Profit Orgs Comb	All For-Profit Orgs Comb	Metrowide Cities	Metrowide Cities	Metrowide Cities	Scope and Measure
	MN WDs	Twin Cities	Minnesota	Minnesota	Minnesota	Minnesota	Twin Cities	NoCent Reg	National	National	Twin Cities	Twin Cities	Twin Cities	Comments
70,912	65,928	66,608	71,874	79,917	69,367	70,346	62,010	66,908	79,381	72,933	72,979	71,381	72,229	Sur Mean 1/19
71,691	65,928	66,608	71,874	79,917	69,367			63,526	86,991	70,608	72,979	75,402	76,311	2018 Sur Mean Sur Median Current 1/19 1/19 Base
	1												55,125	2018 Current Base

Includes: Water Res Coord

	64,541	65,570		187			
	60,046	60,046	Twin Cities	4 Metro WDs	Educ/Outreach Specis-Exp	11-003	Program/Project Mgr I
	69,089	69,089	Minnesota WD's	11 Budget>\$5.0mil	Program Mgr-Genl	11-002	Program/Project Mgr I
	69,089	69,089	Twin Cities	11 Metro WDs	Program Mgr-Genl	11-001	Program/Project Mgr I
	65,417	65,417	Minnesota	n/a State Gov't	Project Specialist	8-001	Program/Project Mgr I
	62,350	68,370	Midwest	20 All Non-Profits Comb	Program Mgr	3-108	Program/Project Mgr I
	62,178	67,298	Twin Cities	48 Metrowide Cities	Environ/NR SpecIst	1-005	Program/Project Mgr I
	66,253	66,149	Twin Cities	14 Cities<50,000	Planner-Genl	1-004	Program/Project Mgr I
	63,432	63,327	Twin Cities	20 Cities<100,000	Planner-Genl	1-003	Program/Project Mgr I
ı	63,014	61,342	Twin Cities	59 Metrowide Cities	Planner-Genl	1002	6 Program/Project Mgr I
Base	1/19	1/19	Comments	Rates Scope and Measure	Code Survey Job Title R	Code	Grade Title
Current	Sur Mean Sur Median	Sur Mean		No.		Survey	Prop. Classification
2018							

includes:

No Assigned Staff

Ŋ

														თ	Grade	Prop.
	Educ/Outreach Coord III	Educ/Outreach Coord III	Educ/Outreach Coord III	Educ/Outreach Coord III	Educ/Outreach Coord III	Educ/Outreach Coord III	Educ/Outreach Coord III	Educ/Outreach Coord III	Educ/Outreach Coord III	Educ/Outreach Coord III	Educ/Outreach Coord III	Educ/Outreach Coord III	Educ/Outreach Coord III	Educ/Outreach Coord III	Title	Prop. Classification
	11001	8005	8004	8003	8002	8001	7260	7120	4-372	4-123	4099	1003	1002	1001	Code	Survey
	Educ/Outreach Specist-Exp	Information Officer-L3	Interpretive Naturlst-L3	Educ Prog SpecIst	Information Officer-L2	Training & Devt Specls-L2	Meeting Planner	Training SpecIst-Intrmed	Training Genlst-L2	Commun. SpecIst-L2	Commun. SpecIst-L2	Commun SpecIst/Info Offcr	Events Coord	Volunteer Coord	Survey Job Title	
1027	4	n/a	n/a	n/a	n/a	n/a	17	දි	80	539	325	17	თ	12	Rates	N _o
	Metro Watershed Districts	State of Minnesota	State of Minnesota	State of Minnesota	State of Minnesota	State of Minnesota	All For Profits Comb	All For Profits Comb	All For Profits Comb	All Non-Profits Comb	All For Profits Comb	Metrowide Cities	Metrowide Cities	Metrowide Cities	Scope and Measure	
	Twin Cities	Minnesota	Minnesota	Minnesota	Minnesota	Minnesota	Twin Cities	Twin Cities	Twin Cities	NoCent Reg	NoCent Reg	Twin Cities	Twin Cities	Twin Cities	Comments	
65,090	60,046	69,337	69,337	79,918	63,277	63,277	65,094	66,120	62,786	59,192	57,607	71,542	72,463	68,219	1/19	Sur Mean
65,134	60,046	69,337	69,337	79,918	63,277	63,277	66,006	64,638	63,314	58,875	58,452	71,542	72,463	68,219	1/19	Sur Mean Sur Median Curren
	,													ı	Base	Current

თ

Includes: No Assigned Staff

											(Ji	Grade Title	Prop.	
	Technical SpecIst II	Technical SpecIst II	Technical SpecIst II	Technical SpecIst II	Technical SpecIst II	Technical SpecIst II	Technical SpecIst II	Technical SpecIst II	Technical SpecIst II	Technical SpecIst II	Technical SpecIst II	Title	Prop. Classification	
	11-002	11-001	8003	8-002	8-001	5-562	5510	5-500	1-003	1-002	1001	Code	Survey	
	Technical Specialist-Exp	Technical Specialist-Exp	NR Tech-Trails & Waterways	NR Tech-Fisheries	NR Specialist	Inspector-L3	Technician Skilled-L2	Technician Skilled-L2	Env/Nat Res SpecIst	GIS Tech-L1	Engrg Tech-Genl	Survey Job Title		
2295	7	12	n/a	n/a	n/a	144	1772	215	64	.10	71	Rates	No.	
	_Budget >\$5.0 mil	Metrowide WD's	State Gov't	State Gov't	State Gov't	All For-Profit Cos Comb	All Non-Profits Comb	All For-Profit Cos Comb	Metrowide Cities	Metrowide Cities	Metrowide Cities	Rates Scope and Measure		
	MN WDs	Twin Cities	Minnesota	Minnesota	Minnesota	NoCent Reg	NoCent Reg	Twin Cities	Twin Cities	Twin Cities	Twin Cities	Comments		
58,256	60,501	58,379	58,649	57,002	61,072	53,061	52,956	51,582	67,478	63,032	57,101	1/19	Sur Mean	
58,580	60,501	58,379	58,649	57,002	61,072	56,127	53,590	50,630	67,478	63,032	57,916	1/19	Sur Mean Sur Median	
	-										ı	Base	Current	2018

Includes: No Staff Assigned

							ហ	Grade	Prop.	
	Educ/Outreach Coord II	Educ/Outreach Coord II	Educ/Outreach Coord II	Educ/Outreach Coord II	Educ/Outreach Coord II	Educ/Outreach Coord II	Educ/Outreach Coord II	Grade Title	Classification	
	11-001	8003	8001	7256	4108	4746	4-177	Code	Survey	
	Educ/Outreach SpecIst-Exp	Interpretive Naturlst-L2	Training & Devt Specls-L2	Commun. SpecIst-Intrmed	Commun. SpecIst-L2	Training Genlst-L2	Publ Relns Rep-L2	Code Survey Job Title		
170	4	n/a	n/a	15	55	81	15	Rates	No.	
	Metro Watershed Districts	State of Minnesota	State of Minnesota	All For Profits Comb	All For Profits Comb	All Non-Profits Comb	All For Profits Comb	Rates Scope and Measure		
	Twin Cities	Minnesota	Minnesota	Twin Cities	Twin Cities	NoCent Reg	NoCent Reg	Comments		
59,364	60,046	62,369	63,277	57,456	55,704	58,769	57,924	1/19	Sur Mean	
58,844	60,046	62,369	63,277	52,554	56,021	59,192	58,452	1/19	Sur Mean Sur Median	
							51,97	Base	Current	2018

Commun Outreach Coord

	ш	ш	ш	ш	m	ш	ш	m	m	4 m	Grade Title	Prop. C	
	Educ/Outreach Coord I	Educ/Outreach Coord I	Educ/Outreach Coord I	Educ/Outreach Coord I	Educ/Outreach Coord I	Educ/Outreach Coord I	Educ/Outreach Coord I	Educ/Outreach Coord I	Educ/Outreach Coord I	Educ/Outreach Coord I	itle	Prop. Classification	
	8004	8003	8002	8-001	4-108	4-365	4-123	4099	3-110	1001	Code	Survey	
	Interpretive Naturalist-L1	Office & Admin SpecIst	Information Officer-L1	Training & Devt SpecIst-L1	Commun. SpecIst-L1	Training Generalist-L1	Commun. SpecIst-L1	Commun. SpecIst-L1	Program Asst	Office Support Tech-L1	Code Survey Job Title		
803	n/a	n/a	n/a	n/a	26	109	234	120	47	267	Rates	No.	
	State of Minnesota	State of Minnesota	State of Minnesota	State of Minnesota	All For Profits Comb	All For Profits Comb	All Non-Profits Comb	All For Profits Comb	Budget \$3.0-\$6.9 mil	Metrowide Cities	Rates Scope and Measure		
	Minnesota	Minnesota	Minnesota	Minnesota	Twin Cities	NoCent Reg	NoCent Reg	National	National	Twin Cities	Comments		
45,463	40,130	46,467	40,715	40,715	52,533	47,671	48,833	48,516	42,759	46,289	1/19	Sur Mean	
44,928	40,130	46,467	40,715	40,715	50,419	46,191	47,459	50,313	40,581	46,289	1/19	Sur Mean Sur Median Current	
										37,500	Base	Current	2018

includes:

Office & Outreach Asst

9

10

RILEY PURGATORY BLUFF CREEK WATERSHED DISTRICT
Salary Survey Information
July 2018
(Data Updated to 1/19)

	Technical SpecIst I	Technical Specist I	Technical SpecIst I	Technical Specist I	Technical SpecIst I	Technical Specist I	Technical Specist I	Technical SpecIst I	4 Technical Specist I	Grade Title	Prop. Classification	
	11002	11001	8003	8002	8001	6-191	5510	5500	5-562	Code	Survey	
	Technical Specialist-Genl	Technical Specialist-Genl	Environm SpecIst-L1	NR Tech-Trails & Waterways	NR Specialist-L1	Technician-Intrmed	Technician Skilled-L1	Technician Skilled-L1	Inspector-L2	Code Survey Job Title		
1712	11	12	n/a	n/a	n/a	945	327	53	364	Rates	No.	
	11 Budget>\$5.0 mil	Metro WDs	State Gov't	State Gov't	State Gov't	All For-Profits Comb	All Non-Profits Comb	All For-Profits Comb	All For-Profits Comb	Rates Scope and Measure		
	MN WD's	Twin Cities	Minnesota	Minnesota	Minnesota	Twin Cities	NoCent Reg	Twin Cities	NoCent Reg	Comments		
44,452	44,686	44,055	40,733	46,759	43,573	46,449	43,443	44,605	45,768	1/19	Sur Mean	
44,227	44,686	44,055	40,733	46,759	43,573	46,215	44,500	42,069	45,451	1/19	Sur Mean Sur Median	
1	•								38,850	Base	Current	2018

Includes:

Water Resource Tech

Riley-Purgatory-Bluff Creek Watershed District

Merit Increase Guideline Chart

Performance Category	ZONE 1 (0-5 years of service) 12-Month Reviews	ZONE 2 (6-10 years of service) 12-Month Reviews	ZONE 3 (> 10 years of service) 12-Month Reviews	OVER MAX. 12-Month Reviews (Not added to base)
I Outstanding	5%	4%	3%	3%
II Exceeds Requirements	4%	3%	2%	2%
III Satisfactory	3%	2%	1%	1%
IV Needs Improvement	0-2%	0-1%	0%	0%
V Unacceptable	0%	0%	0%	0%

Adopted by RPBCWD Board on April 17, 2015